NOTES: [1] ADDITIONAL CASE INFORMATION CAN BE FOUND AT HTTPS://SITES.GOOGLE.COM/SITE/ROCKWALLPLANNING/DEVELOPMENT/DEVELOPMENT-CASES, AND [2] TO PROVIDE INPUT ON A ZONING OR SPECIFIC USE PERMIT CASE PLEASE CLICK HERE OR CLICK ON THE LINK ABOVE AND USE THE ZONING AND SPECIFIC USE PERMIT INPUT FORM ON THE CITY'S WEBSITE.

# (I) CALL TO ORDER

# (II) APPOINTMENTS

(1) Appointment with the Architectural Review Board (ARB) Chairman to receive the Architectural Review Board's recommendations and comments for items on the agenda requiring architectural review.

# (III) OPEN FORUM

This is a time for anyone to address the Planning and Zoning Commission on any topic that is not already listed on the agenda for a public hearing. Per the policies of the City of Rockwall, public comments are limited to three (3) minutes out of respect for the time of other citizens. On topics raised during the OPEN FORUM, please know that the Planning and Zoning Commission is not permitted to respond to your comments during the meeting per the Texas Open Meetings Act.

# (IV) CONSENT AGENDA

These agenda items are administrative in nature or include cases that meet all of the technical requirements stipulated by the Unified Development Code (UDC) and Chapter 38, Subdivisions, of the Municipal Code of Ordinances, and do <u>not</u> involve discretionary approvals.

(2) Approval of Minutes for the <u>April 29, 2025</u> Planning and Zoning Commission meeting.

### (3) P2025-012 (BETHANY ROSS)

Discuss and consider a request by Chase Finch of Corwin Engineering, Inc. on behalf of John Arnold of Quail Hollow SF, LTD for the approval of a *Final Plat* for Phase 2 of the Quail Hollow Subdivision consisting of 111 lots on 42.742-acres being identified as Lot 20, Block G of Quail Hollow, Phase 1 Addition, City of Rockwall, Rockwall County, Texas, zoned Planned Development District 97 (PD-97) for Single-Family 10 (SF-10) District land uses, generally located at the northwest corner of the intersection of E. Quail Run Road and Hays Road, and take any action necessary.

# (4) **P2025-014 (HENRY LEE)**

Consider a request by Meredith Joyce of Michael Joyce Properties on behalf of John Vick of Qualico Development, Inc. for the approval of a <u>Final Plat</u> for the Peachtree Meadows Subdivision consisting of 147 single-family residential lots on a 45.95-acre tract of land identified as Tract 5 of the J. R. Johnson Survey, Abstract No. 128, City of Rockwall, Rockwall County, Texas, zoned Planned Development District 101 (PD-101) [Ordinance No. 23-11] for Single-Family 10 (SF-10) District land uses, generally located on the southside of Mims Road west of the intersection of Mims Road and National Drive, and take any action necessary.

# (5) SP2025-015 (BETHANY ROSS)

Discuss and consider a request by Chase Finch of Corwin Engineering, Inc. on behalf of John Arnold of Quail Hollow SF, LTD for the approval of a <u>Site Plan</u> for Phase 2 of the Quail Hollow Subdivision consisting of 111 lots on 42.742-acres being identified as Lot 20, Block G of Quail Hollow, Phase 1 Addition, City of Rockwall, Rockwall County, Texas, zoned Planned Development District 97 (PD-97) for Single-Family 10 (SF-10) District land uses, generally located at the northwest corner of the intersection of E. Quail Run Road and Hays Road, and take any action necessary.

# (V) PUBLIC HEARING ITEMS

This is a time for anyone to speak concerning their issues with a public hearing case. If you would like to speak regarding an item listed in this section, please submit a <u>Request to Address the Planning and Zoning Commission</u> (i.e. the yellow forms available at the podium or from staff). The Planning and Zoning Commission Chairman will call upon you to come forward at the proper time or will ask if anyone in the audience would like to speak. Please limit all comments to three (3) minutes out of respect for the time of other citizens.

# (6) **Z2025-017 (ANGELICA GUEVARA)**

Hold a public hearing to discuss and consider a request by James Jackson on behalf of Eastridge Church of Christ for the approval of a *Specific Use Permit (SUP)* for a *Church/House of Worship* on a 15.159-acre parcel of land identified as a portion of Lot 1, Block

A, Rockwall Lakeside Church of Christ Addition, City of Rockwall, Rockwall County, Texas, zoned Agricultural (AG) District, situated within the FM-549 Overlay (FM-549 OV) District, addressed as 670 N. Stodghill Road, and take any action necessary.

# (7) **Z2025-018 (BETHANY ROSS)**

Hold a public hearing to discuss and consider a request by Adam Buczek of the Skorburg Company on behalf of Dr. Karl Erwin of the Estate of Karl W. Erwin for the approval of a <u>Zoning Change</u> from an Agricultural (AG) District to a Single-Family 1 (SF-1) District on a 2.581-acre portion of a larger 101.43-acre tract of land identified as Tract 4 of the J. M. Gass Survey, Abstract No. 88, City of Rockwall, Rockwall County, Texas, zoned Agricultural (AG) District, addressed as 379 N. Country Lane, and take any action necessary.

# (8) Z2025-019 (ANGELICA GUEVARA) [REQUEST TO WITHDRAW CASE]

Hold a public hearing to discuss and consider a request by Luis and Elsa Cervantes for the approval of a <u>Specific Use Permit (SUP)</u> for a <u>Detached Garage</u> that does not meet the minimum requirements on a 0.4950-acre parcel of land identified Lots 1208, 1209, 1210 of the Rockwall Lake Estates #2 Addition, City of Rockwall, Rockwall County, Texas, zoned Planned Development District 75 (PD-75) for Single-Family 7 (SF-7) District land uses, addressed as 251 Wayne Drive, and take any action necessary.

# (9) **Z2025-020 (ANGELICA GUEVARA)**

Hold a public hearing to discuss and consider a request by Justin Jeffus for the approval of a <u>Specific Use Permit (SUP)</u> for an *Accessory Structure* that exceeds the maximum size on a 1.06-acre parcel of land identified Lot 2 of the Blase Addition, City of Rockwall, Rockwall County, Texas, zoned Single-Family 10 (SF-10) District, addressed as 1214 East Fork Road, and take any action necessary.

### (10) **Z2025-021 (HENRY LEE)**

Hold a public hearing to discuss and consider a request by Joseph Bickham of the Trinity River Development, LLC on behalf of Aaron Albright of BYJ Holdings for the approval of a <u>Zoning Change</u> from an Agricultural (AG) District to a Commercial (C) District for a 1.650-acre portion of a larger 31.393-acre tract of land identified as Tract 3 of the N. Butler Survey, Abstract No. 20, City of Rockwall, Rockwall County, Texas, zoned Agricultural (AG) District, situated within the SH-205 By-Pass Overlay (SH-205 BY-OV) District, generally located north of the intersection of John King Boulevard and Airport Road, and take any action necessary.

# (11) **Z2025-022 (ANGELICA GUEVARA)**

Hold a public hearing to discuss and consider a request by Jerret R. Smith for the approval of a <u>Specific Use Permit (SUP)</u> for Residential Infill in an Established Subdivision on a 0.1960-acre parcel of land identified as Lot 2, Block A, Highridge Addition, City of Rockwall, Rockwall County, Texas, zoned Single-Family 10 (SF-10) District, and addressed as 704 S. Alamo Road, and take any action necessary.

# (VI) ACTION ITEMS

These items are not advertised public hearings and deal with discretionary approvals for the Planning and Zoning Commission related to variances and special exceptions to the technical requirements of the Unified Development Code (UDC) or Chapter 38, Subdivisions, of the Municipal Code of Ordinances.

#### (12) P2025-013 (HENRY LEE) [TABLED TO THE JUNE 10, 2025 PLANNING AND ZONING COMMISSION MEETING]

Discuss and consider a request by Joshua Ince of Kirkman Engineering, LLC on behalf of Matt Bodzy of Zennial Rockwall, LLC for the approval of a <u>Preliminary Plat</u> for Lots 1-10, Block A, Rockwall Retail Addition being a 11.836-acre tract of land identified as Tract 5-3 of the W. H. Baird Survey, Abstract No. 25, City of Rockwall, Rockwall County, Texas, zoned Planned Development District 45 (PD-45) for General Retail (GR) District land uses, situated within the SH-205 By-Pass Overlay (SH-205 BY OV) and SH-276 Overlay (SH-276 OV) District, generally located southeast corner of the intersection of SH-276 and S. John King Boulevard, and take any action necessary.

## (13) **SP2025-011 (HENRY LEE)**

Discuss and consider a request by Drew Donosky of Claymoore Engineering for the approval of a <u>Site Plan</u> for the expansion of an existing *Mini-Warehouse Facility* on a 5.00-acre tract of land identified as Tract 2-6 of the J. A. Ramsey Survey, Abstract No. 186, City of Rockwall, Rockwall County, Texas, zoned Planned Development District 46 (PD-46) [*Ordinance No. 25-12*] for Commercial (C) District land uses, situated within the SH-276 Overlay (SH-276 OV) District, addressed as 2301 SH-276, and take any action necessary.

# (14) SP2025-014 (BETHANY ROSS) [TABLED TO THE MAY 27, 2025 PLANNING AND ZONING COMMISSION MEETING]

Discuss and consider a request by Jimmy Strohmeyer of Strohmeyer Architects, Inc. on behalf Dan Bobst of HH Retail Center, LP for the approval of a <u>Site Plan</u> for a <u>Retail/Office Building</u> on a 2.893-acre parcel of land identified as Lot 2, Block B, Harbor District Addition, City of Rockwall, Rockwall County, Texas, zoned Planned Development District 32 (PD-32), situated within the IH-30 Overlay (IH-30 OV) District, addressed as 2351 Harbor Heights Drive, and take any action necessary.

## (15) SP2025-016 (BETHANY ROSS)

Discuss and consider a request by Todd Martin, PE of Kimley-Horn on behalf of Tracy Tuttle of Lakepointe Church for the approval of an <u>Amended Site Plan</u> for an existing <u>Church/House of Worship</u> (i.e. <u>Lakepointe Church</u>) being a 34.4904-acre parcel of land identified as Lot 3, Block A, Lake Pointe Baptist Church Addition, City of Rockwall, Rockwall County, Texas, zoned Commercial (C) District, situated within the IH-30 Overlay (IH-30 OV) District, addressed as 701 E. IH-30, and take any action necessary.

# (VII) DISCUSSION ITEMS

- (16) <u>Director's Report</u> of post City Council meeting outcomes for development cases (**RYAN MILLER**).
  - P2025-011: Replat for Lots 4, 5, 6 & 7, Block A, Integrity Addition (APPROVED)
  - MIS2025-008: Alternative Tree Mitigation Settlement Agreement for the Southside Hills Subdivision (APPROVED)
  - Z2025-011: PD Development Plan for Townhomes in PD-32 (2<sup>ND</sup> READING; APPROVED)
  - Z2025-012: Specific Use Permit (SUP) for Residential Infill in an Established Subdivision for 614 E. Boydstun Avenue (1<sup>ST</sup> READING; APPROVED)
  - Z2025-013: Specific Use Permit (SUP) for Residential Infill Adjacent to an Established Subdivision for 588 Cornelius Road (2<sup>ND</sup> READING; APPROVED)
  - Z2025-014: Specific Use Permit (SUP) for a Minor Automotive Repair Garage at 1460 T. L. Townsend Drive, Suite 116 (2<sup>ND</sup> READING; APPROVED)
  - Z2025-015: Specific Use Permit (SUP) for Residential Infill in an Established Subdivision and a Guest Quarters/Secondary Living Unit at 403B S. Clark Street (2<sup>ND</sup> READING; APPROVED)
  - Z2025-016: Specific Use Permit (SUP) for an Accessory Building at 2201 Sanderson Lane (2<sup>ND</sup> READING; APPROVED)

# (VIII) ADJOURNMENT

The City of Rockwall Planning and Zoning Commission reserves the right to adjourn into executive session at any time to discuss any matters listed on the agenda above, as authorized by Texas Local Government Code §55.071 (Consultation with City Attorney) or any other exception allowed under Chapter 551 of the Texas Local Government Code.

This facility is wheelchair accessible and accessible parking spaces are available. Request for accommodations or interpretive services must be made 48 hours prior to this meeting. Please contact the City Secretary's Office at (972) 772-6406 for further information.

I, Melanie Zavala, Planning and Zoning Coordinator for the City of Rockwall, Texas, do hereby certify that this Agenda was posted at City Hall, in a place readily accessible to the general public at all times, on <u>May 9, 2025</u> at 5:00 PM, and remained so posted for at least 72 continuous hours preceding the scheduled time of said meeting.



# PLANNING AND ZONING COMMISSION WORK SESSION MEETING CITY HALL, 385 SOUTH GOLIAD STREET, ROCKWALL, TEXAS APRIL 29, 2025 IN THE CITY COUNCIL CHAMBERS AT 6:00 PM

NOTES: [1] ADDITIONAL CASE INFORMATION CAN BE FOUND AT HTTPS://SITES.GOOGLE.COM/SITE/ROCKWALLPLANNING/DEVELOPMENT/DEVELOPMENT-CASES, AND [2] TO PROVIDE INPUT ON A ZONING OR SPECIFIC USE PERMIT CASE PLEASE CLICK HERE OR CLICK ON THE LINK ABOVE AND USE THE ZONING AND SPECIFIC USE PERMIT INPUT FORM ON THE CITY'S WEBSITE.

#### I.CALL TO ORDER

Chairman Dr. Jean Conway called the meeting to order at 6:00PM. Commissioners present were Vice-Chairman John Womble, Ross Hustings, Kyle Thompson, John Hagaman and Carin Brock. Staff members present were Director of Planning and Zoning Ryan Miller, Planner Bethany Ross, Planning Technician Angelica Guevara, Planning Coordinator Melanie Zavala, City Engineer Amy Williams, Assistant City Engineer Jonathan Browning and Civil Engineer Madelyn price. Staff absent from the meeting were Senior Planner Henry Lee.

#### **II.APPOINTMENTS**

 Appointment with the Architectural Review Board (ARB) Chairman to receive the Architectural Review Board's recommendations and comments for items on the agenda requiring architectural review.

A representative from the Architectural Review Board gave a brief explanation concerning the agenda items that were discussed at the Architectural Review Board meeting.

#### **III.OPEN FORUM**

This is a time for anyone to address the Planning and Zoning Commission on any topic that is not already listed on the agenda for a public hearing. Per the policies of the City of Rockwall, public comments are limited to three (3) minutes out of respect for the time of other citizens. On topics raised during the OPEN FORUM, please know that the Planning and Zoning Commission is not permitted to respond to your comments during the meeting per the Texas Open Meetings Act

Chairman Dr. Conway explained how open forum is conducted and asked if anyone who wished to speak to come forward at this time; there being no one indicating such Chairman Dr. Conway closed the open forum.

#### IV.CONSENT AGENDA

These agenda items are administrative in nature or include cases that meet all of the technical requirements stipulated by the Unified Development Code (UDC) and Chapter 38, Subdivisions, of the Municipal Code of Ordinances, and do not involve discretionary approvals.

2. Approval of Minutes for the April 15, 2025 Planning and Zoning Commission meeting.

# 3. P2025-011 (HENRY LEE)

Consider a request by Jordan and Erin Wood, Alan and Melody Pieratt, and Charles Smith for the approval of a <u>Replat</u> for Lots 4, 5, 6, & 7 Block A, Integrity Addition, Phase 1 being a 1.80-acre tract of land identified as Lots 1 & 3, Block A, Integrity Addition, Phase 1; Lot N, of the B. F. Boydston Addition; and Lot 1, Block A, E. L. B. Addition, City of Rockwall, Rockwall County, Texas, zoned Zero Lot Line (ZL-5) District, addressed as 607, 611, & 615 E. Boydstun Avenue, and take any action necessary.

Vice-Chairman Womble made a motion to approve the Consent Agenda. Commissioner Thompson seconded the motion which passed by a vote of 5-0.

# V.PUBLIC HEARING ITEMS

This is a time for anyone to speak concerning their issues with a public hearing case. If you would like to speak regarding an item listed in this section, please submit a <u>Request to Address the Planning and Zoning Commission</u> (i.e. the yellow forms available at the podium or from staff). The Planning and Zoning Commission Chairman will call upon you to come forward at the proper time or will ask if anyone in the audience would like to speak. Please limit all comments to three (3) minutes out of respect for the time of other citizens.

### 4. Z2025-012 (ANGELICA GUEVARA)

Hold a public hearing to discuss and consider a request by David Gamez for the approval of a <u>Specific Use Permit (SUP)</u> for Residential Infill in an Established Subdivision on a 0.17-acre parcel of land identified as Lot 3, Block A, Gamez Addition, City of Rockwall, Rockwall County, Texas, zoned Single Family 7 (SF-7) District, situated within the Southside Residential Neighborhood Overlay (SRO) District, addressed as 614 E. Boydstun Avenue, and take any action necessary.

Planning Technician Angelica Guevara provided a brief summary in regard to the applicant's request. The applicant is requesting approval for a Specific Use Permit (SUP) for a residential infill for the purpose to construct a single-family home on the subject property. The property is located within the southside overlay district which typically sees smaller homes on smaller lots that are built to a certain standard and in this case the applicant is proposing to construct a 1,031 SF single-family home that meets all the density and dimensional requirements for a home in this district and matches most of the homes in the surrounding areas that are within the southside overlay district. On March 18, 2025 staff mailed out notices

to property owner and occupants within 500 FT of the subject property. At this time, staff had received one (1) notice in favor and two (2) in opposition of the applicants request. Staff received another notice they were in opposition of the applicants request but they explained they were in opposition unless they had an attached garage which it did and, in this case, it would be in favor.

Chairman Dr. Conway opened the public hearing and asked anyone who wished to speak to come forward at this time.

Susan Gamez 602 Laurence Drive Heath, TX 75032

Mrs. Gamez came forward and explained the house would be for her father and her grandparent.

Jay Odom 601 N Fannin Rockwall, TX 75087

Mr. Odom came forward and expressed he has issues in regards to the architectural standard.

Vice-Chairman Womble asked if the established subdivision was on the side of where the proposed building will be.

Blake Kennedy 619 E. Boydstun Avenue Rockwall, TX 75087

Mr. Kennedy came forward and explained he is opposed of having a building that would depreciate the area.

Director of Planning and Zoning Ryan Miller explained building materials cannot be considered based by the State of Texas H.B. No. 2439 that was adopted in 2019.

Corky Randolph 621 E. Boydstun Rockwall, TX 75087

Mr. Randolph came forward and explained he is not in favor of the applicants request.

Susan Gamez 602 Laurence Drive Heath, TX 75032

Mrs. Gamez came forward and expressed that she would like to build the house the way it was presented.

Chairman Dr. Conway asked if anyone else who wished to speak to come forward at this time. There being no one indicating such, Chairman Dr. Conway closed the public hearing and brought the item back to Commission for discussion or action.

Commissioner Brock asked if we can regulate building materials.

Director of Planning and Zoning Ryan Miller explained that we cannot regulate building materials based by the state of Texas H.B. No. 2439

Commissioner Hagaman asked if there was anything it did not match with.

Planning Technician Angelica Guevara mentioned the only thing would be the driveway spacing but there wouldn't be any other space to implement the driveway. Other then that, it meets everything.

Commissioner Hagaman asked how far away the driveways are supposed to be.

Director of Planning and Zoning Ryan Miller explained that typically in the residential district it would be 100 FT.

After some discussion, Commissioner Brock Made a motion to approve Z2025-012. Vice-Chairman Womble seconded the motion which passed by a vote 4-1 with commissioner Hagaman dissenting.

VI.ACTION ITEMS

These items are not advertised public hearings and deal with discretionary approvals for the Planning and Zoning Commission related to variances and special exceptions to the technical requirements of the Unified Development Code (UDC) or Chapter 38, Subdivisions, of the Municipal Code of Ordinances.

130 5. **SP2025-011** (HENRY LEE)

Discuss and consider a request by Drew Donosky of Claymoore Engineering for the approval of a <u>Site Plan</u> for the expansion of an existing *Mini-Warehouse Facility* on a 5.00-acre tract of land identified as Tract 2-6 of the J. A. Ramsey Survey, Abstract No. 186, City of Rockwall, Rockwall County, Texas, zoned

Planned Development District 46 (PD-46) [Ordinance No. 25-12] for Commercial (C) District land uses, situated within the SH-276 Overlay (SH-276 OV) District, addressed as 2301 SH-276, and take any action necessary.

Director of Planning and Zoning Ryan Miller provided a brief summary in regard to the applicants request. The applicant is requesting approval of a site plan for an expansion of an existing mini-warehouse facility. A bit of background on the property and the existing facility were constructed in 1997. Prior to being annexed into the City of Rockwall. Following annexation, the property was rezoned in 1999 to Planned Development District 46 (PD-46) for commercial land uses. Within this Planned Development District mini-warehouse facility was an established by right use for the subject property. The applicant is proposing to expand the existing facility to construct an additional 45,755 SF mini-warehouse facility. The submitted site plan, landscape plan and photometric plan and building elevations generally conform to the technical requirements for both the Unified Development Code (UDC) and Planned Development District 46 (PD-46). However, they are several variances and exceptions associated with this request. The applicant is requesting variances an exception to exceed a number of storage units per acre and the UDC allows up to 625 units on the subject property. The applicant is proposing 706 units and would exceed the maximum by eighty-one (81) units. The second is an exception to maintain direct access off of SH-276. Direct access off of SH-276 is generally prohibited for mini-warehouse uses although, the existing facility is legally nonconforming and adding the new facility the new expansion would expand or increase this non-conformity. The third an exception to allow a parapet roof set instead of a pitch roof system. In this case the Architectural Review Board (ARB) did recommend approval of the building design. They are also requesting a variance to the architectural standards specifically the elevations do not satisfy the requirements for the four-sided architecture and is an overlay district requirement. Finally, they are requesting an exception to the minimum landscaping requirements. The applicant has proposed several compensatory measures including increased tree caliper size, increase tree planting and the removals of existing barbed wire fencing. They also listed several others but staff has determined that not all of the proposed compensatory measures qualify and that the number of compensatory measures provided is insufficient compared to the number of exceptions being requested. Staff came to that conclusion based off the fact that the code requires two (2) compensatory measures for each variance/ exception being requested. Additionally, the proposal has been reviewed in conformance to Our Hometown vision 2040 comprehensive plan. Staff notes that while the zoning allows the use by right the expansion of the mini-warehouse facility is generally inconsistent with the future vision for this area which is intended to transition towards neighborhood or convenience commercial centers in the future. ARB did review the changes the applicant provided and ARB requested that they added store front windows to soften the appearance of the building adjacent to SH 276 and along Springer road. The applicant had made those changes and ARB did recommend approval.

Commissioner Hagaman asked if they build this today they would not have access to 276.

Drew Donosky 1903 Central Drive Bedford, TX 76021

133

134

135 136

137

138

139

140

141

142

143

144

145

146

147

148

149

150

151

152

153

154

155

156

157

158

159 160

161 162

163

164

165 166

167 168

169 170

171 172

173

174

175 176

177

178

179 180

181 182

183

184 185

186

187

188

189 190

191

192

193

194

195

196 197

198

Mr. Donosky came forward and explained that the big variance they are requesting is for unit density.

Chairman Dr. Conway asked if they are willing to cut back some of the units.

Commissioner Hagaman asked if they could make units bigger.

Shah Shrenik 3935 Bowie Lane Dallas, TX 75220

David Baca 100 N Travis St Sherman, TX 75090

Mr. Shrenik came forward and explained he would need to review to see if they are able to come down in units.

Commissioner Brock made a motion to table SP2025-011 to the May 13th meeting. Vice-Chairman Womble seconded the motion which was tabled by a vote of 5-0.

#### 6. MIS2025-007 (HENRY LEE)

Discuss and consider a request by Jarod Plummer for the approval of a <u>Miscellaneous Request</u> for an <u>Exception</u> to allow synthetic plant materials on 0.2890-acre parcel of land identified as Lot 8, Block H, the Shores Addition, City of Rockwall, Rockwall County, Texas, zoned Planned Development District 3 (PD-3) for Single-Family 7 (SF-7) District land uses, addressed as 1370 Champion Drive, and take any action necessary.

Director of Planning and Zoning Ryan Miller provided a brief summary in regard to the applicants request. The applicant is requesting am exception to the City's landscaping standards typically concerning the use of synthetic plant materials. In March the neighborhood improvement services initiated a proactive code enforcement case after observing that artificial turf had been installed on the subject property. Following discussion with the applicant or the property owner he submitted a formal application requesting an exception on April 17<sup>th</sup>. Artificial or synthetic plant materials such as artificial turf is prohibited in certain areas of residential properties. Additionally, the code limits the amount of artificial turf permitted 400 SF in rear yard. In this case, the property features 1700 SF of artificial turf within the rear and side yards.

Commissioner Hagaman asked if they can have 400 SF.

199 Jarod Plummer200 1370 Champion Drive

 Mr. Plummer came forward and asked when the turf ordinance had come into place.

Director of Planning and Zoning Ryan Miller explained that previously turf was not allowed at all.

Commissioner Hagaman made a motion to approve MIS2025-007. Commissioner Thompson seconded the motion which passed by a vote of 5-0.

#### 7. MIS2025-008 (HENRY LEE)

Discuss and consider a request by Brian Cramer of CCD-Rockwall, LLC for the approval of a *Miscellaneous Request* for an *Alternative Tree Mitigation Settlement Agreement* for a residential subdivision on a 262.94-acre tract of land identified as Tracts 17-13, 17-14, 17-15, 17-16, & 40-8 of the W. W. Ford Survey, Abstract No. 80, City of Rockwall, Rockwall County, Texas, zoned Planned Development District 99 (PD-99) for Single-Family 10 (SF-10) and limited General Retail (GR) District land uses, located on the east side of SH-205 [S. *Goliad Street*] south of the intersection of SH-205 and FM-549, and take any action necessary.

Director of Planning and Zoning Ryan Miller provided a brief summary in regard to the applicants request. The applicant is requesting an alternative tree mitigation settlement agreement for the Southside Hills subdivision. The subdivision will ultimately consist of 384 residential lots which will be developed at a gross density of 1.45 dwelling units per acre and will include approximately 52.9 acres of open space and 1.1-acre amenity center and an 11.6-acre pf public park. Based on the preliminary tree survey the development of this site is expected to result in the removal of approximately 17,552 caliper inches of protected trees. After applying the 20% tree preservation credit for the tree save on the flood plain the adjusted mitigation is down to approximately 14,042 caliper inches. The applicant has submitted a proposed landscape plan that includes the planting of 1,867 canopy trees that will equate to 7,468 caliper inches. After accounting for these the remaining balance is around 6574 caliper inches. Under the city's UDC applicants are permitted to mitigate up to 20% of their obligation through a fee in lieu of planting. The remainder planting on site. In this case the mitigation fee alone will be 280,843 however, the applicant remaining obligation exceeds what can be mitigated through the payment alone. As such, the applicant is requesting approval of an alternative tree mitigation agreement. The applicant proposes to provide additional public parking improvements above and beyond of what is already required by planned development district 99 (PD-99). Typically, the applicant is following the same enhancement and are increasing the trail widths of the hike and bike trails from 6 feet to 8 feet.

Brian Cramer 4925 Greenville Avenue Dallas, TX 75206

Mr. Cramer came forward and provided additional details in regards to his request.

Vice-Chairman Womble made a motion to approve MIS2025-007. Commissioner Brock seconded the motion which passed by a vote of 5-0.

#### 237 VII.DISCUSSION ITEMS

These items are for discussion between staff and the Planning and Zoning Commission and relate to administrative information and/or cases that will come forward for action or public hearing at a future Planning and Zoning Commission meeting. Public comment on these cases can take place when these items are considered for action by the Planning and Zoning Commission. The anticipated Planning and Zoning Commission public hearing and/or action date for the following cases is May 13, 2025.

#### 8. **Z2025-017** (ANGELICA GUEVARA)

Hold a public hearing to discuss and consider a request by James Jackson on behalf of Eastridge Church of Christ for the approval of a <u>Specific Use Permit (SUP)</u> for a <u>Church/House of Worship</u> on a 15.159-acre parcel of land identified as a portion of Lot 1, Block A, Rockwall Lakeside Church of Christ Addition, City of Rockwall, Rockwall County, Texas, zoned Agricultural (AG) District, situated within the FM-549 Overlay (FM-549 OV) District, addressed as 670 N. Stodghill Road, and take any action necessary.

James Jackson 1085 Hidden Lakes Way Rockwall, TX 75087

Mr. Jackson came forward and explained they are in the process of building a youth/ multipurpose building in the back of there existing church building.

Chairman Dr. Conway advised that this item will come back before the Commission for discussion or action on May 13, 2025.

# 9. **Z2025-018** (BETHANY ROSS)

Hold a public hearing to discuss and consider a request by Adam Buczek of the Skorburg Company on behalf of Dr. Karl Erwin of the Estate of Karl W. Erwin for the approval of a *Zoning Change* from an Agricultural (AG) District to a Single-Family 1 (SF-1) District on a 2.581-acre portion of a larger 101.43-acre tract of land identified as Tract 4 of the J. M. Gass Survey, Abstract No. 88, City of Rockwall, Rockwall County, Texas, zoned Agricultural (AG) District, addressed as 379 N. Country Lane, and take any action necessary.

Planner Bethany Ross provided a brief summary in regard to the applicants request. Explained that this is a zoning change from Agricultural (AG) to Single-Family 1 (SF-1). It does meet all the future land use plan contained within the comprehensive plan.

Adam Buczeck

269 8214 Westchester Drive
 270 Suite 900
 271 Dallas, TX 75225

 Mr. Buzcek came forward and explained he is asking to conform to the comprehensive plan to zone it to two minimum 1 acre lots.

Chairman Dr. Conway advised that this item will come back before the Commission for discussion or action on May 13, 2025.

# 277 10. Z2025-019 (ANGELICA GUEVARA)

Hold a public hearing to discuss and consider a request by Luis and Elsa Cervantes for the approval of a <u>Specific Use Permit (SUP)</u> for a <u>Detached Garage</u> that does not meet the minimum requirements on a 0.4950-acre parcel of land identified Lots 1208, 1209, 1210 of the Rockwall Lake Estates #2 Addition, City of Rockwall, Rockwall County, Texas, zoned Planned Development District 75 (PD-75) for Single-Family 7 (SF-7) District land uses, addressed as 251 Wayne Drive, and take any action necessary.

Planning Technician Angelica Guevara provided a brief summary in regard to the applicants request. The applicant has requested to withdraw their case but will be coming back before the commission for action on May 13, 2025.

# 286 11. **Z2025-020 (ANGELICA GUEVARA)**

Hold a public hearing to discuss and consider a request by Justin Jeffus for the approval of a <u>Specific Use Permit (SUP)</u> for an Accessory Structure that exceeds the maximum size on a 1.06-acre parcel of land identified Lot 2 of the Blase Addition, City of Rockwall, Rockwall County, Texas, zoned Single-Family 10 (SF-10) District, addressed as 1214 East Fork Road, and take any action necessary.

Planning Technician Angelica Guevara provided a brief summary in regard to the applicants request. The applicant is requesting an accessory structure. The only concern staff had was in regard to the existing putting green but the applicant has mentioned he will be removing it and the accessory structure will take its place.

Justin Jeffus 1214 E. Fork Rockwall, TX 75087

Mr. Jeffus came forward and expressed the putting green will be removed.

Chairman Dr. Conway advised that this item will come back before the Commission for discussion or action on May 13, 2025.

# 303 12. **Z2025-021** (HENRY LEE)

Hold a public hearing to discuss and consider a request by Joseph Bickham of the Trinity River Development, LLC on behalf of Aaron Albright of BYJ Holdings for the approval of a <u>Zoning Change</u> from an Agricultural (AG) District to a Commercial (C) District for a 1.650-acre portion of a larger 31.393-acre tract of land identified as Tract 3 of the N. Butler Survey, Abstract No. 20, City of Rockwall, Rockwall County, Texas, zoned Agricultural (AG) District, situated within the SH-205 By-Pass Overlay (SH-205 BY-OV) District, generally located north of the intersection of John King Boulevard and Airport Road, and take any action necessary.

Director of Planning and Zoning Ryan Miller provided a brief summary in regard to the applicants request. The property is currently zoned for medium density residential and it is north of an existing area that is designated for commercial retail sand are requesting to change the zoning to commercial to match the existing zoning south of this subject property.

Jeff Caroll 750 E. Interstate 30 Rockwall, TX 75087

Mr. Caroll came forward and expressed they have been working with staff.

Vice-Chairman Womble asked if they were outside off the flight path.

Chairman Dr. Conway advised that this item will come back before the Commission for discussion or action on May 13, 2025.

# 324 13. **Z2025-022 (ANGELICA GUEVARA)**325 Hold a public hearing to discuss and o

Hold a public hearing to discuss and consider a request by Jerret R. Smith for the approval of a <u>Specific Use Permit (SUP)</u> for Residential Infill in an Established Subdivision on a 0.1960-acre parcel of land identified as Lot 2, Block A, Highridge Addition, City of Rockwall, Rockwall County, Texas, zoned Single-Family 10 (SF-10) District, and addressed as 704 S. Alamo Road, and take any action necessary.

Planning Technician Angelica Guevara provided a brief summary in regard to the applicants request. This is a request for a Specific Use Permit (SUP) and meets all the density and dimensional requirements for a home in a single-family district.

Jerret Smith 704 S. Alamo Road Rockwall, TX 75087

Mr. Smith came forward and provided additional details in regards to his request.

 Chairman Dr. Conway advised that this item will come back before the Commission for discussion or action on May 13, 2025.

340 14 **P202** 

340 14. P2025-012 (BETHANY ROSS)

Discuss and consider a request by Chase Finch of Corwin Engineering, Inc. on behalf of John Arnold of Quail Hollow SF, LTD for the approval of a <u>Final Plat</u> for Phase 2 of the Quail Hollow Subdivision consisting of 111 lots on 42.742-acres being identified as Lot 20, Block G of Quail Hollow, Phase 1 Addition, City of Rockwall, Rockwall County, Texas, zoned Planned Development District 97 (PD-97) for Single-Family 10 (SF-10) District land uses, generally located at the northwest corner of the intersection of E. Quail Run Road and Hays Road, and take any action necessary.

Planner Bethany Ross explained this will be going to Parks Board on May 6, 2025.

# 348 15. P2025-013 (HENRY LEE)

Discuss and consider a request by Joshua Ince of Kirkman Engineering, LLC on behalf of Matt Bodzy of Zennial Rockwall, LLC for the approval of a <u>Preliminary Plat</u> for Lots 1-10, Block A, Rockwall Retail Addition being a 11.836-acre tract of land identified as Tract 5-3 of the W. H. Baird Survey, Abstract No. 25, City of Rockwall, Rockwall County, Texas, zoned Planned Development District 45 (PD-45) for General Retail (GR) District land uses, situated within the SH-205 By-Pass Overlay (SH-205 BY OV) and SH-276 Overlay (SH-276 OV) District, generally located southeast corner of the intersection of SH-276 and S. John King Boulevard, and take any action necessary.

Planner Bethany Ross provided a brief summary in regard to the applicants request. Explained they are not meeting some of the subdivision requirements. Staff emailed them comments in that regard. In addition, there is numerous use that will require a SUP and they will ultimately be discretionary. Staff also wanted them to finish the three-tiered screening landscaping.

### 359 16. **P2025-014** (HENRY LEE)

Consider a request by Meredith Joyce of Michael Joyce Properties on behalf of John Vick of Qualico Development, Inc. for the approval of a *Final Plat* for the Peachtree Meadows Subdivision consisting of 147 single-family residential lots on a 45.95-acre tract of land identified as Tract 5 of the J. R. Johnson Survey, Abstract No. 128, City of Rockwall, Rockwall County, Texas, zoned Planned Development District 101 (PD-101) [*Ordinance No. 23-11*] for Single-Family 10 (SF-10) District land uses, generally located on the southside of Mims Road west of the intersection of Mims Road and National Drive, and take any action necessary.

Director of Planning and Zoning Ryan Miller explained this will go to Parks Board on May 6, 2025.

### 368 17. SP2025-014 (BETHANY ROSS)

Discuss and consider a request by Jimmy Strohmeyer of Strohmeyer Architects, Inc. on behalf Dan Bobst of HH Retail Center, LP for the approval of a <u>Site Plan</u> for a *Retail/Office Building* on a 2.893-acre parcel of land identified as Lot 2, Block B, Harbor District Addition, City of Rockwall, Rockwall County, Texas, zoned Planned Development District 32 (PD-32), situated within the IH-30 Overlay (IH-30 OV) District, addressed as 2351 Harbor Heights Drive, and take any action necessary.

Planner Bethany Ross provided a brief summary in regard to the applicants request. Explained that staff will be needing an overall site plan for this subdistrict since the parking is currently not sufficient. ARB did look at this and they requested they added rust brick and the canopy on the side.

Phillip Craddock 551 Embargo Drive Fate, TX 75189

Mr. Craddock came forward and provided additional details in regards to the applicants request.

Chairman Dr. Conway advised that this item will come back before the Commission for discussion or action on May 13, 2025.

# 386 18. SP2025-015 (BETHANY ROSS)

Discuss and consider a request by Chase Finch of Corwin Engineering, Inc. on behalf of John Arnold of Quail Hollow SF, LTD for the approval of a <u>Site Plan</u> for Phase 2 of the Quail Hollow Subdivision consisting of 111 lots on 42.742-acres being identified as Lot 20, Block G of Quail Hollow, Phase 1 Addition, City of Rockwall, Rockwall County, Texas, zoned Planned Development District 97 (PD-97) for Single-Family 10 (SF-10) District land uses, generally located at the northwest corner of the intersection of E. Quail Run Road and Hays Road, and take any action necessary.

Planner Bethany Ross explained this will be going to Parks Board on May 6, 2025.

# 394 19. SP2025-016 (BETHANY ROSS)

Discuss and consider a request by Todd Martin, PE of Kimley-Horn on behalf of Tracy Tuttle of Lakepointe Church for the approval of an <u>Amended Site Plan</u> for an existing <u>Church/House of Worship</u> (i.e. <u>Lakepointe Church</u>) being a 34.4904-acre parcel of land identified as Lot 3, Block A, Lake Pointe Baptist Church Addition, City of Rockwall, Rockwall County, Texas, zoned Commercial (C) District, situated within the IH-30 Overlay (IH-30 OV) District, addressed as 701 E. IH-30, and take any action necessary.

Planner Bethany Ross provided a brief summary in regard to the applicants request. The applicant is requesting an expansion to lakepointe church

402 Todd Martin 403 203 W. Nash Street 404 Terrell, TX 75160

405			
406 407		Mr. Martin came forward and explained they are wanting to request syntheti	c plant material and a stationary food truck.
408		Director of Planning and Zoning Ryan Miller explained they will have a comm	ercial structure since they will be leaving it on site and will add a skirting
409		around the structure.	
410		AP 1 A 1	
411 412		Nick Adams 467 Chippendale	
413		Heath, TX 75032	
414			
415 416		Mr. Adams came forward and expressed that the turf would be beneficial purposes as well.	since they want to use it for open space for congregation and safety
417		purposes as well.	
418		John Ordell	
419		880 Ivy Lane	
420 421		Rockwall, TX 75087	
422		Mr. Ordell came forward and explained it would help to accommodate stude	nts during there youth ministry programs.
423		Nr. 01 : 11   1   1   1   1   1   1   1   1	
424 425		Vice-Chairman womble asked if the church would have the ability to have a	sport court.
426		Chairman Dr. Conway advised that this item will come back before the Com	mission for discussion or action on May 13, 2025.
427			·
428 429		20. <u>Director's Report</u> of post City Council meeting outcomes for development cases (	RYAN MILLER).
430		MIS2025-004: Exception to the Utility Requirements for the REDC (APPROVED)	1
431		Z2025-011: PD Development Plan for Townhomes in PD-32 (1 <sup>ST</sup> READING; AF	
432		• Z2025-012: Specific Use Permit (SUP) for Residential Infill in an Established Su	
433		Z2025-013: Specific Use Permit (SUP) for Residential Infill Adjacent to an Estable 2005 244 Octable Permit (SUP) for Adjacent to Provide Permit (SUP) for	
434 435		<ul> <li>Z2025-014: Specific Use Permit (SUP) for a Minor Automotive Repair Garage a</li> <li>Z2025-015: Specific Use Permit (SUP) for Residential Infill in an Established Su</li> </ul>	
436		(1st READING; APPROVED)	outlined and a cook quartors cooking by Eving of the at 1905 C. Stark Chook
437		Z2025-016: Specific Use Permit (SUP) for an Accessory Building at 2201 Sande	rson Lane (1 <sup>ST</sup> READING; APPROVED)
438 439		Director of Planning and Zoning Ryan Miller provided a brief update about t	no outcome of the shove referenced eachs at the City Council meeting
440		Director of Flamming and Zonning Kyan Miller provided a brief dedate about t	ie outcome of the above referenced cases at the only council meeting.
441	VIII	/III. <u>ADJOURNMENT</u>	
442 443		Chairman Dr. Camuray adjacement the masting at 7,470M	
444		Chairman Dr. Conway adjourned the meeting at 7:47PM	
445		PASSED AND APPROVED BY THE PLANNING & ZONING COMMISSION OF 1	HE CITY OF ROCKWALL, Texas, this day of
446		, 2025.	
447 448			
449		Der	ek Deckard, Chairman
450		Attest:	
451 452		Melanie Zavala, Planning Coordinator	
453		metanie Zavaia, i ianning Coolumator	
454		21. Work Session. The Planning and Zoning Commission will be holding a work	
455 456		held in the City Council Conference Room to discuss the 2025 Existing Con	nditions Report and Tapestry Segmentation Report.
400			



# CITY OF ROCKWALL

# PLANNING AND ZONING COMMISSION CASE MEMO

# PLANNING AND ZONING DEPARTMENT

385 S. GOLIAD STREET • ROCKWALL, TX 75087 PHONE: (972) 771-7745 • EMAIL: PLANNING@ROCKWALL.COM

**TO:** Planning and Zoning Commission

**DATE:** May 13, 2025

**APPLICANT:** Chase Finch; Corwin Engineering

**CASE NUMBER:** P2025-012; Final Plat for Phase 2 of the Quail Hollow Subdivision

# **SUMMARY**

Discuss and consider a request by Chase Finch of Corwin Engineering, Inc. on behalf of John Arnold of Quail Hollow SF, LTD for the approval of a *Final Plat* for Phase 2 of the Quail Hollow Subdivision consisting of 111 lots on 42.742-acres being identified as Lot 20, Block G of Quail Hollow, Phase 1 Addition, City of Rockwall, Rockwall County, Texas, zoned Planned Development District 97 (PD-97) for Single-Family 10 (SF-10) District land uses, generally located at the northwest corner of the intersection of E. Quail Run Road and Hays Road, and take any action necessary.

# **PLAT INFORMATION**

- ☑ Purpose. The applicant is requesting the approval of a Final Plat for a 42.742-acre parcel of land (i.e. Lot 20, Block G of Quail Hollow, Phase 1 Addition) for the purpose of establishing Phase 2 of the Quail Hollow Subdivision, which will consist of 111 single-family residential lots and eight (8) open space lots (i.e. Lot 30, Block A; Lot 1, Block L; Lot 6, Block E; Lot 15, Block F; Lot 24, Block D; Lot 20, Block G; Lot 15, Block C; Lot 8, Lot 29, Block G). Concurrently with this request, the applicant has submitted a PD Site Plan [Case No. SP2024-049] in accordance with the requirements of the Planned Development District Ordinance.
- ☑ <u>Background.</u> The subject property was annexed on March 16, 1998 by <u>Ordinance No. 98-10 [Case No. A1998-001]</u>. At the time of annexation, the subject property was zoned Agricultural (AG) District. On August 15, 2022, the City Council approved <u>Ordinance No. 22-44</u> rezoning the subject property from an Agricultural (AG) District to Planned Development District 97 (PD-97). On September 19, 2022, the City Council approved a <u>Preliminary Plat [Case No. P2022-037]</u> and <u>Master Plat [Case No. P2022-039]</u> for the subject property. On November 7, 2022, the City Council approved a revised <u>Master Plat [Case No. P2022-039]</u>, which changed the phasing lines established on the previous <u>Master Plat.</u> On February 28, 2023, the Planning and Zoning Commission approved a <u>Site Plan [Case No. SP2023-001]</u> for Phase 1 of the Quail Hollow Subdivision. On March 6, 2023, the City Council approved a <u>Final Plat [Case No. P2023-002]</u> for Phase 1 of the Quail Hollow Subdivision.
- ☑ Parks Board. On December 3, 2024, the Parks and Recreation Board reviewed the Final Plat and made the following recommendations concerning the proposed subdivision:
  - (1) The property owner shall pay Cash-In-Lieu of Land Fees of \$82,574.01 (i.e. \$743.91 x 111 lots = \$82,574.01), and
  - (2) The property owner shall pay *Pro-Rata Equipment* fees of \$70,563.81 (i.e. \$635.71 x 111 lots = \$70,563.81).
- ☑ <u>Conformance to the Subdivision Ordinance</u>. The surveyor has completed the majority of the technical revisions requested by staff, and this plat -- conforming to the requirements for plats as stipulated by the Subdivision Ordinance in the Municipal Code of Ordinances -- is recommended for conditional approval pending the completion of final technical modifications, submittal requirements, and conformance to the items listed in the Conditions of Approval section of this case memo.

# **CONDITIONS OF APPROVAL**

If the Planning and Zoning Commission chooses to recommend approval of a *Final Plat* for Phase 2 of the Quail Hollow Subdivision, staff would propose the following conditions of approval:

- (1) All technical comments from City Staff (i.e. Engineering, Planning and Fire Department) shall be addressed prior to release of the civil engineering plans; and,
- (2) The development shall adhere to the Parks and Recreation Department's recommendations as outlined above in this case memo; and,
- (3) Any construction resulting from the approval of this <u>Final Plat</u> shall conform to the requirements set forth by the Unified Development Code (UDC), the International Building Code (IBC), the Rockwall Municipal Code of Ordinances, city adopted engineering and fire codes and with all other applicable regulatory requirements administered and/or enforced by the state and federal government.



# **DEVELOPMENT APPLICATION**

City of Rockwall Planning and Zoning Department 385 S. Goliad Street Rockwall, Texas 75087

PLANNING & ZONING CASE NO.
NOTE: THE APPLICATION IS NOT CONSIDERED ACCEPTED BY THE CITY UNTIL THE PLANNING DIRECTOR AND CITY ENGINEER HAVE SIGNED BELOW.
DIRECTOR OF PLANNING:
CITY ENGINEER:

Rockwall, Texas 75087 PLEASE CHECK THE APPROPRIATE BOX BELOW TO INDICATE THE TYPE OF DEVELOPMENT REQUEST [SELECT ONLY ONE BOX]: **PLATTING APPLICATION FEES: ZONING APPLICATION FEES:** ■ MASTER PLAT (\$100.00 + \$15.00 ACRE) 1 ☐ ZONING CHANGE (\$200.00 + \$15.00 ACRE) 

1 ☐ PRELIMINARY PLAT (\$200.00 + \$15.00 ACRE) 1 ☐ SPECIFIC USE PERMIT (\$200.00 + \$15.00 ACRE) 1 & 2 ☐ FINAL PLAT (\$300.00 + \$20.00 ACRE)¹ □ PD DEVELOPMENT PLANS (\$200.00 + \$15.00 ACRE) 1 ☐ REPLAT (\$300.00 + \$20.00 ACRE) 1 OTHER APPLICATION FEES: ☐ AMENDING OR MINOR PLAT (\$150.00) ☐ TREE REMOVAL (\$75.00) ☐ PLAT REINSTATEMENT REQUEST (\$100.00) □ VARIANCE REQUEST/SPECIAL EXCEPTIONS (\$100.00) <sup>2</sup> SITE PLAN APPLICATION FEES: : IN DETERMINING THE FEE, PLEASE USE THE EXACT ACREAGE WHEN MULTIPLYING BY THE ☐ SITE PLAN (\$250.00 + \$20.00 ACRE) <sup>1</sup> PER ACRE AMOUNT. FOR REQUESTS ON LESS THAN ONE ACRE, ROUND UP TO ONE (1) ACRE. : A \$1,000.00 FEE WILL BE ADDED TO THE APPLICATION FEE FOR ANY REQUEST THAT ☐ AMENDED SITE PLAN/ELEVATIONS/LANDSCAPING PLAN (\$100.00) INVOLVES CONSTRUCTION WITHOUT OR NOT IN COMPLIANCE TO AN APPROVED BUILDING PERMIT PROPERTY INFORMATION [PLEASE PRINT] **ADDRESS** Quail Hollow Phase 2 SUBDIVISION LOT **BLOCK** Northeast corner of said Hays Lane and Quail Run Road GENERAL LOCATION ZONING, SITE PLAN AND PLATTING INFORMATION [PLEASE PRINT] **CURRENT ZONING CURRENT USE** PROPOSED ZONING PROPOSED USE **ACREAGE** 42.742 LOTS [CURRENT] LOTS [PROPOSED] 111 SITE PLANS AND PLATS: BY CHECKING THIS BOX YOU ACKNOWLEDGE THAT DUE TO THE PASSAGE OF HB3167 THE CITY NO LONGER HAS FLEXIBILITY WITH REGARD TO ITS APPROVAL PROCESS, AND FAILURE TO ADDRESS ANY OF STAFF'S COMMENTS BY THE DATE PROVIDED ON THE DEVELOPMENT CALENDAR WILL RESULT IN THE DENIAL OF YOUR CASE. OWNER/APPLICANT/AGENT INFORMATION [PLEASE PRINT/CHECK THE PRIMARY CONTACT/ORIGINAL SIGNATURES ARE REQUIRED] ☐ OWNER Quail Hollow SF, LTD. □ APPLICANT Corwin Engineering, Inc. CONTACT PERSON John Amold CONTACT PERSON Chase Finch **ADDRESS ADDRESS** 200 W. Belmont, Ste. E. 8214 Westchester Dr. Ste. 900 CITY, STATE & ZIP CITY, STATE & ZIP Allen, Texas 75013 Dallas, Tx 75202 214-522-4945 972-396-1200 **PHONE PHONE** jamold@skorburgcompany.com E-MAIL E-MAIL cfinch@corwinengineering.com NOTARY VERIFICATION [REQUIRED] BEFORE ME, THE UNDERSIGNED AUTHORITY, ON THIS DAY PERSONALLY APPEARED John Arnold [OWNER] THE UNDERSIGNED, WHO STATED THE INFORMATION ON THIS APPLICATION TO BE TRUE AND CERTIFIED THE FOLLOWING:

"I HEREBY CERTIFY THAT I AM THE OWNER FOR THE PURPOSE OF THIS APPLICATION; ALL INFORMATION SUBMITTED HEREIN IS TRUE AND CORRECT; AND THE APPLICATION FEE OF \$
1,154.80
TO COVER THE COST OF THIS APPLICATION, HAS BEEN PAID TO THE CITY OF ROCKWALL ON THIS THE

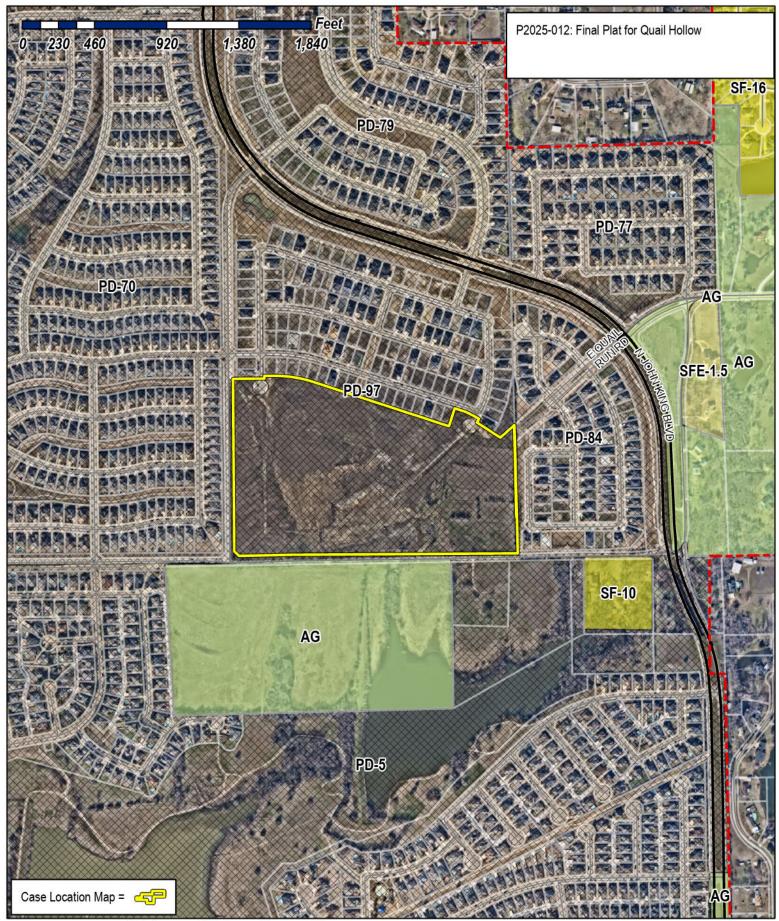
MARCh
20,25. BY SIGNING THIS APPLICATION, I AGREE THAT THE CITY OF ROCKWALL (I.E. "CITY") IS AUTHORIZED AND PERMITTED TO PROVIDE INFORMATION CONTAINED WITHIN THIS APPLICATION TO THE PUBLIC. THE CITY IS ALSO AUTHORIZED AND PERMITTED TO REPRODUCE ANY COPYRIGHTED INFORMATION SUBMITTED IN CONJUNCTION WITH THIS APPLICATION, IF SUCH REPRODUCTION IS ASSOCIATED OR IN RESPONSE TO A REQUEST FOR PUBLIC INFORMATION."

GIVEN UNDER MY HAND AND SEAL OF OFFICE ON THIS THE

OWNER'S SIGNATURE

NOTARY PUBLIC IN AND FOR THE STATE OF TEXAS

MY COMMISSION EXPIRES 2 / 1 / 2.028

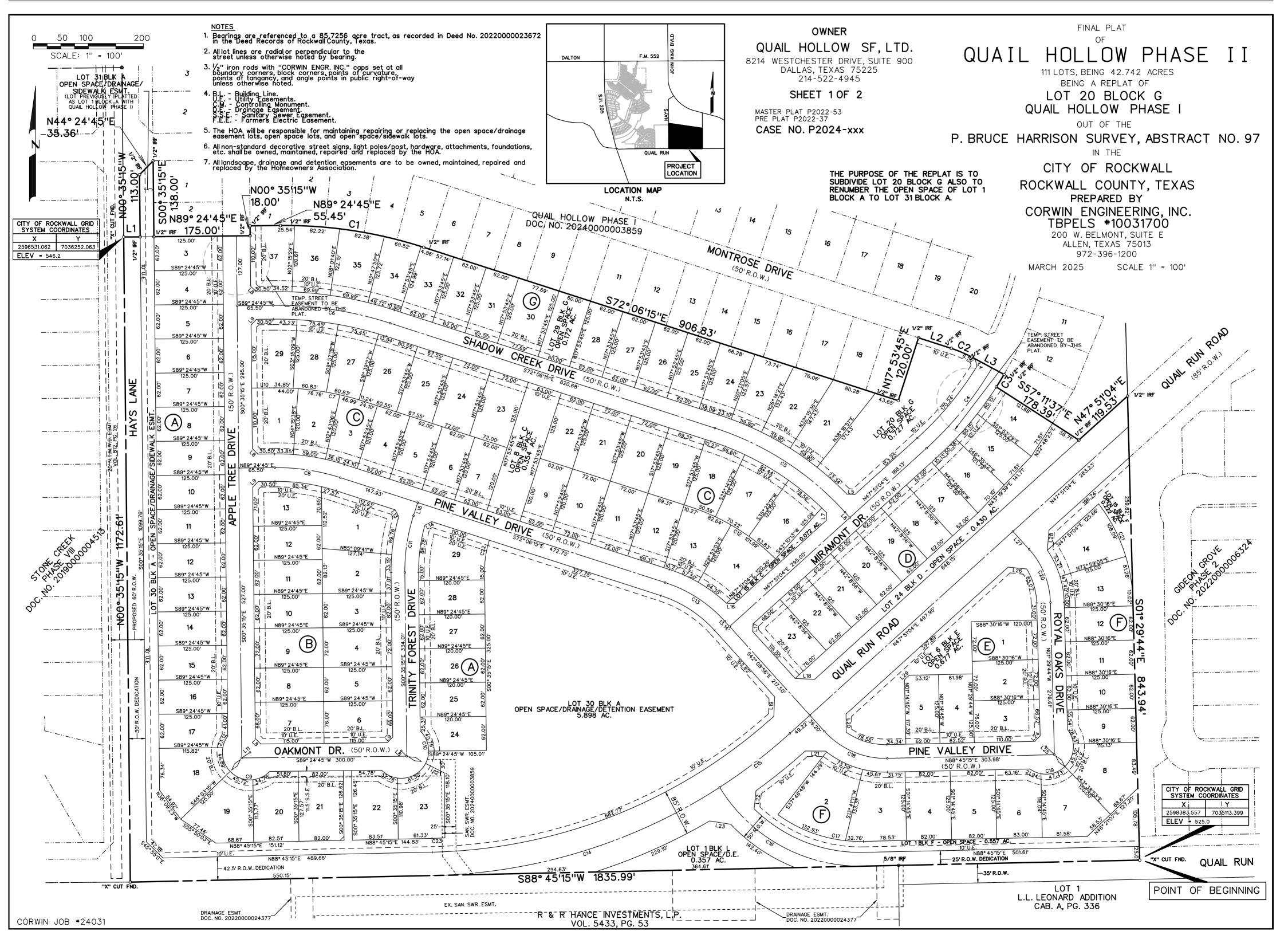




# City of Rockwall Planning & Zoning Department 385 S. Goliad Street

Planning & Zoning Department 385 S. Goliad Street Rockwall, Texas 75087 (P): (972) 771-7745 (W): www.rockwall.com The City of Rockwall GIS maps are continually under development and therefore subject to change without notice. While we endeavor to provide timely and accurate information, we make no guarantees. The City of Rockwall makes no warranty, express or implied, including warranties of merchantability and fitness for a particular purpose. Use of the information is the sole responsibility of the user.





OW, THEREFORE, KNOW ALL MEN BY THESE PRESENTS: STATE OF TEXAS

COUNTY OF ROCKWALL

I(we) the undersigned owner(s) of the land shown on this plat, and designated herein as the QUAL HOLLOW PHASE II subdivision to the City of Rockwall, Texas, and whose name is subscribed hereto, hereby dedicate to the use of the public forever all streets, alleys, parks, water courses, drains, easements and public places thereon shown on the purpose and consideration therein expressed. I (we) further certify that all other parties who have a mortgage or lien interest in the QUAL HOLLOW PHASE II subdivision have been notified and signed this plat.

I (we) understand and do hereby reserve the easement strips shown on this plat for the purposes stated and for the mutual use and accommodation of all utilities desiring to use or using same. I (we) also understand the following:

- 1. No buildings shall be constructed or placed upon, over, or across the utility easements as described herein.
- 2. Any public utility shall have the right to remove and keep removed all or part of any buildings, fences, trees, shrubs, or other growths or improvements which in any way endanger or interfere with construction, maintenance or efficiency of their respective system on any of these easement strips; and any public utility shall at all times have the right of ingress or egress to, from and upon the said easement strips for purpose of construction, reconstruction, inspecting, patrolling, maintaining, and either adding to or removing all or part of their respective system without the necessity of, at any time, procuring the permission of anyone.
- 3. The City of Rockwall will not be responsible for any claims of any nature resulting from or occasioned by the establishment of grade of streets in the subdivision.
- 4. The developer/property owner and subdivision engineer shall bear total responsibility for storm drain improvements.
- 5. The developer/property owner shall be responsible for the necessary facilities to provide drainage patterns and drainage controls such that properties within the drainage area are not adversely affected by storm drainage from the development.

6. No house dwelling unit, or other structure shall be constructed on any lot in this addition by the owner or any other person until the developer and/or owner has complied with all requirements of the Subdivision Regulations of the City of Rockwall regarding improvements with respect to the entire block on the street or streets on which property abuts, including the actual installation of streets with the required base and paving, curb and gutter, water and sewer, drainage structures, storm structures, storm sewers, and alleys, all according to the specifications of the City of Rockwall; or Until an escrow deposit, sufficient to pay for the cost of such improvements, as determined by the city's engineer and/or city administrator computed on a private commercial rate basis, has been made with the city secretary, accompanied by an agreement signed by the developer and/or owner, authorizing the city to make such improvements at prevailing private commercial rates, or have the same made by a contractor and pay for the same out of the escrow deposit, should the developer and/or owner fail or refuse to install the required improvements within the time stated in such written agreement, but in no case shall the City be obligated to make such improvements itself. Such deposit may be used by the owner and/or developer as progress payments as the work progresses in making such improvements by making certified requisitions to the city secretary, supported by evidence of work done; or until the developer and/or owner files a corporate surety bond with the city secretary in a sum equal to the cost of such improvements for the designated area, guaranteeing the installation thereof within the time stated in the bond, which time shall be fixed by the city council of the City of Rockwall.

I (we) further acknowledge that the dedications and/or exaction's made herein are proportional to the impact of the Subdivision upon the public services required in order that the development will comport with the present and future growth needs of the City; I (we), my (our) successors and assigns hereby waive any claim, damage, or cause of action that I (we) may have as a result of the dedication of exactions made herein.

QUAIL HOLLOW SF, LTD.
a Texas limited partnership
By: QUAIL HOLLOW SF GP Corporation,
a Texas corporation, its General Partner

BEARING

John Arnold

Director

STATE OF TEXAS COUNTY OF DALLAS

Before me, the undersigned authority, on this day personally appeared JOHN ARNOLD, known to me to be the person whose name is subscribed to the foregoing instrument, and acknowledged to me that he executed the same for the purpose and consideration therein stated. Given upon my hand and seal of office this\_\_\_\_\_\_ day of \_\_\_\_\_\_ 2025.

Notary Public in and for the State of Texas My Commission Expires:

DISTANCE

# LINE TABLE

LINE NO.

								THENCE, So
1. 2.	N 89°24'45" E S 72°06'15" E	30.00' 62.50'						said Gideon containing 4
3.	S 61°44′56″ E	66.60'	AUDVE TA	<b>-</b>				•
4.	N 15°19'00" W	13.78'	CURVE TAE	<u>SLE</u>				
5.	N 87°59'25" E	14.35'						
6.	N 42°08'56" W	13.14'	CLIDVE NO	DELTA	DADTHE	LENCTH	CHOBD	DEADING
7.	S 01°54′51″ W	13.92'	CURVE NO.	DELTA	RADIUS	<u>LENGTH</u>	CHORD	BEARING
8.	S 45°35′15″ E	14.14'	4	40000/00//	000 00/	064 57/	067 70/	CO4000/45//5
9.	S 44°24'45" W	14.14'	1.	18°29′00″	820.00′	264.53′	263.38′	S81°20′45″E
10.	S 89°24'45" W	40.50'	2.	10°21′35″ 02°21′04″	225.00′	40.68′	40.63′	S66°55′44″E
11.	N 55°43'21" E	18.03'	3.	17°18′27″	650.00′	26.67′	26.67	S31°37′51″W
12.	S 62°47′54″ E	38.18'	4.	29°57′19″	625.00′	188.80' 284.93'	188.08' 281.70'	S39°11'50"W N57°07'36"W
13.	S 27°30′38″ E	14.24'	5. 6.	18°29′00″	545.00' 670.00'	216.14	215.20'	N81°20′45″W
14.	N 62°24′51″ E	14.02'	7.	18°29'00"	520.00	167.75	167.02'	S81°20'45 W
15.	S 17°53′45″ W	25.00'	8.	18°29'00"	375.00'	120.97'	120.45	S81°20′45″E
16.	S 88°52′46″ E	14.59'	9.	172°26′34″	50.00'	150.48	99.78	S49°56′21″E
17.	S 02°51′04″ W	14.14'	10.	178°51′14″	50.00	158.08'	99.99'	N44°24′45″E
18.	S 87°08′56″ E	35.36'	11.	18°29′00″	325.00'	104.84	104.39	S08°39'15"W
19.	N 02°29'36" E	35.58'	12.	26° 46′ 57″	395.00	184.64	182.96	S58° 42′ 46″E
20.	S 01°03′01″ E	33.18'	13.	29°57′19″	250.00'	130.70'	129.22'	S57°07′36″E
21.	S 89°38′33″ E	37.00'	14.	31°40′18″	1000.00'	552.78	545.77	N72°55′05″E
22.	S 05°51'22" W	33.15'	15.	09°13′53″	1000.00'	161.12'	160.94	N52°28′00″E
23.	S 81°00′26″ E	38.85′	16.	59° 45′ 49″	300.00'	312.92'	298.93'	S61°21′51″E
24.	N 43°37′45″ E	14.11′	17.	37°13′38″	255.00'	165.68'	162.78	N72°37'56"W
25.	N 46°22′15″ W	21.26'	18.	49°05′49″	150.00'	128.54'	124.64'	S66°41′51″E
26.	S 84°29′46″ E	33.83′	19.	163°59′22″	50.00'	143.10'	99.03'	N43°37′45″E
27.	N 42°08′56″ W	44.02'	20.	40°39′12″	150.00'	106.43'	104.21'	S21°49′20″E
28.	S 04°36′08″ W	36.49'	21.	36°09′50″	300.00'	189.35'	186.23'	S19°34′39″E
			22.	18°29′00″	180.00'	58.07'	57.82'	N08°39'15"E
			23.	01°27′19″	932.50'	23.68'	23.68'	N88°01'35"E
			= -	· - · · ·				· · · · · · <del></del>

# LEGAL DESCRIPTION

BEING, a tract of land situated in the P. Bruce Harrison Survey, Abstract No. 97 in the City of Rockwall, Rockwall County, Texas, being all of Lot 20 Block G out of Quail Hollow Phase I, an addition to the City of Rockwall, as described in Clerks File No. 20240000003859 in the Plat Records of Rockwall County, Texas being more particularly described as follows:

BEGINNING, at an "X"cut found at the southeast corner of Lot 20 Block G and being the southwest corner of Gideon Grove Phase 2, an addition to the City of Rockwall, as described in Doc. No. 20220000006324 in said Plat Records and being in Quail Run Road (Variable R.O.W.), same being in the north line of L.L. Leonard Addition, an addition to the City of Rockwall, as described in Cab. A, Pg. 336 in said Plat Records;

THENCE, South 88° 45'15" West, along the south line of Lot 20 Block G and with said Quail Run Road and along the north line of said L.L. Leonard Addition, at 437.57, passing a 5/8 inch iron rod found with cap stamped "RPLS 3963", an continuing along said south line, for a total distance of 1835.99 feet, to an "X" cut found at the southwest corner of said Lot 20 Block G and being the southeast corner of Stone Creek Phase VIII, an addition to the City of Rockwall, an addition to the City of Rockwall, as described in Doc. No. 201900000004513 in said

THENCE, North 00° 35'15" West, along the west line of said Lot 20 Block G and the east line of said Stone Creek Phase VIII, for a distance of 1172.61 feet, to an "X" cut found at the northwest corner of said Lot 20 Block G;

THENCE, North 89° 24'45" West, departing said east and west lines and along the north line of said Lot 20 Block G, for a distance of 30.00 feet, to a 1/2 inch iron rod found in the east line Hays Lane (60' R.O.W.);

THENCE, North 00° 35'15" West, along the east line of said Hays Lane, for a distance of 113.00 feet, to a 1/2 inch iron rod found;

THENCE, North 44° 24'45" East, departing said Hays Lane, for a distance of 35.36 feet, to a 1/2 inch iron rod found in the south line of Montrose Drive (50' R.O.W.);

THENCE, South 00° 35'15" East, departing said south line, for a distance of 138.00 feet, to a 1/2 inch iron rod found at the southwest corner of Lot 2 Block A out of said Quail Hollow Phase Land being in the north line of said Lot 20 Block G;

THENCE, North 89° 24'45" East, along said north line, for a distance of 175.00 feet, to a 1/2 inch iron rod found:

THENCE, North 00° 35'15" West, along said north line, for a distance of 18.00 feet, to a 1/2 inch iron rod found;

THENCE, North 89° 24'45" East, continuing along said north line, for a distance of 55.45 feet, to a 1/2 inch iron rod found at the point of curvature of a curve to the right, having a radius of 820.00 feet, a central angle of 18° 29'00";

THENCE, continuing along said north line and with said curve to the left for an arc distance of 264.53 feet (Chord Bearing South 81° 20'45" East - 263.38 feet), to a 1/2 inch iron rod found at the point of tangency;

THENCE, South 72°06'15" East, continuing along said north line, for a distance of 906.83 feet, to a 1/2 inch iron rod found;

THENCE, North 17° 53'45" East, continuing along said north line, for a distance of 120.00 feet, to a 1/2 inch iron rod found;

THENCE, South 72°06'15" East, continuing along said north line, for a distance of 62.50 feet, to a 1/2 inch iron rod found at the point of curvature of a curve to the right, having a radius of 225.00 feet, a central angle 10°21'35";

THENCE, continuing along said north line and with said curve to the right for an arc distance of 40.68 feet (Chord Bearing South  $66^{\circ}55'44''$  East - 40.63 feet), to a 1/2 inch iron rod found at the point of tangency;

THENCE, South 61° 44'56" East, continuing along said north line, for a distance of 66.60 feet, to a 1/2 inch iron rod found on a non-tangent curve to the right, having a radius of 650.00 feet, a central angle of 02° 21'04";

THENCE, continuing along said north line and with said curve to the right for an arc distance of 26.67 feet (Chord Bearing South 31° 37'51" West - 26.67 feet), to a 1/2 inch iron rod found;

THENCE, South 57° 11'37" East, continuing along said north line, for a distance of 178.39 feet, to a 1/2 inch iron rod found;

THENCE, North 47° 51'04" East, continuing along said north line, for a distance of 119.53 feet, to a 1/2 inch iron rod found at the northeast corner of said Lot 20 Block G and being in the west line of said Gideon Grove Phase 2;

THENCE, South 01° 29'44" East, along the east line of Lot 20 Block G and the west line of said Gideon Grove Phase 2, for a distance of 843.94 feet, to the POINT OF BEGINNING and containing 42.742 acres of land.

Planning & Zoning Commission	Date	
		on to the City of Rockwall, Texas, was day of, 2025.
This approval shall be invalid unless Counrt Clerk of Rockwall, County, T approval.	the approved plat for such exas, within one hundred eigh	addition is recorded in the office of the nty (180) days from said date of final
WITNESS OUR HANDS, this	day of, 2025	j.
Mayor, City of Rockwall		 City Engineer

## SURVEYOR CERTIFICATE

Recommended for Final Approval:

I, WARREN L. CORWIN, do hereby certify that the plat shown hereon accurately represents the results of an on-the-ground survey made under my direction and supervision and all corners are as shown thereon and there are no encroachments, conflicts, protrusions or visible utilities on the ground except as shown and said plat has been prepared in accordance with the platting rules and regulations of the City Plan Commission of the City of Rockwall. Texas.

DATED the this \_\_\_\_\_day of \_\_\_\_\_, 2025.

WARREN L. CORWIN R.P.L.S. No. 4621

THE STATE OF TEXAS COUNTY OF COLLIN

BEFORE ME, the undersigned, a Notary Public in and for the State of Texas, on this day personally appeared WARREN L. CORWIN, known to me to be the person whose name is subscribed to the foregoing instrument and acknowledged to me that he executed the same in the capacity therein stated and for the purposes and considerations therein expressed.

WITNESS MY HAND AND SEAL OF OFFICE, this the day of \_\_\_\_\_\_, 2025.

Notary Public in and for the State o

FINAL PLAT

OF

# QUAIL HOLLOW PHASE II

111 LOTS, BEING 42.472 ACRES

BEING A REPLAT OF

LOT 20 BLOCK G QUAIL HOLLOW PHASE I

OUT OF THE

P. BRUCE HARRISON SURVEY, ABSTRACT NO. 97

CITY OF ROCKWALL ROCKWALL COUNTY, TEXAS

OWNER

QUAIL HOLLOW SF, LTD.

8214 WESTCHESTER DRIVE, SUITE 900 DALLAS, TEXAS 75225

214-522-4945 **PREPARED BY** 

CORWIN ENGINEERING, INC. TBPELS #10031700

200 W. BELMONT, SUITE E ALLEN, TEXAS 75013 972-396-1200

MARCH 2025

MASTER PLAT P2022-53 PRE PLAT P2022-37 CASE NO. P2024-XXX

SHEET 2 OF 2



# CITY OF ROCKWALL

# PLANNING AND ZONING COMMISSION CASE MEMO

# PLANNING AND ZONING DEPARTMENT

385 S. GOLIAD STREET • ROCKWALL, TX 75087

PHONE: (972) 771-7745 • EMAIL: PLANNING@ROCKWALL.COM

**TO:** Planning and Zoning Commission

**DATE:** April 29, 2025

**APPLICANT:** Meredith Joyce; *Michael Joyce Properties* 

CASE NUMBER: P2025-014; Final Plat for Phase 1 of the Peachtree Meadows Subdivision

# **SUMMARY**

Consider a request by Meredith Joyce of Michael Joyce Properties on behalf of John Vick of Qualico Development, Inc. for the approval of a <u>Final Plat</u> for the Peachtree Meadows Subdivision consisting of 147 single-family residential lots on a 45.95-acre tract of land identified as Tract 5 of the J. R. Johnson Survey, Abstract No. 128, City of Rockwall, Rockwall County, Texas, zoned Planned Development District 101 (PD-101) [Ordinance No. 23-11] for Single-Family 10 (SF-10) District land uses, generally located on the southside of Mims Road west of the intersection of Mims Road and National Drive, and take any action necessary.

# **PLAT INFORMATION**

- ☑ Purpose. The applicant is requesting the approval of a Final Plat for a 45.95-acre tract of land (i.e. Tract 5 of the J. R. Johnson Survey, Abstract No. 128) for the purpose of establishing Phase 1 of the Peachtree Meadows Subdivision, which will consist of 147 single-family residential lots and six (6) open space lots (i.e. Lots 1-6, Block A; Lots 7 & 8, Block B; Lots 8-11, Block C; Lots 11-15, Block E; Lots 15-25, Block G; Lots 1-21, Block H; Lots 1-39, Block I; Lots 1-28, Block J; Lots 1-21; Block K; Lots 1-12, Block L; Lots 1-4, Block M, Peachtree Meadows Phase 1 Subdivision). Staff should note that a final plat for Phase 1 of the Peachtree Meadows Subdivision was previously approved [Case No. P2024-001] on February 20, 2024; however, this plat was never filed and has since expired. Given this, the applicant submitted a new final plat request proposing to reduce the overall lot count by one (1) residential lot for the purpose of establishing a future connection to the adjacent Juniper Subdivision.
- ☑ <u>Background.</u> The subject property was annexed by the City Council on December 20, 1999 through the adoption of Ordinance No. 99-33. At the time of annexation, the subject property was zoned Agricultural (AG) District. On March 6, 2023, the City Council approved a zoning case [Case No. Z2023-003] that changed the zoning designation of the subject property from an Agricultural (AG) District to Planned Development District 101 (PD-101) [Ordinance No. 23-11] for Single-Family 10 (SF-10) District land uses. On July 17, 2023, the City Council approved a master plat [Case No. P2023-016] and a preliminary plat [Case No. P2023-017] that establish the phasing and preliminary lot layout for the residential subdivision. On November 6, 2023, the City Council approved an Alternative Tree Mitigation Settlement Agreement [Case No. MIS2023-016]. On February 13, 2024, the Planning and Zoning Commission approved a PD site plan [Case No. SP2024-001] for Phase 1 of the Peachtree Meadows Subdivision. On February 20, 2024, the City Council approved a final plat [Case No. P2024-001] for Phase 1 of the Peachtree Meadows Subdivision; however, this subdivision plat was not filed and expired on August 18, 2024 (i.e. 180-days after the approval of the subdivision plat).
- ☑ Parks Board. The subject property is located within Park District #14, which carries a Cash-in-Lieu of Land fee of \$351.96 per residential lot and a Pro-Rata Equipment Fee of \$300.77 per lot. On May 6, 2025, the Parks and Recreation Board reviewed the Final Plat and made a recommendation to assess the following fees:
  - (1) The property owner shall pay Pro-Rata Equipment fees of \$44,213.19 (i.e. \$300.77 x 147 Lots = \$44,213.19).
  - (2) The property owner shall pay Cash in Lieu of Land fees of \$51,738.12 (i.e. \$351.96 x 147 Lots = \$51,738.12).

- ☑ Conformance to the Subdivision Ordinance. The surveyor has completed the majority of the technical revisions requested by staff, and this plat -- conforming to the requirements for plats as stipulated by the Subdivision Ordinance in the Municipal Code of Ordinances -- is recommended for conditional approval pending the completion of final technical modifications, submittal requirements, and conformance to the items listed in the Conditions of Approval section of this case memo.
- ☑ <u>Conditions of Approval</u>. Conditional approval of this <u>Final Plat</u> by the City Council shall constitute approval subject to the conditions stipulated in the Conditions of Approval section below.

# **CONDITIONS OF APPROVAL**

If City Council chooses to approve of a <u>Final Plat</u> for Phase 1 of the Peachtree Meadows Subdivision, staff would propose the following conditions of approval:

- (1) All technical comments from City Staff (i.e. Engineering, Planning and Fire Department) shall be addressed prior to release of the civil engineering plans; and,
- (2) The development shall adhere to the Parks and Recreation Department's recommendations as outlined above in this case memo; and,
- (3) Any construction resulting from the approval of this <u>Final Plat</u> shall conform to the requirements set forth by the Unified Development Code (UDC), the International Building Code (IBC), the Rockwall Municipal Code of Ordinances, city adopted engineering and fire codes and with all other applicable regulatory requirements administered and/or enforced by the state and federal government.



NOTARY PUBLIC IN AND FOR THE STATE OF TEXAS

# **DEVELOPMENT APPLICATION**

City of Rockwall Planning and Zoning Department 385 S. Goliad Street Rockwall, Texas 75087 STAFF USE ONLY -

PLANNING & ZONING CASE NO.

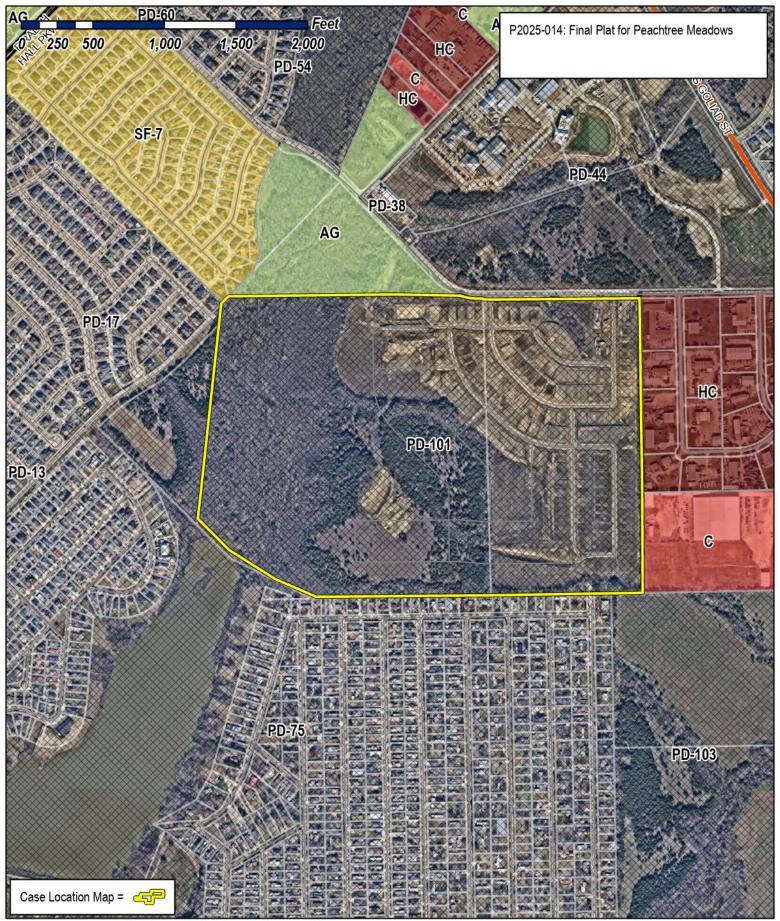
<u>NOTE:</u> THE APPLICATION IS NOT CONSIDERED ACCEPTED BY THE CITY UNTIL THE PLANNING DIRECTOR AND CITY ENGINEER HAVE SIGNED BELOW.

Notary ID 1344 10500

DIRECTOR OF PLANNING:

CITY ENGINEER:

DI EACE CHECK THE	APPROPRIATE BOX BELOW TO INDICATE T	UE TVOE OF DE	VELODIENT DEC	DIJECT ICELECT ONLY ONE BOY!
PLATTING APPLIC  MASTER PLAT ( PRELIMINARY F FINAL PLAT (\$300.0  REPLAT (\$300.0  AMENDING OR  PLAT REINSTAT  SITE PLAN APPLIC  SITE PLAN (\$250	ATION FEES: \$100.00 + \$15.00 ACRE) 1 PLAT (\$200.00 + \$15.00 ACRE) 1 00.00 + \$20.00 ACRE) 1 0 + \$20.00 ACRE) 1 MINOR PLAT (\$150.00) TEMENT REQUEST (\$100.00)		ZONING APPLIC  ZONING CHA  SPECIFIC US  PD DEVELOR  OTHER APPLIC  TREE REMO  VARIANCE R  NOIES:  IN DETERMINING TO  A \$1,000.00 FEE N  A \$1,000.00 FEE N	CATION FEES: ANGE (\$200.00 + \$15.00 ACRE) * SE PERMIT (\$200.00 + \$15.00 ACRE) * PMENT PLANS (\$200.00 + \$15.00 ACRE) * ATION FEES:
PROPERTY INFO	PRMATION [PLEASE PRINT]			
ADDRESS				
SUBDIVISION	A0219 G Wells, Tract 3, Acre	s 90.5 (Pt o	of 140.5 AC T	FR) LOT BLOCK
	Southwest of Intersection N			
CURRENT ZONING	AN AND PLATTING INFORMATION	JN (PLEASE PR		Single Family
PROPOSED ZONING			PROPOSED USE	
ACREAGE	140.494 LOTS	(CURRENT)	147	LOTS [PROPOSED]
REGARD TO ITS	PLATS: BY CHECKING THIS BOX YOU ACKNOW APPROVAL PROCESS, AND FAILURE TO ADDRE ENIAL OF YOUR CASE.	OWLEDGE THAT SS ANY OF STAF	DUE TO THE PASS FF'S COMMENTS BY	AGE OF <u>HB3167</u> THE CITY NO LONGER HAS FLEXIBILITY WITH THE DATE PROVIDED ON THE DEVELOPMENT CALENDAR WILL
OWNER/APPLICA	ANT/AGENT INFORMATION [PLEAS	SE PRINT/CHECK	THE PRIMARY CON	TACTIORIGINAL SIGNATURES ARE REQUIRED
☐ OWNER	Qualico Developments (US)	, Inc.	APPLICANT	Michael Joyce Properties
CONTACT PERSON	John Vick	CO	NTACT PERSON	Meredith Joyce
ADDRESS	14400 The Lakes Blvd		ADDRESS	767 Justin Road
CITY, STATE & ZIP	Austin, TX 78660	CI	TY, STATE & ZIP	Rockwall, TX 75087
PHONE	469-769-6150		PHONE	512-694-6394
E-MAIL	John.Vick@qualico.com		E-MAIL	meredith@michaeljoyceproperties.com
NOTARY VERIFIC BEFORE ME, THE UNDER STATED THE INFORMATI	CATION [REQUIRED] RSIGNED AUTHORITY, ON THIS DAY PERSONAL! ON ON THIS APPLICATION TO BE TRUE AND CE	Y APPEARED RTIFIED THE FOL	John \	lick OWNER THE UNDERSIGNED, WHO
\$ 3,109.88 INFORMATION CONTAINE	, TO COVER THE COST OF THIS APP 20.2 \( BY SIGNING THIS APPLICA	LICATION HAS BE ITION, I AGREE TH THE CITY IS ALS	EN PAID TO THE CIT HAT THE CITY OF RO O AUTHORIZED AND	DCKWALL (I.E. "CITY") IS AUTHORIZED AND PERMITTED TO PROVIDE  D PERMITTED TO REPRODUCE ANY COPYRIGHTED INFORMATION
GIVEN UNDER MY HAND	AND SEAL OF OFFICE ON THIS THE THE DAY	OF April	2025	SONDRA DOSIER MEEKS

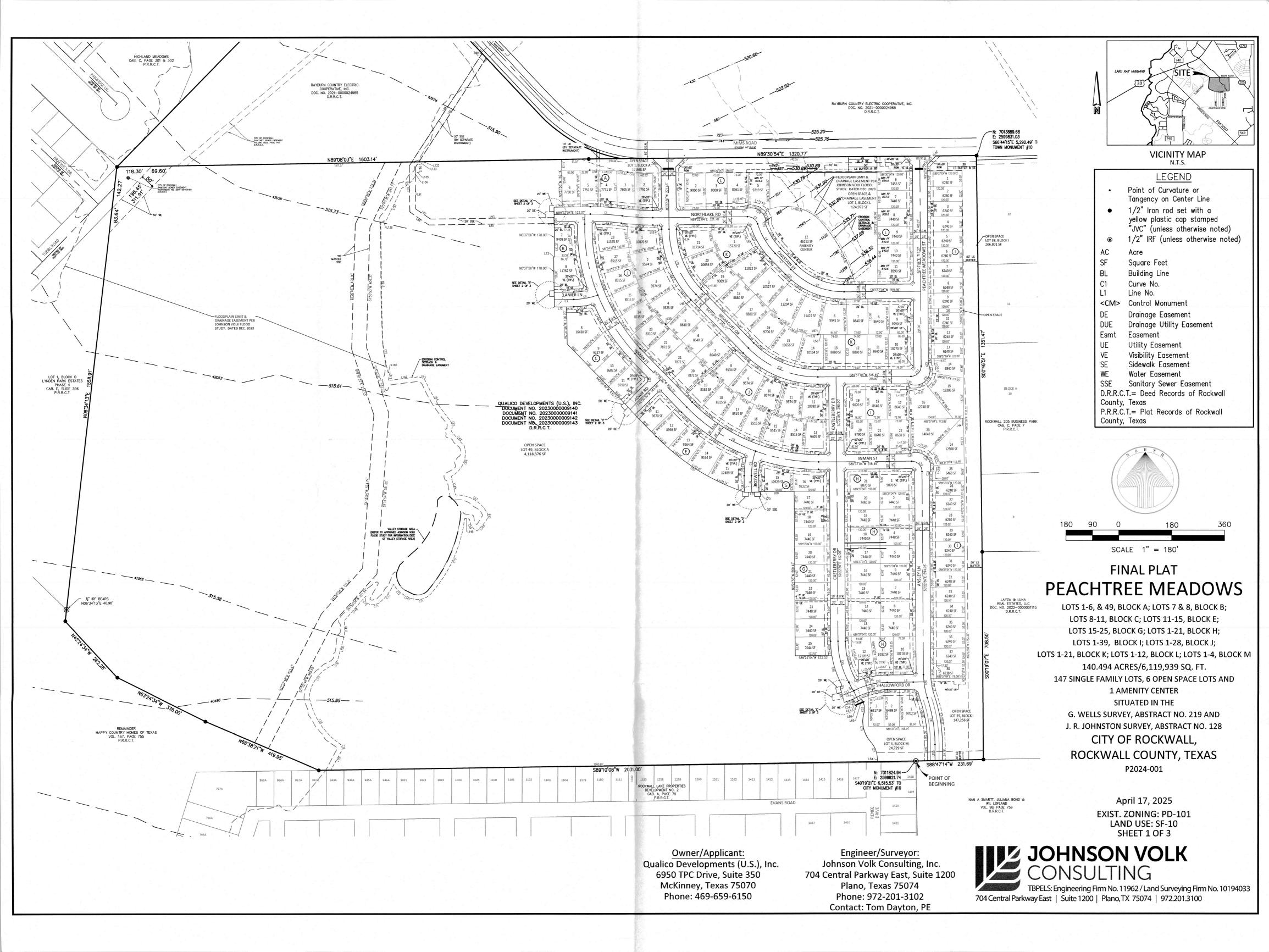




# City of Rockwall Planning & Zoning Department 385 S. Goliad Street

Planning & Zoning Department 385 S. Goliad Street Rockwall, Texas 75087 (P): (972) 771-7745 (W): www.rockwall.com The City of Rockwall GIS maps are continually under development and therefore subject to change without notice. While we endeavor to provide timely and accurate information, we make no guarantees. The City of Rockwall makes no warranty, express or implied, including warranties of merchantability and fitness for a particular purpose. Use of the information is the sole responsibility of the user.





# LEGAL DESCRIPTION:

BEING a 140.494 acre tract of land situated in the Glover Wells Survey, Abstract Number 219 and the John R. Johnston Survey, Abstract Number 128 of Rockwall County, Texas, being that tract of land conveyed to The Estate of Evelyn B. Lofland according to the document filed of record in Volume 86, Page 558, Deed Records Rockwall County, Texas and VICMAR I, LTD. according to the document filed of record in Volume 2016, Page 200, Deed Records Rockwall County, Texas (D.R.R.C.T.) and being more particularly described as follows:

BEGINNING at a 1" iron pipe found in the south line of said VICMAR I tract, same being the common northeast corner of that tract of land conveyed to Happy Country Homes of Texas, according to the document filed of record in Volume 157, Page 755 (D.R.R.C.T.) and being the common northwest corner of that tract of land conveyed to Nan A. Smartt, Juliana Bond and W.I. Lofland according to the document filed

THENCE S 89° 10' 08" W with the south line of said VICMAR I tract, same being the common north line of said Happy Country Homes tract, for a distance of 2031.00 feet to a 1/2" iron rod with yellow plastic cap

THENCE leaving said common line, continuing with the south line of said VICMAR I tract the following three (3)

N 66° 38' 21" W, a distance of 419.95 feet to a 1/2" iron rod with yellow plastic cap stamped "JVC" set

N 63° 24' 34" W, a distance of 335.00 feet to a point for corner of this tract, located within the limits

N 42° 24' 34" W, a distance of 262.28 feet to a 1/2" iron rod with yellow plastic cap stamped "JVC" set

THENCE N 06° 34′ 13″ E, passing at a distance of 40.96 feet a 1/2″ iron rod found for the southeast corner of Lot 1, Block D, Lynden Park Estates, Phase 4, an addition to the City of Rockwall according to the plat filed of record in Cabinet E, Slide 396 Plat Records Rockwall County, Texas (P.R.R.C.T.), continuing with the east line of said Lynden Park Estates, Phase 4 for a distance of 1558.91 feet to a 1/2" iron rod with yellow plastic cap stamped "JVC" set for the northeast corner of said Lynden Park Estates, same being the southeast corner of Highland Meadows, an addition to the City of Rockwall according to the plat filed of record in Cabinet C, Page 301/302 (P.R.R.C.T.), also being the southwest corner of that tract of land conveyed to Rayburn Country Electric Cooperative, Inc. according to the document filed of record in Document Number 20210000024965 (D.R.R.C.T.) and being the common northwest corner of this tract;

THENCE N 89° 08' 03" E with the south line of said Rayburn Country Electric Cooperative, Inc. tract, same being common with the north line of this tract, a distance of 1603.14 feet to a 1/2" iron rod with yellow plastic cap stamped "JVC" set for a common corner of said tract and this tract, from which a found 60—D Nail found for a reference to said corner bears S 31° 40' 24" E, 0.71 feet, also from said corner, a 5/8" iron rod found for reference to said corner bears S 43° 21' 16" E, 28.37 feet;

THENCE N 89° 30' 54" E, continuing with said common line, for a distance of 1320.77 feet to a 1/2" iron rod with yellow plastic cap stamped "JVC" set for the northeast corner of this tract, from which a 3/8" iron rod

THENCE S 00° 46' 51" E, leaving said common line, with the west line of Rockwall 205 Business Park, an addition to the City of Rockwall, according to the plat filed of record in Cabinet C, Page 7 (P.R.R.C.T.) for a distance of 1351.47 feet to a 1/2" iron rod found for the southwest corner of said addition, the northwest corner of that tract of land conveyed to Layza & Luna Real Estate, LLC according to the document filed of record in Document Number 20220000001115 (D.R.R.C.T.) and common corner of this tract;

THENCE S 00° 19' 07" E with the west line of said Layza & Luna Real Estate, LLC tract, for a distance of 708.50 feet to a 1/2" iron rod with yellow plastic cap stamped "JVC" set in the north line of the above—mentioned Nan A. Smartt, Juliana Bond and W.I. Lofland tract, for the southwest corner of said Layza & Luna Real Estate, LLC tract and common southeast corner of this tract;

THENCE S 88° 47' 14" W, with said north line, a distance of 231.69 feet to the POINT OF BEGINNING and

# **GENERAL NOTES:**

- 1. SUBDIVIDERS STATEMENT: SELLING A PORTION OF THIS ADDITION BY MEETS AND BOUNDS IS UNLAWFUL AND A VIOLATION OF THE SUBDIVISION ORDINANCE OF THE CITY OF ROCKWALL AND CHAPTER 212, MUNICIPAL REGULATION OF SUBDIVISIONS AND PROPERTY DEVELOPMENT, OF THE TEXAS LOCAL GOVERNMENT CODE, AND SHALL BE SUBJECT TO THE CITY OF ROCKWALL WITHHOLDING UTILITIES
- 2. PUBLIC IMPROVEMENT STATEMENT: IT SHALL BE THE POLICY OF THE CITY OF ROCKWALL TO WITHHOLD ISSUING BUILDINGS PERMITS UNTIL ALL STREETS, WATER, SEWER AND STORM DRAINAGE SYSTEMS HAVE BEEN ACCEPTED BY THE CITY. THE APPROVAL OF A SUBDIVISION PLAT BY THE CITY OF ROCKWALL DOES NOT CONSTITUTE ANY REPRESENTATION, ASSURANCE OR GUARANTEE THAT ANY BUILDING WITHIN SUCH SUBDIVISION PLAT SHALL BE APPROVED, AUTHORIZED, OR PERMIT ISSUE, NOR SHALL SUCH APPROVAL CONSTITUTE ANY REPRESENTATION, ASSURANCE OR GUARANTEE BY THE CITY OF ROCKWALL OF THE ADEQUACY AND AVAILABILITY FOR WATER AND SANITARY SEWER FOR PERSONAL USE AND FIRE PROTECTION WITHIN SUCH SUBDIVISION PLAT, AS REQUIRED UNDER THE
- 3. DRAINAGE AND DETENTION EASEMENTS: THE PROPERTY OWNER SHALL BE RESPONSIBLE FOR MAINTAINING, REPAIRING, AND REPLACING AND SHALL BEAR SOLE LIABILITY OF ALL SYSTEMS WITHIN THE DRAINAGE AND DETENTION EASEMENTS.
- 4. ALL FIRE LANES WILL BE CONSTRUCTED, MAINTAINED, REPAIRED AND REPLACED BY THE PROPERTY OWNER. FIRE LANES SHALL BE CONSTRUCTED IN ACCORDANCE WITH THE APPROVED CIVIL ENGINEERING PLANS FOR BOTH ON-SITE AND OFF-SITE FIRE LANE
- 5. STREET APPURTENANCES: ALL DECORATIVE SIGNAGE, POSTS, OR LIGHTS INSTALLED IN PUBLIC RIGHT-OF-WAY SHALL BE INSTALLED,

# OWNER'S CERTIFICATION:

NOW THEREFORE, KNOW ALL MEN BY THESE PRESENTS:

STATE OF TEXAS COUNTY OF \_\_\_\_\_ §

Signature

I (we) the undersigned owner(s) of the land shown on this plat, and designated herein as the PEACHTREE MEADOWS subdivision to the City of Rockwall, Texas, and whose name is subscribed hereto, hereby dedicate to the use of the public forever any streets, alleys, parks, water courses, drains, easements and public places thereon shown on the purpose and consideration therein expressed. I (we) further certify that all other parties who have a mortgage or lien interest in the PEACHTREE MEADOWS subdivision have been notified and signed this plat. I (we) understand and do hereby reserve the easement strips shown on this plat for the purposes stated and for the mutual use and accommodation of all utilities desiring to use or using same.

- 1. No buildings shall be constructed or placed upon, over, or across the utility easements as described herein. 2. Any public utility shall have the right to remove and keep removed all or part of any buildings, fences, trees, shrubs, or other growths or improvements which in any way endanger or interfere with construction, maintenance or efficiency of their respective system on any of these easement strips; and any public utility shall at all times have the right of ingress or egress to, from and upon the said easement strips utility snall at all times have the right of ingress or egress to, from and upon the said easement strip for purpose of construction, reconstruction, inspecting, patrolling, maintaining, and either adding to or removing all or part of there respective system without the necessity of, at any time, procuring the
- 3. The City of Rockwall will not be responsible for any claims of any nature resulting from or occasioned by
- The developer and subdivision engineer shall bear total responsibility for storm drain improvements. 5. The developer shall be responsible for the necessary facilities to provide drainage patterns and drainage controls such that properties within the drainage area are not adversely affected by storm drainage from
- 6. No house dwelling unit, or other structure shall be constructed on any lot in this addition by the owner or any other person until the developer and/or owner has complied with all requirements of the Subdivision Regulations of the City of Rockwall regarding improvements with respect to the entire block on the street or streets on which property abuts, including the actual installation of streets with the required base and paving, curb and gutter, water and sewer, drainage structures, storm sewers, and alleys all according to

Until an escrow deposit, sufficient to pay for the cost of such improvements, as determined by the city's engineer and/or city administrator, computed on a private commercial rate basis, has been made with the city secretary, accompanied by an agreement signed by the developer and/or owner, authorizing the city to make such improvements at prevailing private commercial rates, or have the same made by a contractor and pay the same out of the escrow deposit, should the developer and/or owner fail to refuse to install the required improvements within the time stated in such written agreement, but in no case shall the City be obligated to make such improvements itself. Such deposit may be used by the owner and/or developer as progress payments as the work progresses in making such improvements by making certified requisitions to the city

Until the developer and/or owner files a corporate surety bond with the city secretary in a sum equal to the cost of such improvements for the designated area, guaranteeing the installation thereof within the time stated in the bond, which shall be fixed by the city council of the City of Rockwall.

I (we) further acknowledge that the dedications and/or exactions made herein are proportional to the impact of the Subdivision upon the public services required in order that the development will comport with the present and future growth needs of the City; I (we), my (our) successors and assigns hereby waive any claim, damage, or cause of action that I (we) may have as a result of the dedication of exactions made herein.

Name			
Title			
STATE OF TEXAS § COUNTY OF §			
BEFORE ME, the undersigned authority, or DEVELOPMENTS (U.S), INC., known to me instrument and acknowledged to me that stated.	n this day personally appeare to be the person whose nar he executed the same for	ed me is subscribed to the fo the purpose and considera	_ of QUALICO pregoing tion therein
Given under my hand and seal of office, t	this day of	, 2025.	
Notary public in and for the State of Texa	My Commission	Expires	
Signature		4 ,	
Name			
Title			

Owner/Applicant: Qualico Developments (U.S.), Inc. 6950 TPC Drive, Suite 350 McKinney, Texas 75070 Phone: 469-659-6150

Engineer/Surveyor: Johnson Volk Consulting, Inc. 704 Central Parkway East, Suite 1200 Plano, Texas 75074 Phone: 972-201-3102 Contact: Tom Davton, PE

SURVEYOR'S CERTIFICATE:

NOW, THEREFORE KNOW ALL MEN BY THESE PRESENTS:

THAT I, Ryan S. Reynolds, do hereby certify that I prepared this plat from an actual and accurate survey of the land, and that the corner monuments shown thereon were properly placed under my personal supervision.

RYAN S. REYNOLDS, R.P.L.S.

Texas Registered Professional Land Surveyor No. 6385.

# APPROVED:

I hereby certify that the above and forgoing Final Plat being an addition to the City of Rockwall, Texas, was approved by the City Council of the City of Rockwall on \_\_\_ day of

MAYOR OF THE CITY OF ROCKWALL

PLANNING AND ZONING COMMISSION CHAIRMAN

CITY SECRETARY

CITY ENGINEER

# FINAL PLAT PEACHTREE MEADOWS

LOTS 1-6, & 49, BLOCK A; LOTS 7 & 8, BLOCK B; LOTS 8-11, BLOCK C; LOTS 11-15, BLOCK E; LOTS 15-25, BLOCK G; LOTS 1-21, BLOCK H; LOTS 1-39, BLOCK I; LOTS 1-28, BLOCK J; LOTS 1-21, BLOCK K; LOTS 1-12, BLOCK L; LOTS 1-4, BLOCK M 140.494 ACRES/6,119,939 SQ. FT. 147 SINGLE FAMILY LOTS, 6 OPEN SPACE LOTS AND

1 AMENITY CENTER SITUATED IN THE G. WELLS SURVEY, ABSTRACT NO. 219 AND

J. R. JOHNSTON SURVEY, ABSTRACT NO. 128 CITY OF ROCKWALL,

ROCKWALL COUNTY, TEXAS P2024-001

> April 17, 2025 EXIST. ZONING: PD-101 LAND USE: SF-10 SHEET 3 OF 3



	Line	Table			Line	Table
Line	Length	Direction		Line	Length	Direction
L1	76.12	N43° 59' 40"W		L32	13.43	N59° 20' 04"E
L2	34.00	S01° 17' 33"W		L33	15.27	S27° 12' 21"E
L3	65.40	N89° 22' 04"E		L34	14.14	N88° 59' 40"W
L4	56.47	N00° 22' 56"W		L35	14.14	S01° 00' 20"W
L5	70.49	N28* 31' 41"W		L36	15.39	S63° 57' 28"E
L6	125.22	N89° 37' 04"E		L37	15.11	N30° 45' 11"E
L7	14.35	N44° 45' 59"W		L38	15.06	S00° 22' 56"E
L8	14.28	S45° 44' 30"W		L39	15.06	S00° 22' 56"E
L9	20.00	N89° 22' 04"E		L40	23.00	S00° 22' 56"E
L10	14.14	S44° 22' 04"W		L41	20.80	S00° 22' 56"E
L11	14.14	S45* 37' 56"E	u <sup>ll</sup>	L42	14.64	S00° 37' 56"E
L12	20.00	S89° 22' 04"W		L43	28.93	S54° 36' 39"W
L13	14.14	S44° 22' 04"W		L44	10.14	N89° 37' 04"E
L14	4.64	N00° 37' 56"W	×	L46	3.76	S43° 59′ 40″E
L15	4.64	S00° 37' 56"E		L47	20.49	S89° 37' 04"V
L16	14.14	S45° 37' 56"E	\$80	L48	22.62	S43° 59' 40"E
L17	20.00	N89° 22' 04"E		L49	17.58	S43° 59' 40"E
L18	15.97	S53* 37' 04"E		L50	20.92	N43° 59' 40"\
L19	14.14	S44* 37' 04"W		L51	23.14	S43° 59' 40"
L20	14.14	S45° 22' 56"E		L52	16.53	S00° 22' 56"
L21	14.14	S44° 37' 04"W	ii.	L53	21.96	N89° 37' 04"
L22	14.14	S44* 37' 04"W		L54	23.14	S43° 59' 40"
L23	14.14	S45° 22' 56"E	,	L55	3.76	S43° 59' 40"
L24	14.14	S45° 22' 56"E	12 12	L56	4.88	S43° 59' 40"
L25	14.14	S44° 37' 04"W		L57	5.57	N89° 37' 04"
L26	14.14	S45° 22' 56"E		L58	14.92	N89° 37' 04"
L27	14.14	S44° 37' 04"W		L59	17.15	S43° 59' 40"
L28	14.14	S45° 22' 56"E		L60	42.48	S45° 33' 31"
L29	14.14	S44° 37' 04"W	1	L61	42.37	S44° 26' 29"\
L30	15.06	S70° 28' 23"E		L62	42.39	N45° 26' 01"\
L31	12.86	S21° 27' 06"W		L63	42.46	S44° 33' 59"

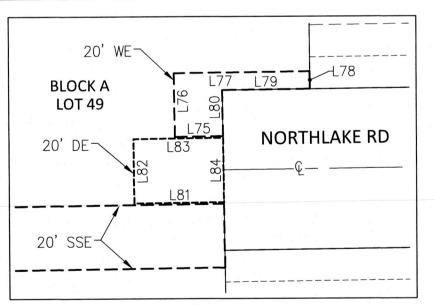
L64							
L64		Line	Table			Line	Table
Less	Line	Length	Direction		Line	Length	Direction
L66         25.00         S61* 28* 19*W         L99         15.00         N89* 22* 04*E           L67         6.01         N28* 31* 41*W         L100         20.00         S00* 37* 56*E           L68         50.00         N17* 17* 24*W         L101         20.00         N43* 59* 40*W           L69         120.00         S89* 37* 04*W         L102         15.00         S46* 00* 20*W           L71         50.00         S89* 37* 04*W         L103         20.00         S43* 59* 40*E           L72         40.10         S89* 22* 04*W         L105         20.00         S43* 59* 40*E           L73         3.20         N89* 22* 04*E         L106         26.30         N46* 00* 20*E           L74         27.18         N89* 22* 04*E         L107         20.00         N43* 59* 40*W           L75         15.00         S89* 22* 04*W         L108         26.30         N46* 00* 20*W           L77         42.18         N89* 22* 04*W         L109         14.50         S89* 37* 04*W           L80         14.50         S00* 37* 56*E         L111         16.97         S00* 22* 56*W           L81         27.93         N89* 22* 04*W         L1114         20.00         N89* 37* 04*W      <	L64	10.02	N00° 49' 52"W	1	L97	15.00	S89° 22' 04"W
L67       6.01       N28' 31' 41"W       L100       20.00       S00' 37' 56"E         L68       50.00       N17' 17' 24"W       L101       20.00       N43' 59' 40"W         L69       120.00       S89' 37' 04"W       L102       15.00       S46' 00' 20"W         L70       1.41       S00' 22' 56"E       L103       20.00       S43' 59' 40"E         L71       50.00       S89' 37' 04"W       L104       15.00       N46' 00' 20"E         L72       40.10       S89' 22' 04"E       L106       26.30       N46' 00' 20"E         L73       3.20       N89' 22' 04"E       L106       26.30       N46' 00' 20"E         L74       27.18       N89' 22' 04"E       L107       20.00       N43' 59' 40"W         L76       20.00       N00' 37' 56"E       L1107       20.00       N43' 59' 40"W         L77       42.18       N89' 22' 04"E       L1109       14.50       S89' 37' 04"W         L79       27.18       S89' 22' 04"W       L111       16.97       S00' 22' 56"E         L80       14.50       S00' 37' 56"E       L111       16.97       S00' 22' 56"E         L81       27.93       N89' 22' 04"W       L116       5.50       S89' 37' 0	L65	3.99	N28° 31' 41"W		L98	20.00	N00° 37' 56"W
L68       50.00       N17' 17' 24"W         L69       120.00       S89' 37' 04"W         L70       1.41       S00' 22' 56"E         L71       50.00       S89' 37' 04"W         L72       40.10       S89' 22' 04"E         L73       3.20       N89' 22' 04"E         L74       27.18       N89' 22' 04"E         L75       15.00       S89' 22' 04"E         L76       20.00       N00' 37' 56"W         L77       42.18       N89' 22' 04"E         L78       5.50       S00' 37' 56"E         L79       27.18       S89' 22' 04"W         L80       14.50       S00' 37' 56"E         L81       27.93       S89' 22' 04"W         L82       20.00       N00' 37' 56"E         L81       27.93       N89' 22' 04"W         L82       20.00       N00' 37' 56"E         L83       27.93       N89' 22' 04"W         L84       20.00       S00' 37' 56"E         L85       425.42       S89' 22' 04"W         L86       77.67       N55' 20' 07"W         L86       77.67       N55' 20' 07"W         L88       455.52       N32' 57' 40"E	L66	25.00	S61° 28' 19"W		L99	15.00	N89° 22' 04"E
L102	L67	6.01	N28° 31' 41"W		L100	20.00	S00° 37' 56"E
L103	L68	50.00	N17° 17' 24"W		L101	20.00	N43° 59' 40"W
L71   50.00   S89° 37′ 04″W   L72   40.10   S89° 22′ 04″E   L105   20.00   S43° 59′ 40″E   L106   26.30   N46° 00′ 20″E   L107   20.00   N43° 59′ 40″E   L108   26.30   S46° 00′ 20″E   L108   26.30   S46° 00′ 20″E   L107   20.00   N43° 59′ 40″E   L108   26.30   S46° 00′ 20″E   L108   26.30   S46° 00′ 20″E   L109   14.50   S89° 37′ 04″W   L108   26.30   S46° 00′ 20″E   L109   14.50   S89° 37′ 04″W   L109   14.50   S89° 37′ 04″W   L110   5.84   N70° 40′ 35″W   L110   5.84   N70° 40′ 35″W   L110   5.84   N70° 40′ 35″W   L111   16.97   S00° 22′ 56″E   L111   16.97   S00° 22′ 56″E   L111   16.97   S00° 22′ 56″E   L112   20.00   N89° 37′ 04″W   L114   20.00   N89° 37′ 04″W   L115   16.41   N00° 22′ 56″W   L116   5.50   S89° 37′ 04″W   L118   14.50   S89° 37′ 04″W   L119   15.00   S00° 22′ 56″E   L110   14.50   N17° 17′ 24″W   L120   14.50   N17° 17′ 24″W   L121   20.00   S13° 32′ 42″E   L122   7.11   N21° 27′ 06″E   L122   7.11   N21° 27′ 06″E   L123   20.18   S17° 17′ 24″W   L123   20.18   S17° 17′ 24″W   L124   35.17   S80° 24′ 51″W   L125   20.00   N09° 35′ 09″W   L126   32.47   N80° 24′ 51″E   L126   32.4	L69	120.00	S89° 37' 04"W		L102	15.00	S46° 00' 20"W
L72       40.10       S89* 22' 04"E         L73       3.20       N89* 22' 04"E         L74       27.18       N89* 22' 04"E         L75       15.00       S89* 22' 04"W         L76       20.00       N00* 37' 56"W         L77       42.18       N89* 22' 04"E         L78       5.50       S00* 37' 56"E         L79       27.18       S89* 22' 04"W         L80       14.50       S00* 37' 56"E         L81       27.93       S89* 22' 04"W         L82       20.00       N00* 37' 56"W         L83       27.93       N89* 22' 04"E         L84       20.00       S00* 37' 56"E         L84       20.00       S00* 37' 56"E         L85       425.42       S89* 22' 04"E         L84       20.00       S00* 37' 56"E         L85       425.42       S89* 22' 04"W         L86       77.67       N55* 20' 07"W         L87       157.65       N00* 37' 56"W         L88       455.52       N32* 57' 40"E         L89       20.61       S43* 04' 39"E         L90       444.51       S32* 57' 40"W         L91       141.27       S00* 37' 56"E <t< td=""><td>L70</td><td>1.41</td><td>S00° 22' 56"E</td><td>u <sup>st</sup></td><td>L103</td><td>20.00</td><td>S43° 59' 40"E</td></t<>	L70	1.41	S00° 22' 56"E	u <sup>st</sup>	L103	20.00	S43° 59' 40"E
L73   3.20   N89° 22′ 04″E   L106   26.30   N46° 00′ 20″E	L71	50.00	S89° 37' 04"W	0 70	L104	15.00	N46° 00' 20"E
L74       27.18       N89° 22° 04″E         L75       15.00       S89° 22° 04″W         L76       20.00       N00° 37′ 56″W         L77       42.18       N89° 22° 04″E         L78       5.50       S00° 37′ 56″E         L79       27.18       S89° 22° 04″W         L80       14.50       S00° 37′ 56″E         L81       27.93       S89° 22° 04″W         L82       20.00       N00° 37′ 56″W         L83       27.93       N89° 22′ 04″E         L84       20.00       S00° 37′ 56″E         L85       425.42       S89° 22′ 04″W         L86       77.67       N55° 20′ 07″W         L87       157.65       N00° 37′ 56″W         L88       455.52       N32° 57′ 40″E         L89       20.61       S43° 04′ 39″E         L90       444.51       S32° 57′ 40″W         L91       141.27       S00° 37′ 56″E         L92       60.96       S55° 20′ 07″E         L93       419.06       N89° 22′ 04″E	L72	40.10	S89° 22' 04"W	8 8	L105	20.00	S43° 59′ 40″E
L75       15.00       S89* 22' 04"W       L108       26.30       S46* 00' 20"W         L76       20.00       N00* 37' 56"W       L109       14.50       S89* 37' 04"W         L77       42.18       N89* 22' 04"E       L110       5.84       N70* 40' 35"W         L79       27.18       S89* 22' 04"W       L112       20.00       N89* 37' 04"E         L80       14.50       S00* 37' 56"E       L111       16.97       S00* 22' 56"W         L81       27.93       S89* 22' 04"W       L114       20.00       N89* 37' 04"E         L82       20.00       N00* 37' 56"W       L115       16.41       N00* 22' 56"W         L83       27.93       N89* 22' 04"E       L116       5.50       S89* 37' 04"W         L84       20.00       S00* 37' 56"E       L117       1.41       S00* 22' 56"W         L84       20.00       S00* 37' 56"E       L117       1.41       S00* 22' 56"W         L85       425.42       S89* 22' 04"W       L118       14.50       S89* 37' 04"W         L86       77.67       N55* 20' 07"W       L119       15.00       S00* 22' 56"E         L89       20.61       S43* 04' 39"E       L121       20.00       S13* 32' 42"	L73	3.20	N89° 22' 04"E		L106	26.30	N46° 00' 20"E
L76       20.00       N00° 37′ 56″W         L77       42.18       N89° 22′ 04″E         L78       5.50       S00° 37′ 56″E         L79       27.18       S89° 22′ 04″W         L80       14.50       S00° 37′ 56″E         L81       27.93       S89° 22′ 04″W         L82       20.00       N00° 37′ 56″W         L83       27.93       N89° 22′ 04″E         L84       20.00       S00° 37′ 56″E         L85       425.42       S89° 22′ 04″W         L86       77.67       N55° 20′ 07″W         L87       157.65       N00° 37′ 56″W         L88       455.52       N32° 57′ 40″E         L89       20.61       S43° 04′ 39″E         L90       444.51       S32° 57′ 40″W         L91       141.27       S00° 37′ 56″E         L92       60.96       S55° 20′ 07″E         L93       419.06       N89° 22′ 04″E	L74	27.18	N89° 22' 04"E	8 9	L107	20.00	N43° 59' 40"W
L77       42.18       N89* 22' 04"E       L110       5.84       N70* 40' 35"W         L78       5.50       S00* 37' 56"E       L111       16.97       S00* 22' 56"E         L79       27.18       S89* 22' 04"W       L112       20.00       N89* 37' 04"E         L80       14.50       S00* 37' 56"E       L113       15.00       N00* 22' 56"W         L81       27.93       S89* 22' 04"W       L114       20.00       N89* 37' 04"E         L82       20.00       N00* 37' 56"E       L115       16.41       N00* 22' 56"W         L83       27.93       N89* 22' 04"E       L116       5.50       S89* 37' 04"W         L84       20.00       S00* 37' 56"E       L117       1.41       S00* 22' 56"E         L85       425.42       S89* 22' 04"W       L118       14.50       S89* 37' 04"W         L86       77.67       N55* 20' 07"W       L119       15.00       S00* 22' 56"E         L87       157.65       N00* 37' 56"W       L120       14.50       N17* 17' 24"W         L88       455.52       N32* 57' 40"W       L122       7.11       N21* 27' 06"E         L90       444.51       S32* 57' 40"W       L123       20.18       S17* 17' 2	L75	15.00	S89° 22' 04"W	u e	L108	26.30	S46° 00' 20"W
L78       5.50       S00° 37′ 56″E       L111       16.97       S00° 22′ 56″E         L79       27.18       S89° 22′ 04″W       L112       20.00       N89° 37′ 04″E         L80       14.50       S00° 37′ 56″E       L113       15.00       N00° 22′ 56″W         L81       27.93       S89° 22′ 04″W       L114       20.00       N89° 37′ 04″E         L82       20.00       N00° 37′ 56″W       L115       16.41       N00° 22′ 56″W         L83       27.93       N89° 22′ 04″E       L116       5.50       S89° 37′ 04″W         L84       20.00       S00° 37′ 56″E       L117       1.41       S00° 22′ 56″E         L85       425.42       S89° 22′ 04″W       L118       14.50       S89° 37′ 04″W         L86       77.67       N55° 20′ 07″W       L119       15.00       S00° 22′ 56″E         L87       157.65       N00° 37′ 56″W       L120       14.50       N17° 17′ 24″W         L88       455.52       N32° 57′ 40″E       L121       20.00       S13° 32′ 42″E         L90       444.51       S32° 57′ 40″W       L123       20.18       S17° 17′ 24″E         L91       141.27       S00° 37′ 56″E       L124       35.17       S80° 24	L76	20.00	N00° 37' 56"W		L109	14.50	S89° 37' 04"W
L79       27.18       S89* 22' 04"W         L80       14.50       S00* 37' 56"E         L81       27.93       S89* 22' 04"W         L82       20.00       N00* 37' 56"W         L83       27.93       N89* 22' 04"E         L84       20.00       S00* 37' 56"E         L85       425.42       S89* 22' 04"W         L86       77.67       N55* 20' 07"W         L87       157.65       N00* 37' 56"W         L88       455.52       N32* 57' 40"E         L89       20.61       S43* 04' 39"E         L90       444.51       S32* 57' 40"W         L91       141.27       S00* 37' 56"E         L92       60.96       S55* 20' 07"E         L93       419.06       N89* 22' 04"E	L77	42.18	N89° 22' 04"E		L110	5.84	N70° 40' 35"W
L80       14.50       S00° 37′ 56″E         L81       27.93       S89° 22′ 04″W         L82       20.00       N00° 37′ 56″W         L83       27.93       N89° 22′ 04″E         L84       20.00       S00° 37′ 56″E         L85       425.42       S89° 22′ 04″W         L86       77.67       N55° 20′ 07″W         L87       157.65       N00° 37′ 56″W         L88       455.52       N32° 57′ 40″E         L89       20.61       S43° 04′ 39″E         L90       444.51       S32° 57′ 40″W         L91       141.27       S00° 37′ 56″E         L92       60.96       S55° 20′ 07″E         L93       419.06       N89° 22′ 04″E	L78	5.50	S00° 37' 56"E		L111	16.97	S00° 22' 56"E
L81       27.93       S89* 22' 04"W         L82       20.00       N00* 37' 56"W         L83       27.93       N89* 22' 04"E         L84       20.00       S00* 37' 56"E         L85       425.42       S89* 22' 04"W         L86       77.67       N55* 20' 07"W         L87       157.65       N00* 37' 56"W         L88       455.52       N32* 57' 40"E         L89       20.61       S43* 04' 39"E         L90       444.51       S32* 57' 40"W         L91       141.27       S00* 37' 56"E         L92       60.96       S55* 20' 07"E         L93       419.06       N89* 22' 04"E	L79	27.18	S89° 22' 04"W		L112	20.00	N89° 37' 04"E
L82       20.00       N00° 37′ 56″W         L83       27.93       N89° 22′ 04″E         L84       20.00       S00° 37′ 56″E         L85       425.42       S89° 22′ 04″W         L86       77.67       N55° 20′ 07″W         L87       157.65       N00° 37′ 56″W         L88       455.52       N32° 57′ 40″E         L89       20.61       S43° 04′ 39″E         L90       444.51       S32° 57′ 40″W         L91       141.27       S00° 37′ 56″E         L92       60.96       S55° 20′ 07″E         L93       419.06       N89° 22′ 04″E	L80	14.50	S00° 37' 56"E		L113	15.00	N00° 22' 56"W
L83       27.93       N89° 22′ 04″E         L84       20.00       S00° 37′ 56″E         L85       425.42       S89° 22′ 04″W         L86       77.67       N55° 20′ 07″W         L87       157.65       N00° 37′ 56″W         L88       455.52       N32° 57′ 40″E         L89       20.61       S43° 04′ 39″E         L90       444.51       S32° 57′ 40″W         L91       141.27       S00° 37′ 56″E         L92       60.96       S55° 20′ 07″E         L93       419.06       N89° 22′ 04″E	L81	27.93	S89° 22' 04"W		L114	20.00	N89° 37' 04"E
L84       20.00       S00° 37′ 56″E         L85       425.42       S89° 22′ 04″W         L86       77.67       N55° 20′ 07″W         L87       157.65       N00° 37′ 56″W         L88       455.52       N32° 57′ 40″E         L89       20.61       S43° 04′ 39″E         L90       444.51       S32° 57′ 40″W         L91       141.27       S00° 37′ 56″E         L92       60.96       S55° 20′ 07″E         L93       419.06       N89° 22′ 04″E	L82	20.00	N00° 37' 56"W	11	L115	16.41	N00° 22' 56"W
L85       425.42       S89* 22' 04"W       L118       14.50       S89* 37' 04"W         L86       77.67       N55* 20' 07"W       L119       15.00       S00* 22' 56"E         L87       157.65       N00* 37' 56"W       L120       14.50       N17* 17' 24"W         L88       455.52       N32* 57' 40"E       L121       20.00       S13* 32' 42"E         L89       20.61       S43* 04' 39"E       L122       7.11       N21* 27' 06"E         L90       444.51       S32* 57' 40"W       L123       20.18       S17* 17' 24"E         L91       141.27       S00* 37' 56"E       L124       35.17       S80* 24' 51"W         L92       60.96       S55* 20' 07"E       L125       20.00       N09* 35' 09"W         L93       419.06       N89* 22' 04"E       L126       32.47       N80* 24' 51"E	L83	27.93	N89° 22' 04"E		L116	5.50	S89° 37' 04"W
L86       77.67       N55° 20' 07"W       L119       15.00       S00° 22' 56"E         L87       157.65       N00° 37' 56"W       L120       14.50       N17° 17' 24"W         L88       455.52       N32° 57' 40"E       L121       20.00       S13° 32' 42"E         L89       20.61       S43° 04' 39"E       L122       7.11       N21° 27' 06"E         L90       444.51       S32° 57' 40"W       L123       20.18       S17° 17' 24"E         L91       141.27       S00° 37' 56"E       L124       35.17       S80° 24' 51"W         L92       60.96       S55° 20' 07"E       L125       20.00       N09° 35' 09"W         L93       419.06       N89° 22' 04"E       L126       32.47       N80° 24' 51"E	L84	20.00	S00° 37' 56"E		L117	1.41	S00° 22' 56"E
L87       157.65       N00° 37′ 56″W       L120       14.50       N17° 17′ 24″W         L88       455.52       N32° 57′ 40″E       L121       20.00       S13° 32′ 42″E         L89       20.61       S43° 04′ 39″E       L122       7.11       N21° 27′ 06″E         L90       444.51       S32° 57′ 40″W       L123       20.18       S17° 17′ 24″E         L91       141.27       S00° 37′ 56″E       L124       35.17       S80° 24′ 51″W         L92       60.96       S55° 20′ 07″E       L125       20.00       N09° 35′ 09″W         L93       419.06       N89° 22′ 04″E       L126       32.47       N80° 24′ 51″E	L85	425.42	S89° 22' 04"W		L118	14.50	S89° 37' 04"W
L88       455.52       N32* 57' 40"E       L121       20.00       S13* 32' 42"E         L89       20.61       S43* 04' 39"E       L122       7.11       N21* 27' 06"E         L90       444.51       S32* 57' 40"W       L123       20.18       S17* 17' 24"E         L91       141.27       S00* 37' 56"E       L124       35.17       S80* 24' 51"W         L92       60.96       S55* 20' 07"E       L125       20.00       N09* 35' 09"W         L93       419.06       N89* 22' 04"E       L126       32.47       N80* 24' 51"E	L86	77.67	N55° 20' 07"W	2.7	L119	15.00	S00° 22' 56"E
L89       20.61       \$43.04' 39"E       \$122       7.11       \$12.27' 06"E         L90       444.51       \$32.57' 40"W       \$123       20.18       \$17.17' 24"E         L91       141.27       \$00.37' 56"E       \$124       35.17       \$80.24' 51"W         L92       60.96       \$55.20' 07"E       \$125       20.00       \$109.35' 09"W         L93       419.06       \$126       32.47       \$126       \$126       \$126	L87	157.65	N00° 37' 56"W		L120	14.50	N17° 17' 24"W
L90       444.51       S32* 57' 40"W       L123       20.18       S17* 17' 24"E         L91       141.27       S00* 37' 56"E       L124       35.17       S80* 24' 51"W         L92       60.96       S55* 20' 07"E       L125       20.00       N09* 35' 09"W         L93       419.06       N89* 22' 04"E       L126       32.47       N80* 24' 51"E	L88	455.52	N32° 57' 40"E	,	L121	20.00	S13° 32' 42"E
L91       141.27       S00° 37′ 56″E       L124       35.17       S80° 24′ 51″V         L92       60.96       S55° 20′ 07″E       L125       20.00       N09° 35′ 09″V         L93       419.06       N89° 22′ 04″E       L126       32.47       N80° 24′ 51″E	L89	20.61	S43° 04' 39"E		L122	7.11	N21° 27' 06"E
L92       60.96       S55* 20' 07"E       L125       20.00       N09* 35' 09"V         L93       419.06       N89* 22' 04"E       L126       32.47       N80* 24' 51"E	L90	444.51	S32° 57′ 40″W		L123	20.18	S17° 17' 24"E
L93 419.06 N89° 22' 04"E L126 32.47 N80° 24' 51"E	L91	141.27	S00° 37' 56"E		L124	35.17	S80° 24′ 51″W
	L92	60.96	S55° 20' 07"E		L125	20.00	N09° 35' 09"V
L94 20.00 S00° 37′ 56″E L127 6.43 S24° 13′ 16″E	L93	419.06	N89° 22' 04"E		L126	32.47	N80° 24' 51"E
	L94	20.00	S00° 37' 56"E		L127	6.43	S24° 13' 16"E

Line Table							
Line	Length	Direction					
L128	12.41	S00° 37' 56"E					
L129	20.00	N89° 22' 04"E					
L130	8.23	S00° 37′ 56″E					
L131	3.28	S24° 13′ 16″E					
L132	3.33	S01° 08' 38"W					
L133	20.60	S71° 38' 13"W					
L134	25.67	S02° 40' 47"E					
L135	13.88	S89° 22' 04"W					
L136	12.51	S00° 37′ 56″E					
L137	123.48	S25° 24' 57"W					
L138	18.07	S89° 22' 04"W					
L139	367.86	S00° 37' 56"E					
L140	6.32	N75* 31' 46"E					
L141	28.73	S11° 59' 01"W					
L142	97.92	N83° 13' 10"E					
L143	67.86	S41° 21' 16"E					
L144	65.46	S12* 26' 30"E					
L145	41.77	S41° 41' 24"W					
L146	16.74	N83° 56' 13"W					
L147	24.57	N64° 34' 51"W					
L148	110.72	S41° 30' 26"W					
L149	48.80	S00° 37' 56"E					
L150	83.43	S15* 22' 09"W					
L151	73.95	S28° 48' 35"W					
L155	55.35	N00° 06' 25"E					

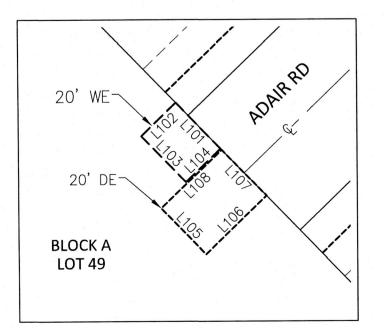
	Curve Table						
Curve #	Length	Radius	Delta	Chord Length	Chord Bearing		
C1	107.91	775.00	7*58'39"	107.82	N86° 38' 36"W		
C2	107.91	775.00	7*58'39"	107.82	S86° 38' 36"E		
C3	44.91	35.00	73*31'21"	41.89	N53° 52' 15"W		
C4	117.31	250.00	26 <b>°</b> 53'05"	116.23	S30° 33' 08"E		
C5	202.40	250.00	46°23'15"	196.92	S67° 11' 18"E		
C6	82.86	250.00	18*59'27"	82.48	N79° 52' 21"E		
C7	486.10	615.00	45 <b>°</b> 17'13"	473.54	S21° 21' 04"E		
С8	497.91	615.00	46*23'15"	484.43	S67° 11' 18"E		
С9	85.13	250.00	19*30'36"	84.72	S09° 22' 22"W		
C10	54.98	35.00	90°00'00"	49.50	N45° 22' 56"W		
C12	116.77	250.00	26°45'44"	115.71	S76° 14' 12"W		
C13	43.00	250.00	9*51'16"	42.95	N67° 46' 58"E		
C14	147.37	300.00	28*08'46"	145.90	S14° 27' 18"E		
C15	245.97	325.00	43°21'45"	240.14	S22* 18' 48"E		
C16	263.13	325.00	46*23'15"	256.00	S67° 11' 18"E		
C17	54.98	35.00	90°00'00"	49.50	N44° 37' 04"E		
C18	29.12	800.00	2*05'09"	29.12	N89° 35' 21"W		
C19	20.07	800.00	1°26'15"	20.07	N83° 22' 24"W		
C20	21.61	800.00	1°32'52"	21.61	S83° 25' 43"E		
C21	4.11	10.00	23*33'23"	4.08	N77° 35' 23"E		
C22	13.38	50.00	15*20'06"	13.34	S73° 28' 44"W		
C23	4.64	10.00	26°34'16"	4.60	S07° 09' 53"E		
C24	55.38	50.00	63 <b>°</b> 27 <b>'</b> 52"	52.59	N67° 07' 17"W		
C25	26.57	275.00	5*32'10"	26.56	S46° 45' 45"E		
C26	4.11	10.00	23*33'23"	4.08	S12° 09' 37"E		
C27	28.78	50.00	32*58'26"	28.38	N07° 27' 06"W		
C28	37.14	50.00	42°33'45"	36.29	N30° 19' 00"E		

Curve	0				
#	Length	Radius	Delta	Chord Length	Chord Bearing
C29	53.74	50.00	61°34'35"	51.19	N82° 23' 10"E
C30	4.11	10.00	23*33'23"	4.08	N78° 36' 14"W
C31	37.14	50.00	42*33'45"	36.29	N30° 19' 00"E
C32	4.11	10.00	23*33'23"	4.08	N77° 50' 23"E
C33	1.07	50.00	1"13'22"	1.07	S66° 40' 22"W
C34	24.27	50.00	27°48'37"	24.03	N09° 16' 09"E
C35	4.11	10.00	23*33'23"	4.08	S11° 23' 46"W
C36	37.14	50.00	42*33'45"	36.29	N25° 55' 02"W
C44	16.49	275.00	3*26'09"	16.49	S64° 34′ 25″W
C45	7.08	180.00	275'18"	7.08	S42° 52' 02"E
C46	28.39	470.00	3*27'39"	28.39	S45° 43' 30"E
C47	28.39	470.00	3°27'39"	28.39	S45° 43' 30"E
C48	30.97	180.00	9*51'27"	30.93	S48° 55' 24"E
C49	24.92	625.00	217'04"	24.92	S83° 47′ 49″E
C50	29.12	925.00	1*48'14"	29.12	N89° 43′ 49″W
C51	63.06	87.51	41"17'02"	61.70	N21° 28' 29"W
C52	103.50	105.19	56 <b>°</b> 22'36"	99.37	N13° 22' 00"W
C53	47.35	62.50	43*24'15"	46.22	N06° 49' 33"W
C54	8.06	20.50	22 <b>°</b> 30'57"	8.00	N39° 47' 09"W
C55	30.81	276.35	6*23'16"	30.79	S69° 30' 30"W
C56	106.60	325.00	18 <b>*</b> 47 <b>'</b> 33"	106.12	N18° 15' 09"W
C57	356.84	760.00	26 <b>°</b> 54'07"	353.57	N57° 26' 44"W
C58	15.65	239.50	3*44'41"	15.65	N74° 34' 57"E
C59	18.80	219.50	4*54'22"	18.79	N74° 00' 06"E
C60	20.03	276.35	4*09'11"	20.03	S68° 43' 04"W
C61	63.90	98.80	37*03'09"	62.79	S47° 57' 20"W
C62	150.95	625.00	13*50'18"	150.59	S07° 33' 05"E

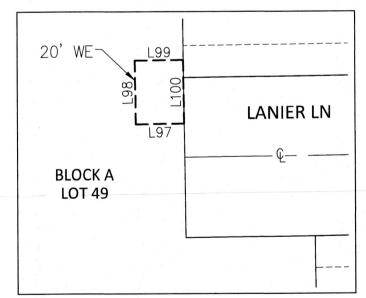
		C	urve Tal	ole	2 **
Curve #	Length	Radius	Delta	Chord Length	Chord Bearing
C63	37.88	30.00	72°20'43"	35.41	S60° 36' 29"E
C64	150.15	570.97	15*04'01"	149.71	S31° 58' 08"E
C65	43.03	39.22	62*52'11"	40.91	S08° 04' 53"E
C66	121.28	89.01	78 <b>°</b> 03'52"	112.11	S23° 45' 17"W
C67	124.39	118.45	60°10'11"	118.75	S61° 57' 49"E
C68	38.52	30.00	73*34'08"	35.93	S04° 54' 20"W
C69	50.24	48.24	59*39'39"	48.00	N32° 39' 12"W
C70	284.75	472.73	34*30'45"	280.46	S24° 07' 21"W
C71	77.53	60.00	74°02'25"	72.25	S78° 23' 56"W
C72	50.07	86.82	33°02'34"	49.38	N43° 00' 04"W
C73	78.16	192.55	2315'28"	77.63	S36* 56' 23"W
C74	39.38	43.94	51*20'35"	38.07	S81° 34' 04"W
C75	33.54	19.83	96*56'09"	29.68	N19° 21' 49"W
C76	35.14	40.00	50°20'10"	34.02	S40° 32' 14"W
C77	137.41	131.64	59*48'22"	131.26	S35* 48' 08"W
C78	194.04	248.11	44*48'33"	189.13	S33° 15' 11"E
C79	29.48	20.00	84*28'03"	26.89	S13° 25' 26"E
C80	52.67	250.00	12*04'19"	52.58	S06° 25' 05"E
C81	162.26	500.00	18*35'37"	161.55	N09° 11' 23"W



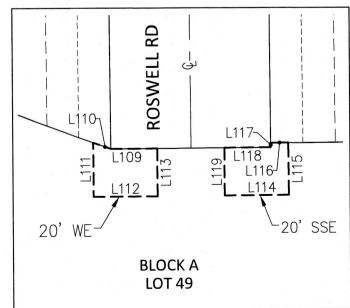




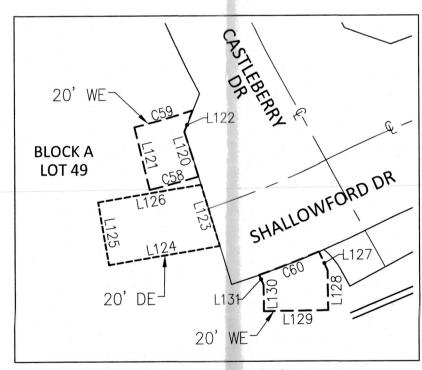
DETAIL 'C' SCALE: 1"=30'



**DETAIL 'B'** SCALE: 1"=30'



DETAIL 'D' SCALE: 1"=30'



**DETAIL 'E'** SCALE: 1"=30'

Owner/Applicant:

6950 TPC Drive, Suite 350

McKinney, Texas 75070

Phone: 469-659-6150

Qualico Developments (U.S.), Inc.

# **GENERAL NOTES:**

- 1. OPEN SPACE LOTS AND DRAINAGE AND DETENTION SHALL BE MAINTAINED, REPAIRED AND REPLACED
- 2. THE PROPOSED SUBDIVISION WILL BE SERVED BY WATER, WASTEWATER, ROADWAY & DRAINAGE AS FOLLOWS:
- 2.1. WATER CONNECTIONS TO EXISTING WATER LINE AT MIMS ROAD
- 2.2. WASTEWATER CONNECTION TO EXISTING
- WASTEWATER LINE AT MIMS ROAD 2.3. ROADWAY - CONNECTIONS TO EXISTING
- DRAINAGE DRAINAGE TO DETENTION PONDS
- ROADWAYS MIMS ROAD & RENEE DRIVE

# FINAL PLAT PEACHTREE MEADOWS

LOTS 1-6, & 49, BLOCK A; LOTS 7 & 8, BLOCK B; LOTS 8-11, BLOCK C; LOTS 11-15, BLOCK E; LOTS 15-25, BLOCK G; LOTS 1-21, BLOCK H; LOTS 1-39, BLOCK I; LOTS 1-28, BLOCK J; LOTS 1-21, BLOCK K; LOTS 1-12, BLOCK L; LOTS 1-4, BLOCK M 140.494 ACRES/6,119,939 SQ. FT. 147 SINGLE FAMILY LOTS, 6 OPEN SPACE LOTS AND

**1 AMENITY CENTER** SITUATED IN THE G. WELLS SURVEY, ABSTRACT NO. 219 AND

J. R. JOHNSTON SURVEY, ABSTRACT NO. 128 CITY OF ROCKWALL,

**ROCKWALL COUNTY, TEXAS** 

P2024-001

April 17, 2025 EXIST. ZONING: PD-101 LAND USE: SF-10 SHEET 2 OF 3

Engineer/Surveyor: Johnson Volk Consulting, Inc. 704 Central Parkway East, Suite 1200 Plano, Texas 75074



TBPELS: Engineering Firm No. 11962 / Land Surveying Firm No. 10194033 Phone: 972-201-3102 704 Central Parkway East | Suite 1200 | Plano, TX 75074 | 972.201.3100 Contact: Tom Dayton, PE



# CITY OF ROCKWALL

# PLANNING AND ZONING COMMISSION MEMORANDUM

# PLANNING AND ZONING DEPARTMENT

385 S. GOLIAD STREET • ROCKWALL, TX 75087

PHONE: (972) 771-7745 • EMAIL: PLANNING@ROCKWALL.COM

TO: Planning and Zoning Commission

**FROM:** Bethany Ross, *Planner* 

**DATE:** May 13, 2025

SUBJECT: SP2025-015; PD Site Plan for the Quail Hollow Subdivision Phase II

The applicant, Chase Finch of Corwin Engineering -- on behalf of John Arnold of Skorburg Company --, is requesting the approval of a <u>Site Plan</u> for Phase II of the Quail Hollow Subdivision. The subject property is a 42.742-acre tract of land (*i.e. Lot 20, Block G, Quail Hollow, Phase 1 Addition*) generally located at the northwest corner of the intersection of E. Quail Run Road and Hays Road. Concurrently with this <u>Site Plan</u>, the applicant has submitted a <u>Final Plat [Case No. P2025-012]</u> for Phase II of the subdivision.

The subject property is zoned Planned Development District 97 (PD-97) [Ordinance No. 22-44] for Single-Family 10 (SF-10) District land uses. Based on this Planned Development District, the proposed subdivision will consist of three (3) lot types (i.e. [Type A Lots] 150, 62' x 120' lots; [Type B Lots] 74, 72' x 120' lots; [Type C Lots] 26, 82' x 125' lots and be subject to the following density and dimensional requirements:

LOT TYPE (SEE CO	ONCEPT PLAN) ► A	В	С
MINIMUM LOT WIDTH (1)	62'	72'	82'
MINIMUM LOT DEPTH	120'	120'	125'
MINIMUM LOT AREA (SF)	7,440 SF	8,640 SF	10,250 SF
MINIMUM FRONT YARD SETBACK (2), (5) & (6)	20'	20'	20'
MINIMUM SIDE YARD SETBACK	6'	6'	6'
MINIMUM SIDE YARD SETBACK (ADJACENT TO A S	(TREET) (2), (5) &(7) 20'	20'	20'
MINIMUM LENGTH OF DRIVEWAY PAVEMENT	20'	20'	20'
MAXIMUM HEIGHT (3)	36'	36'	36'
MINIMUM REAR YARD SETBACK (4)	10'	10'	10'
MINIMUM AREA/DWELLING UNIT (SF) [AIR-CONDITI	ONED SPACEJ 2,200 SF	2,200 SF	2,800 SF
MAXIMUM LOT COVERAGE	65%	65%	65%

# **GENERAL NOTES:**

- 1: Lots fronting onto curvilinear streets, cul-de-sacs and eyebrows may have the front lot width reduced by 20% as measured at the front property line provided that the lot width will be met at the *Front Yard Building Setback*. Additionally, the lot depth on lots fronting onto curvilinear streets, cul-de-sacs and eyebrows may be reduced by up to ten (10) percent, but shall meet the minimum lot size for each lot type referenced in *Table 1*.
- 2: The location of the Front Yard Building Setback as measured from the front property line.
- 3: The Maximum Height shall be measured to the eave or top plate (whichever is greater) of the single-family home.
- 4: The location of the Rear Yard Building Setback as measured from the rear property line.
- 5: Sunrooms, porches, stoops, bay windows, balconies, masonry clad chimneys, eaves and similar architectural features may encroach beyond the *Front Yard Building Setback* and *Side Yard Building Setback* by up to five (5) feet for any property. A sunroom is an enclosed room no more than 15-feet in width that has glass on at least 50% of each of the encroaching faces.
- 6: J-Swing or Traditional Swing Garages are permitted to encroach into the front yard building setback a minimum of five (5) feet.
- 7: All Corner Lots that back to a lot that fronts onto the same street that the Corner Lot sides to (i.e. A Keystone Lot), shall have a setback that is equal to the front setback of the fronting lot. In addition, no solid fence shall be situated within this setback.

In accordance with the PD Site Plan requirements outlined within the PD Ordinance [Ordinance No. 22-44] the applicant has submitted a site plan, landscape plan, and hardscape plan. The proposed Site Plan appears to conform to all requirements stipulated by Ordinance No. 22-44. The Hardscape Plan shows the required entry monumentation signage, sidewalks, and trails. Since the request generally conforms to the requirements of Planned Development District 97 (PD-97) [Ordinance No.

22-44] and the Unified Development Code (UDC), this case is being placed on the consent agenda Zoning Commission have any questions concerning the applicant's request, staff and the applicant of 13, 2025 Planning and Zoning Commission meeting.	a. Should the Planning and will be available at the <u>May</u>



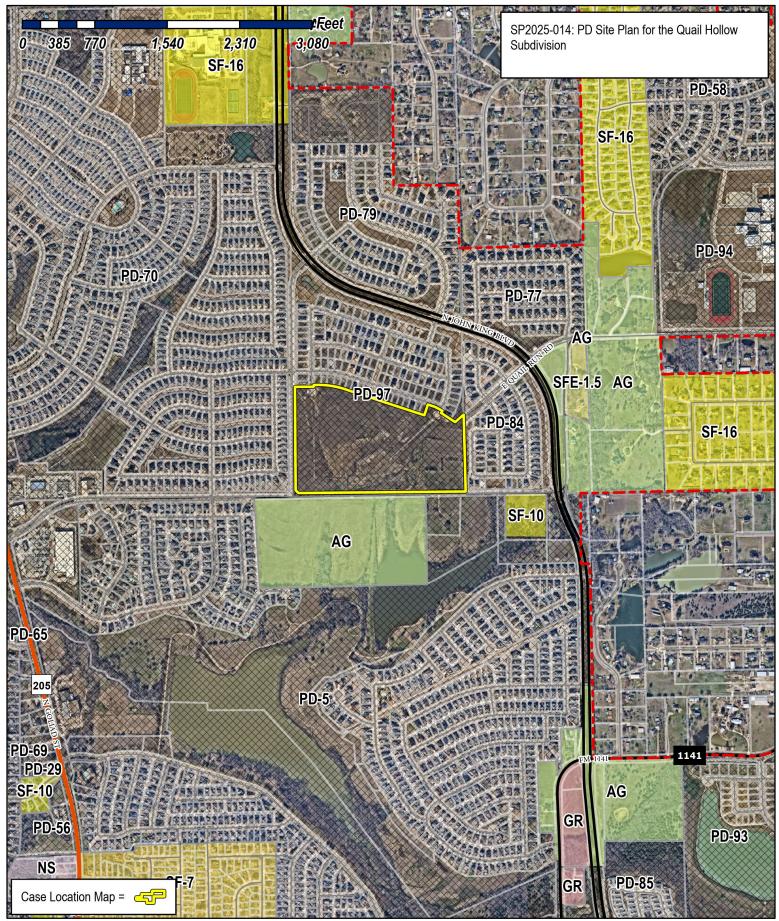
NOTARY PUBLIC IN AND FOR THE STATE OF TEXAS

# **DEVELOPMENT APPLICATION**

City of Rockwall Planning and Zoning Department 385 S. Goliad Street Rockwall, Texas 75087

PLANNING & ZONING CASE NO.
<u>NOTE:</u> THE APPLICATION IS NOT CONSIDERED ACCEPTED BY THE CITY UNTIL THE PLANNING DIRECTOR AND CITY ENGINEER HAVE SIGNED BELOW.
DIRECTOR OF PLANNING:
CITY ENGINEER:

	Nockwall, Texas 75007	СПҮ	CITY ENGINEER:		
PLEASE CHECK THE	APPROPRIATE BOX BELOW TO INDICATE THE TYPE C	OF DEVELOPMENT RE	QUEST [SELECT ONLY ONE BOX	]:	
☐ PRELIMINARY ☐ FINAL PLAT (\$3 ☐ REPLAT (\$300.) ☐ AMENDING OR ☐ PLAT REINSTA  SITE PLAN APPLI ☑ SITE PLAN (\$25	(\$100.00 + \$15.00 ACRE) 1 PLAT (\$200.00 + \$15.00 ACRE) 1 300.00 + \$20.00 ACRE) 1 00 + \$20.00 ACRE) 1 MINOR PLAT (\$150.00) TEMENT REQUEST (\$100.00)	☐ ZONING CH. ☐ SPECIFIC USE ☐ PD DEVELO  OTHER APPLICE ☐ TREE REMOSE ☐ VARIANCE FOR MOTES: 1: IN DETERMINING PER ACRE AMOUNT. 2: A \$1,000.00 FEE	ZONING APPLICATION FEES:  ☐ ZONING CHANGE (\$200.00 + \$15.00 ACRE) ¹ ☐ SPECIFIC USE PERMIT (\$200.00 + \$15.00 ACRE) ¹ ☐ PD DEVELOPMENT PLANS (\$200.00 + \$15.00 ACRE) ¹  OTHER APPLICATION FEES: ☐ TREE REMOVAL (\$75.00) ☐ VARIANCE REQUEST/SPECIAL EXCEPTIONS (\$100.00) ²  NOTES: ¹: IN DETERMINING THE FEE, PLEASE USE THE EXACT ACREAGE WHEN MULTIPLYING BY THE PER ACRE AMOUNT. FOR REQUESTS ON LESS THAN ONE ACRE, ROUND UP TO ONE (1) ACRE. ²: A \$1.000.00 FEE WILL BE ADDED TO THE APPLICATION FEE FOR ANY REQUEST THAT INVOLVES CONSTRUCTION WITHOUT OR NOT IN COMPLIANCE TO AN APPROVED BUILDING		
PROPERTY INFO	ORMATION [PLEASE PRINT]				
ADDRES	s Navagara				
SUBDIVISIO	N Quail Hollow Phase 2		LOT	BLOCK	
GENERAL LOCATIO	Northeast Corner of Hays Lane	and Quail Rur	n Road		
ZONING. SITE P	LAN AND PLATTING INFORMATION [PLEAS	SE PRINTI			
CURRENT ZONIN					
PROPOSED ZONIN					
ACREAG	E 42.742 LOTS [CURRENT	n de en de	LOTS [PROPOSED]	111	
REGARD TO ITS RESULT IN THE	D PLATS: BY CHECKING THIS BOX YOU ACKNOWLEDGE TO APPROVAL PROCESS, AND FAILURE TO ADDRESS ANY OF DENIAL OF YOUR CASE.  CANT/AGENT INFORMATION PLEASE PRINTICE	STAFF'S COMMENTS B	Y THE DATE PROVIDED ON THE DE	VELOPMENT CALENDAR WILL	
	Quail Hollow SF, LTD.	APPLICANT		REQUIRED	
CONTACT PERSON	John Arnold	CONTACT PERSON	Chase Finch		
	8214 Westchester Drive Ste. 900	ADDRESS	200 W. Belmont Ste. E		
	0214 Westerioster Birvo Ste. 500		200 W. Boilliont O		
CITY, STATE & ZIP	Dallas, TX 75202	CITY, STATE & ZIP	Allen, Tx 75013		
PHONE	214-522-4945	PHONE	972-396-1200		
E-MAIL	jarnold@skorburgcompany.com	E-MAIL	cfinch@corwinengin	neering.com	
BEFORE ME, THE UNDE STATED THE INFORMA "I HEREBY CERTIFY THA S 1,110.00 INFORMATION CONTAIN	CATION [REQUIRED]  ERSIGNED AUTHORITY, ON THIS DAY PERSONALLY APPEAR  TION ON THIS APPLICATION TO BE TRUE AND CERTIFIED TH  TI AM THE OWNER FOR THE PURPOSE OF THIS APPLICATION;  TO COVER THE COST OF THIS APPLICATION, I  20 9 9 BY SIGNING THIS APPLICATION, I AGE  THE WITHIN THIS APPLICATION TO THE PUBLIC. THE CITY I	IE FOLLOWING: ALL INFORMATION SUBMI IAS BEEN PAID TO THE CI REE THAT THE CITY OF R IS ALSO AUTHORIZED AI	TTED HEREIN IS TRUE AND CORRECT TY OF ROCKWALL ON THIS THE	DAY OF DAY OF AND PERMITTED TO PROVIDE	
	CTION WITH THIS APPLICATION, IF SUCH REPRODUCTION IS ASS		Prook My C	e Ashley-Ven Veerhis	
	OWNER'S SIGNATURE		1 100		

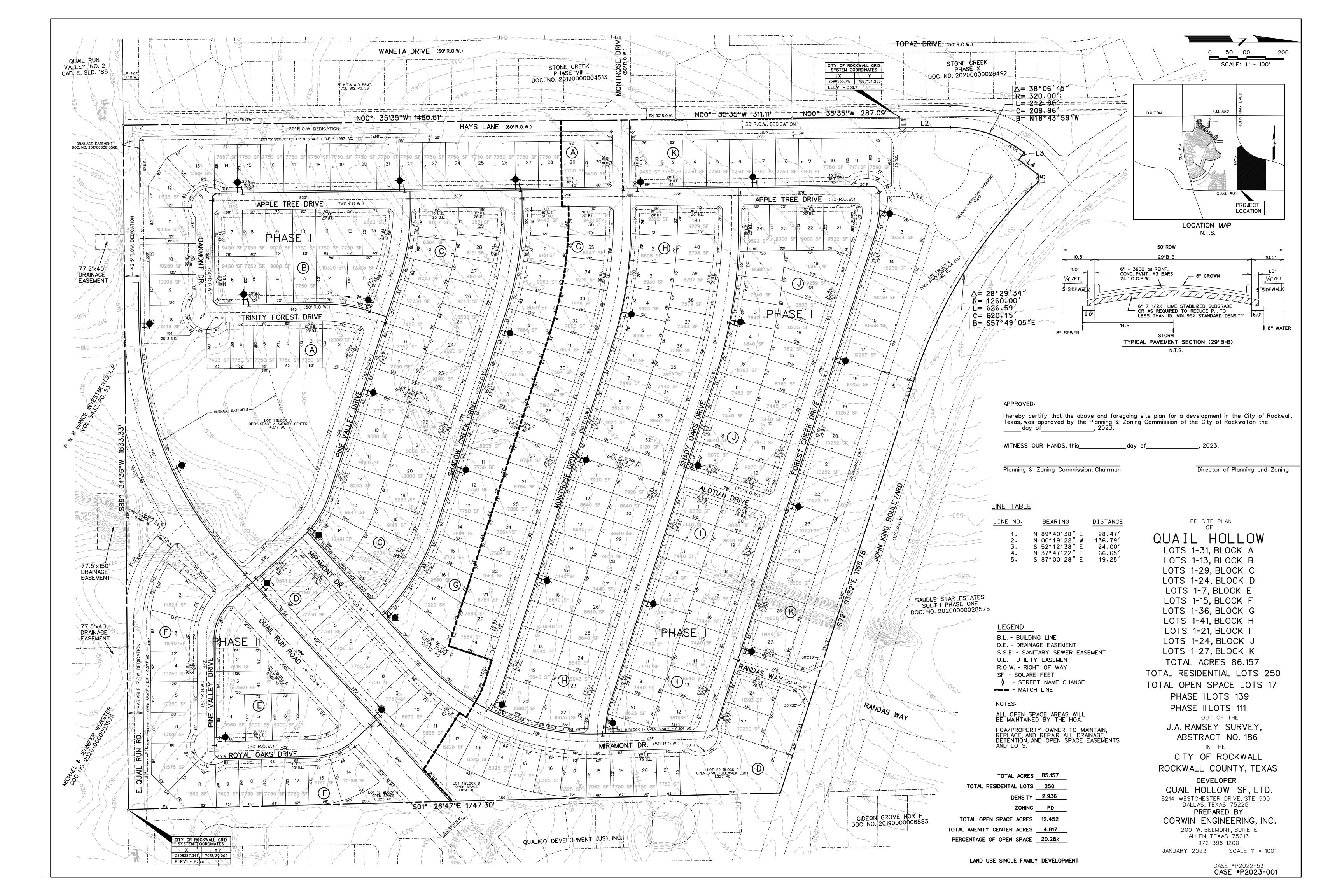


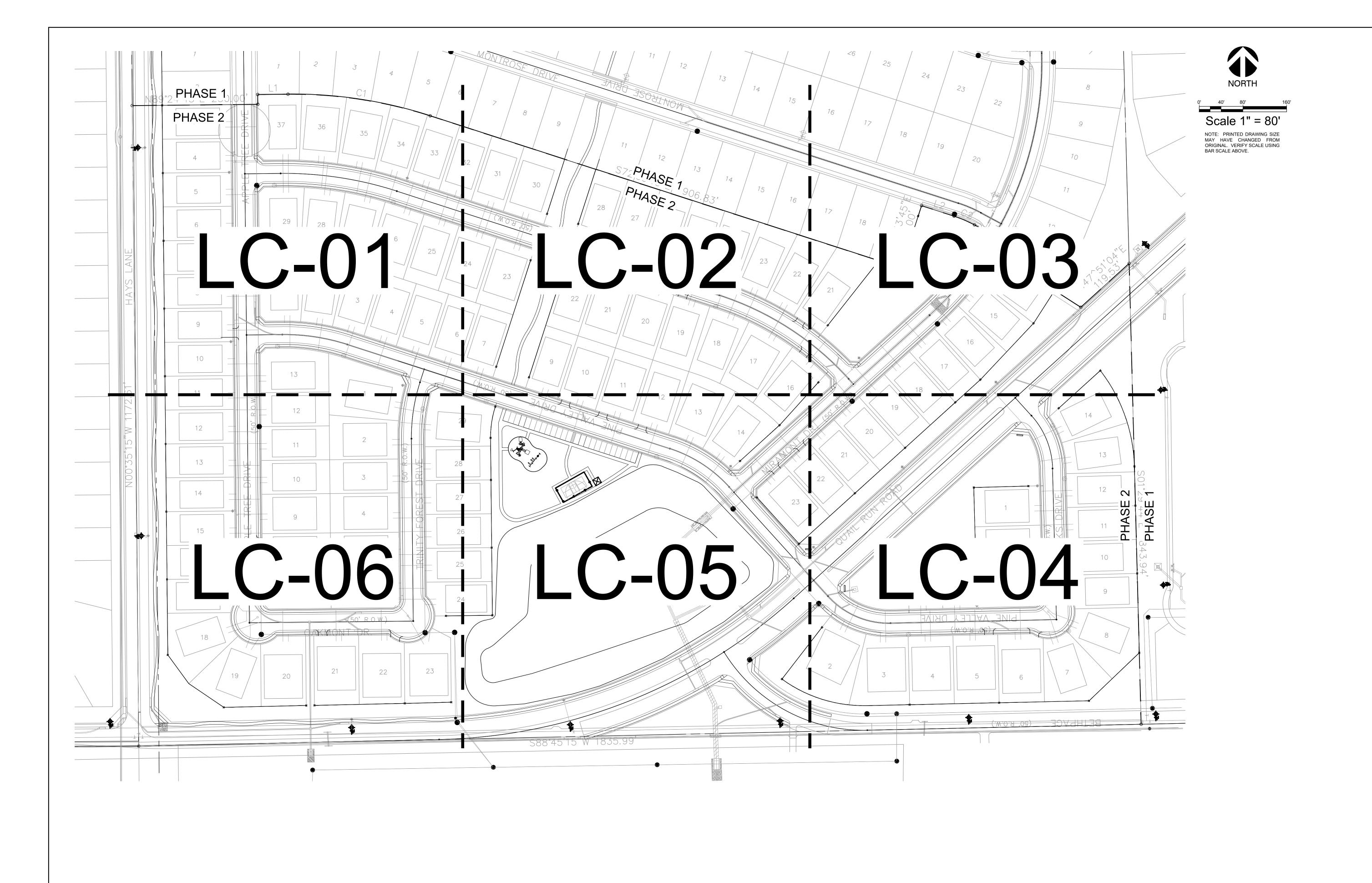


# City of Rockwall Planning & Zoning Department 385 S. Goliad Street

Planning & Zoning Department 385 S. Goliad Street Rockwall, Texas 75087 (P): (972) 771-7745 (W): www.rockwall.com The City of Rockwall GIS maps are continually under development and therefore subject to change without notice. While we endeavor to provide timely and accurate information, we make no guarantees. The City of Rockwall makes no warranty, express or implied, including warranties of merchantability and fitness for a particular purpose. Use of the information is the sole responsibility of the user.









THIS DOCUMENT IS ISSUED FOR INTERIM REVIEW AND IS NOT TO BE USED FOR CONSTRUCTION, BIDDING, OR PERMITTING PURPOSES.

MARY N. BATES TEXAS L.A. #3613 ISSUED ON: OCTOBER 04, 2024

Company
er Drive, Suite 900

Skorburg (8214 Westchester Dallas, Texas 75225

Quail Hollow Rockwall, TX

OVERALL HARDSCAPE PLAN

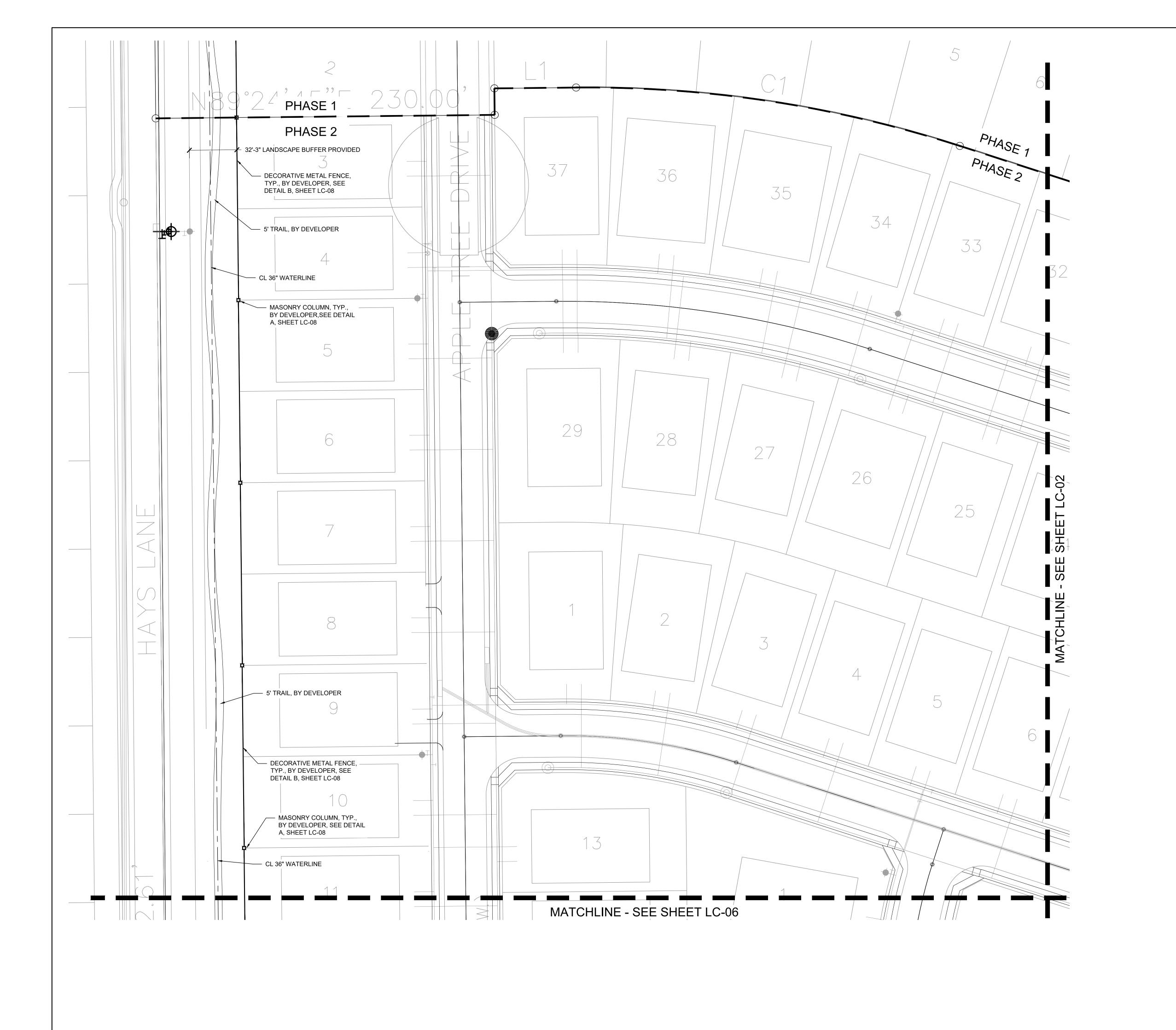
Date Comment

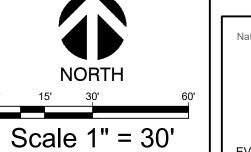
Project Number

 Date
 10/04/24

 Drawn By
 KB

I C-00





NOTE: PRINTED DRAWING SIZE MAY HAVE CHANGED FROM ORIGINAL. VERIFY SCALE USING BAR SCALE ABOVE.

# CONSTRUCTION LEGEND (MASTER LIST - NOT ALL ITEMS ARE ON EVERY SHEET)

- 4-IN THK. CONCRETE WALK, LIGHT BROOM FINISH, NATURAL GRAY COLOR; SEE DETAIL B, SHEET LC-07.
- 2. EXPANSION JOINT WITH COLOR CAULK TO MATCH ADJACENT PAVEMENT. SEE DETAIL A, SHEET LC-07.
- 3. 4" CONCRETE PAD, LIGHT BROOM FINISH, NATURAL GRAY COLOR; W/ SAWCUT CONTROL JOINTS; SEE DETAIL B, SHEET LC-07.
- 4. PLAYGROUND EQUIPMENT, SEE DETAIL D, SHEET LC-08
- 5. PLAYGROUND SAFETY SURFACING ENGINEERED WOOD MULCH; SEE DETAIL C, SHEET LC-08.
- 6.) SWINGS, SEE DETAIL D, SHEET LC-08.
- (7.) MULTI SPORT COURT. SEE DETAIL D, SHEET LC-07.
- (8.) ADA RAMP. SEE DETAIL C, SHEET LC-07.
- 9. PRIMARY COLUMN. SEE DETAIL A, SHEET LC-08.
- (10.) WROUGHT IRON FENCE W/ MASONRY COLUMN. SEE DETAIL A, SHEET LC-08.

National Presence. Local Expertise. **EVERGREEN DESIGN GROUP** 800.680.6630 www.evergreendesigngroup.com

LANDSCAPE ARCHITECTURE LAND PLANNING · IRRIGATION DESIGN

THIS DOCUMENT IS ISSUED FOR INTERIM REVIEW AND IS NOT TO BE USED FOR CONSTRUCTION, BIDDING, OR PERMITTING PURPOSES.

> MARY N. BATES TEXAS L.A. #3613 ISSUED ON:

OCTOBER 04, 2024

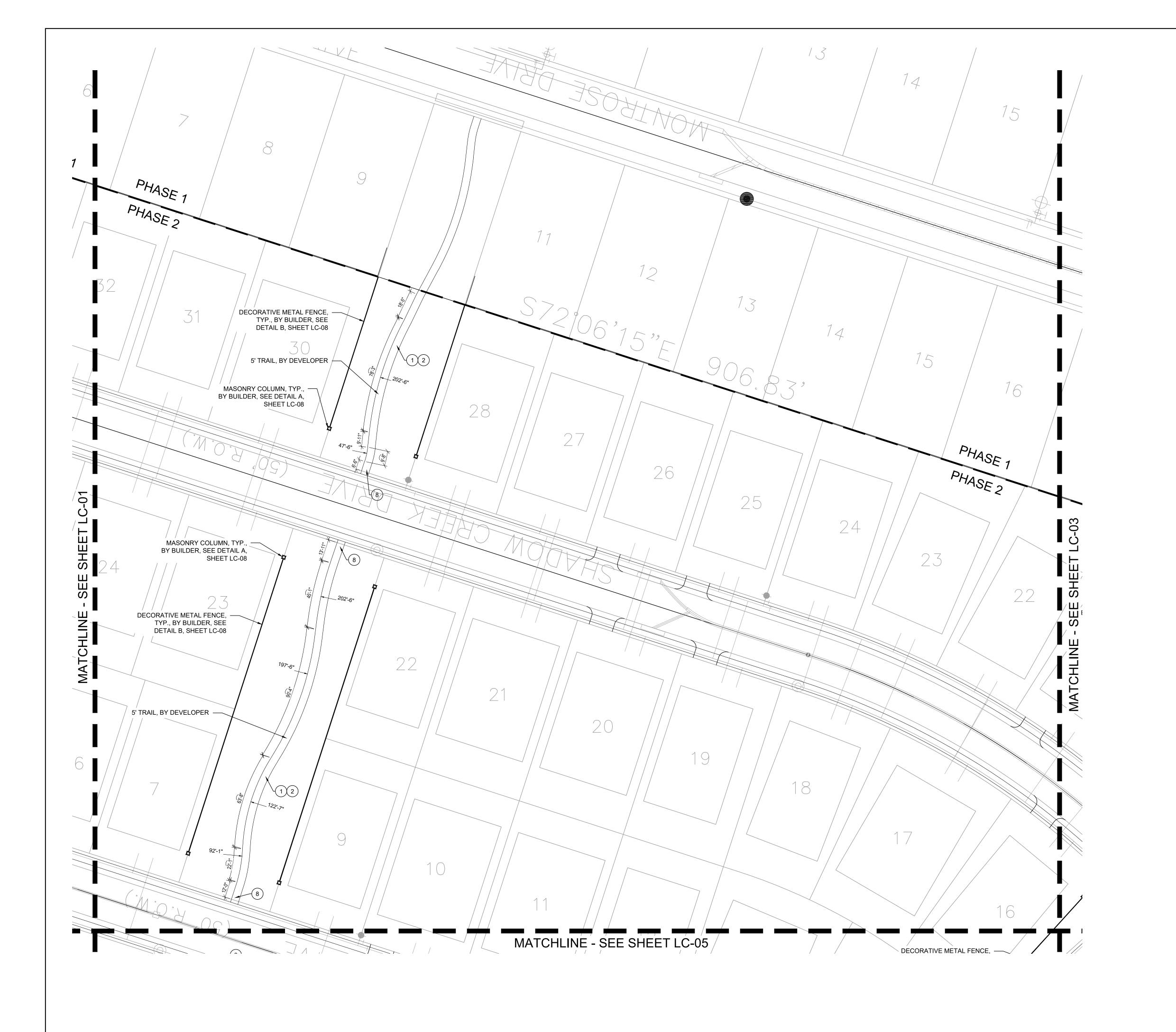
D ij

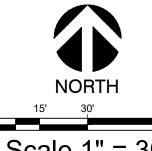
Quail Hollow Rockwall, TX

HARDSCAPE PLAN

Date Comment

10/04/24





Scale 1" = 30'

NOTE: PRINTED DRAWING SIZE MAY HAVE CHANGED FROM ORIGINAL. VERIFY SCALE USING BAR SCALE ABOVE.

# CONSTRUCTION LEGEND (MASTER LIST - NOT ALL ITEMS ARE ON EVERY SHEET)

- 4-IN THK. CONCRETE WALK, LIGHT BROOM FINISH, NATURAL GRAY COLOR; SEE DETAIL B, SHEET LC-07.
- EXPANSION JOINT WITH COLOR CAULK TO MATCH ADJACENT PAVEMENT. SEE DETAIL A, SHEET LC-07.
- 3.) 4" CONCRETE PAD, LIGHT BROOM FINISH, NATURAL GRAY COLOR; W/ SAWCUT CONTROL JOINTS; SEE DETAIL B, SHEET LC-07.
- 4. PLAYGROUND EQUIPMENT, SEE DETAIL D, SHEET LC-08
- (5.) PLAYGROUND SAFETY SURFACING ENGINEERED WOOD MULCH; SEE DETAIL C, SHEET LC-08.
- 6. SWINGS, SEE DETAIL D, SHEET LC-08.
- (7.) MULTI SPORT COURT. SEE DETAIL D, SHEET LC-07.
- 8. ADA RAMP. SEE DETAIL C, SHEET LC-07.
- 9. PRIMARY COLUMN. SEE DETAIL A, SHEET LC-08.
- (10.) WROUGHT IRON FENCE W/ MASONRY COLUMN. SEE DETAIL A, SHEET LC-08.

National Presence. Local Expertise.

EVERGREEN DESIGN GROUP

800.680.6630

www.evergreendesigngroup.com

LANDSCAPE ARCHITECTURE LAND PLANNING · IRRIGATION DESIGN

THIS DOCUMENT IS ISSUED FOR INTERIM REVIEW AND IS NOT TO BE USED FOR CONSTRUCTION, BIDDING, OR PERMITTING PURPOSES.

MARY N. BATES
TEXAS L.A. #3613

ISSUED ON: OCTOBER 04, 2024

korburg Company 214 Westchester Drive, Suite 900 allas, Texas 75225

Quail Hollow Rockwall, TX

HARDSCAPE PLAN

Date Comment

Project Number

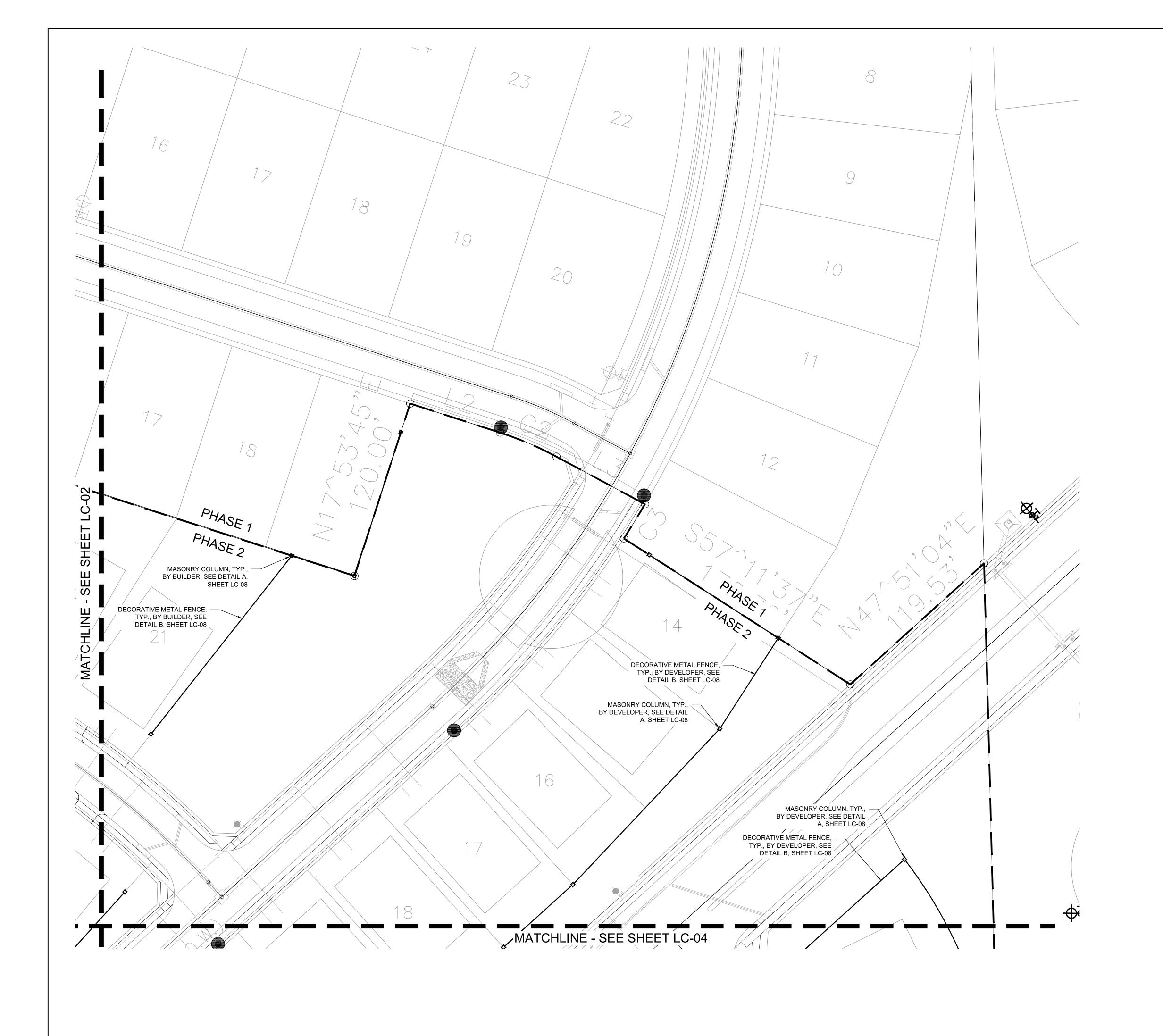
Project Number

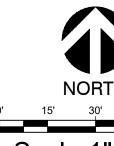
Date 10/04/24

Drawn By KB

cked By MI

LC-02





Scale 1" = 30'

NOTE: PRINTED DRAWING SIZE MAY HAVE CHANGED FROM ORIGINAL. VERIFY SCALE USING BAR SCALE ABOVE.

# CONSTRUCTION LEGEND (MASTER LIST - NOT ALL ITEMS ARE ON EVERY SHEET)

- 1. 4-IN THK. CONCRETE WALK, LIGHT BROOM FINISH, NATURAL GRAY COLOR; SEE DETAIL B, SHEET LC-07.
- 2. EXPANSION JOINT WITH COLOR CAULK TO MATCH ADJACENT PAVEMENT. SEE DETAIL A, SHEET LC-07.
- 3. 4" CONCRETE PAD, LIGHT BROOM FINISH, NATURAL GRAY COLOR; W/ SAWCUT CONTROL JOINTS; SEE DETAIL B,
- 4. PLAYGROUND EQUIPMENT, SEE DETAIL D, SHEET LC-08
- 5. PLAYGROUND SAFETY SURFACING ENGINEERED WOOD MULCH; SEE DETAIL C, SHEET LC-08.
- 6. SWINGS, SEE DETAIL D, SHEET LC-08.

SHEET LC-07.

- (7.) MULTI SPORT COURT. SEE DETAIL D, SHEET LC-07.
- 8. ADA RAMP. SEE DETAIL C, SHEET LC-07.
- 9. PRIMARY COLUMN. SEE DETAIL A, SHEET LC-08.
- (10.) WROUGHT IRON FENCE W/ MASONRY COLUMN. SEE DETAIL A, SHEET LC-08.



THIS DOCUMENT IS ISSUED FOR INTERIM REVIEW AND IS NOT TO BE USED FOR CONSTRUCTION, BIDDING, OR PERMITTING PURPOSES.

MARY N. BATES TEXAS L.A. #3613

ISSUED ON: OCTOBER 04, 2024

korburg Company 214 Westchester Drive, Suite 900 allas, Texas 75225

Quail Hollow Rockwall, TX

HARDSCAPE PLAN

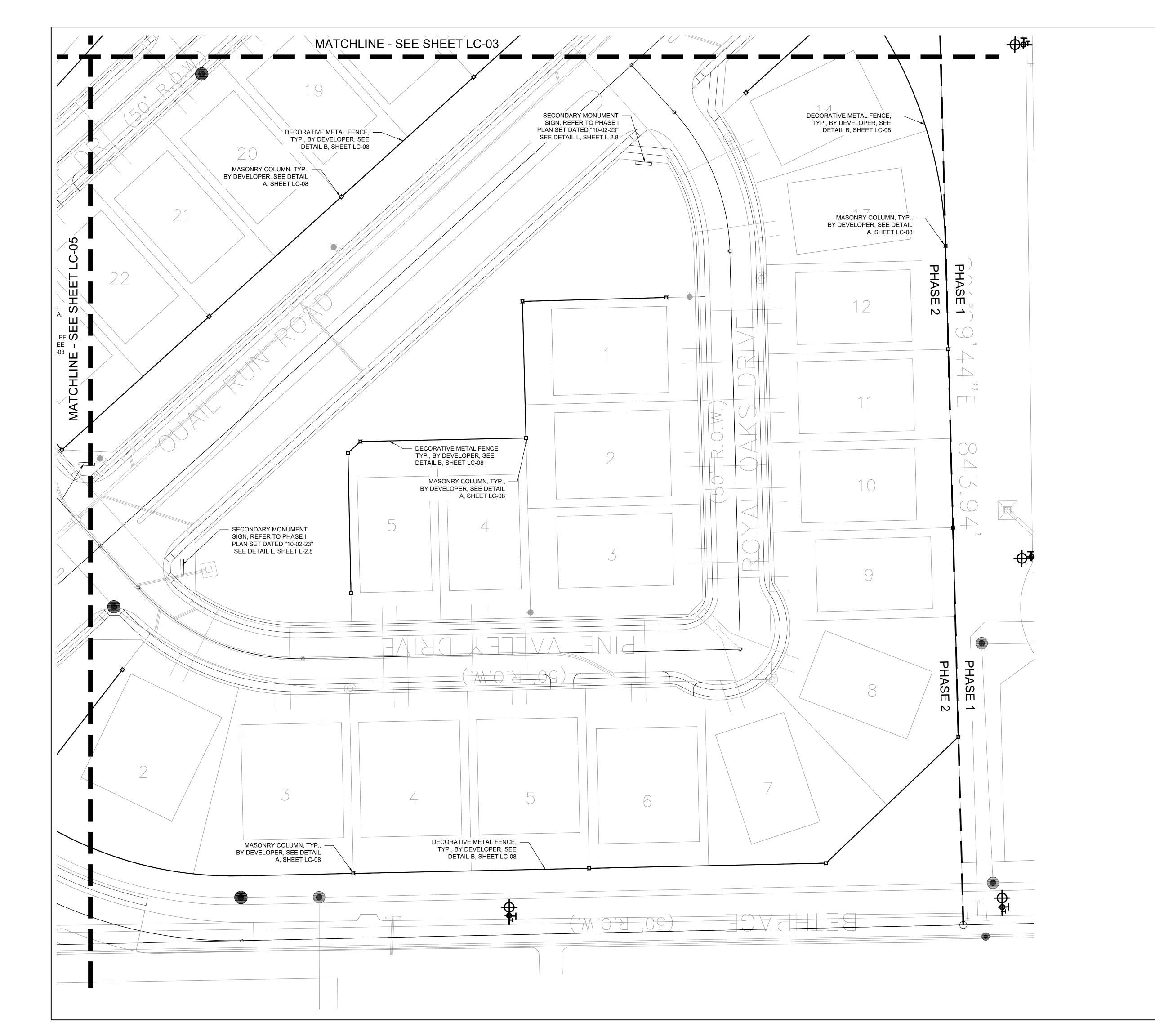
Date Comment

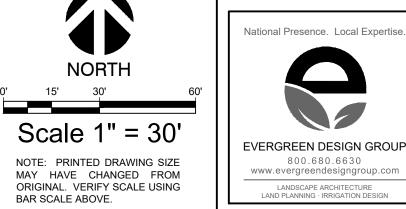
Project Number

 Date
 10/04/24

 Drawn By
 KB

 $1 \, \text{C} - 0.3$ 





**EVERGREEN DESIGN GROUP** 800.680.6630 www.evergreendesigngroup.com LANDSCAPE ARCHITECTURE LAND PLANNING · IRRIGATION DESIGN

> THIS DOCUMENT IS ISSUED FOR INTERIM REVIEW AND IS NOT TO BE USED FOR CONSTRUCTION, BIDDING, OR PERMITTING PURPOSES.

> > MARY N. BATES TEXAS L.A. #3613

MULCH; SEE DETAIL C, SHEET LC-08.

CONSTRUCTION LEGEND

4-IN THK. CONCRETE WALK, LIGHT BROOM FINISH, NATURAL GRAY COLOR; SEE DETAIL B, SHEET LC-07.

3. 4" CONCRETE PAD, LIGHT BROOM FINISH, NATURAL GRAY

4.) PLAYGROUND EQUIPMENT, SEE DETAIL D, SHEET LC-08

(5.) PLAYGROUND SAFETY SURFACING - ENGINEERED WOOD

COLOR; W/ SAWCUT CONTROL JOINTS; SEE DETAIL B,

2. EXPANSION JOINT WITH COLOR CAULK TO MATCH ADJACENT PAVEMENT. SEE DETAIL A, SHEET LC-07.

(MASTER LIST - NOT ALL ITEMS ARE ON EVERY SHEET)

6.) SWINGS, SEE DETAIL D, SHEET LC-08. (7.) MULTI SPORT COURT. SEE DETAIL D, SHEET LC-07.

8.) ADA RAMP. SEE DETAIL C, SHEET LC-07.

(9.) PRIMARY COLUMN. SEE DETAIL A, SHEET LC-08.

SHEET LC-07.

(10.) WROUGHT IRON FENCE W/ MASONRY COLUMN. SEE DETAIL A, SHEET LC-08.

ISSUED ON:

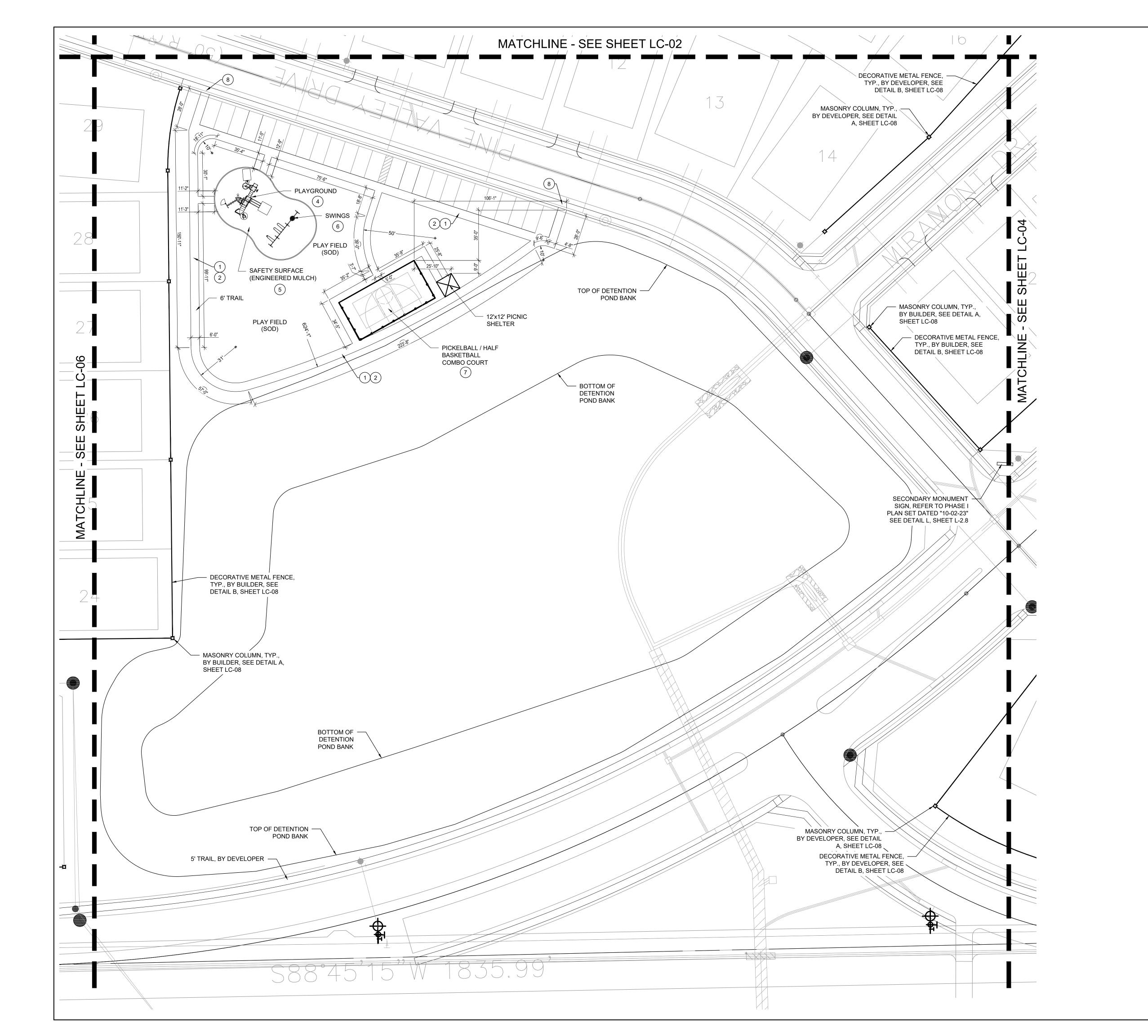
OCTOBER 04, 2024

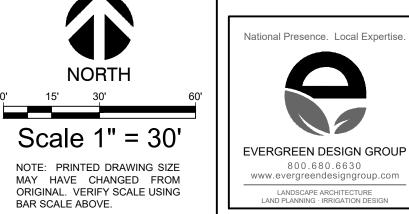
Quail Hollow Rockwall, TX

HARDSCAPE PLAN

Date Comment

10/04/24 Drawn By





MARY N. BATES

ISSUED ON: OCTOBER 04, 2024

(5.) PLAYGROUND SAFETY SURFACING - ENGINEERED WOOD

4-IN THK. CONCRETE WALK, LIGHT BROOM FINISH, NATURAL GRAY COLOR; SEE DETAIL B, SHEET LC-07.

3.) 4" CONCRETE PAD, LIGHT BROOM FINISH, NATURAL GRAY

COLOR; W/ SAWCUT CONTROL JOINTS; SEE DETAIL B,

EXPANSION JOINT WITH COLOR CAULK TO MATCH ADJACENT PAVEMENT. SEE DETAIL A, SHEET LC-07.

MULCH; SEE DETAIL C, SHEET LC-08.

4.) PLAYGROUND EQUIPMENT, SEE DETAIL D, SHEET LC-08

6.) SWINGS, SEE DETAIL D, SHEET LC-08.

SHEET LC-07.

CONSTRUCTION LEGEND (MASTER LIST - NOT ALL ITEMS ARE ON EVERY SHEET)

- (7.) MULTI SPORT COURT. SEE DETAIL D, SHEET LC-07. 8.) ADA RAMP. SEE DETAIL C, SHEET LC-07.
- (9.) PRIMARY COLUMN. SEE DETAIL A, SHEET LC-08.
- (10.) WROUGHT IRON FENCE W/ MASONRY COLUMN. SEE DETAIL A, SHEET LC-08.

THIS DOCUMENT IS ISSUED FOR INTERIM REVIEW AND IS NOT TO BE USED FOR CONSTRUCTION, BIDDING, OR PERMITTING PURPOSES.

TEXAS L.A. #3613

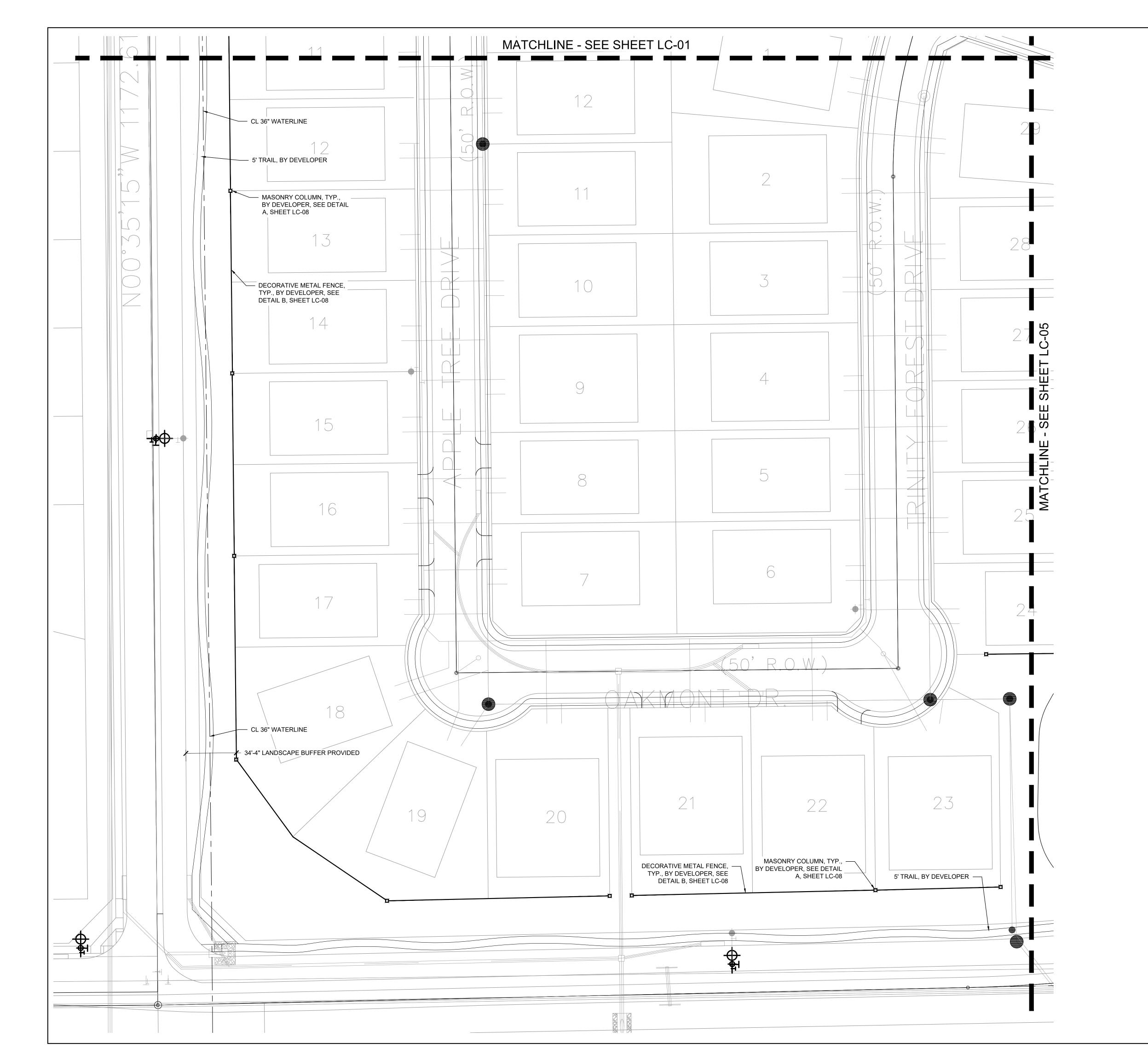
rb Sko 8214 w Dallas,

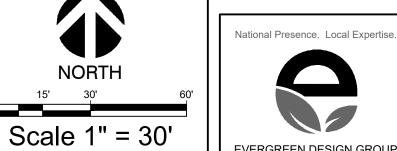
Hollow Quail Rockwall,

HARDSCAPE PLAN

Date Comment

10/04/24 Drawn By





NOTE: PRINTED DRAWING SIZE MAY HAVE CHANGED FROM

ORIGINAL. VERIFY SCALE USING BAR SCALE ABOVE.

**EVERGREEN DESIGN GROUP** 800.680.6630 www.evergreendesigngroup.com LANDSCAPE ARCHITECTURE LAND PLANNING · IRRIGATION DESIGN

CONSTRUCTION LEGEND (MASTER LIST - NOT ALL ITEMS ARE ON EVERY SHEET)

- 4-IN THK. CONCRETE WALK, LIGHT BROOM FINISH, NATURAL GRAY COLOR; SEE DETAIL B, SHEET LC-07.
- 2. EXPANSION JOINT WITH COLOR CAULK TO MATCH ADJACENT PAVEMENT. SEE DETAIL A, SHEET LC-07.
- 3.) 4" CONCRETE PAD, LIGHT BROOM FINISH, NATURAL GRAY COLOR; W/ SAWCUT CONTROL JOINTS; SEE DETAIL B, SHEET LC-07.
- 4. PLAYGROUND EQUIPMENT, SEE DETAIL D, SHEET LC-08
- 5. PLAYGROUND SAFETY SURFACING ENGINEERED WOOD MULCH; SEE DETAIL C, SHEET LC-08.
- 6.) SWINGS, SEE DETAIL D, SHEET LC-08.
- (7.) MULTI SPORT COURT. SEE DETAIL D, SHEET LC-07.
- (8.) ADA RAMP. SEE DETAIL C, SHEET LC-07.
- 9. PRIMARY COLUMN. SEE DETAIL A, SHEET LC-08.
- (10.) WROUGHT IRON FENCE W/ MASONRY COLUMN. SEE DETAIL A, SHEET LC-08.

THIS DOCUMENT IS ISSUED FOR INTERIM REVIEW AND IS NOT TO BE USED FOR CONSTRUCTION, BIDDING, OR PERMITTING PURPOSES.

> MARY N. BATES TEXAS L.A. #3613 ISSUED ON: OCTOBER 04, 2024

o i≡

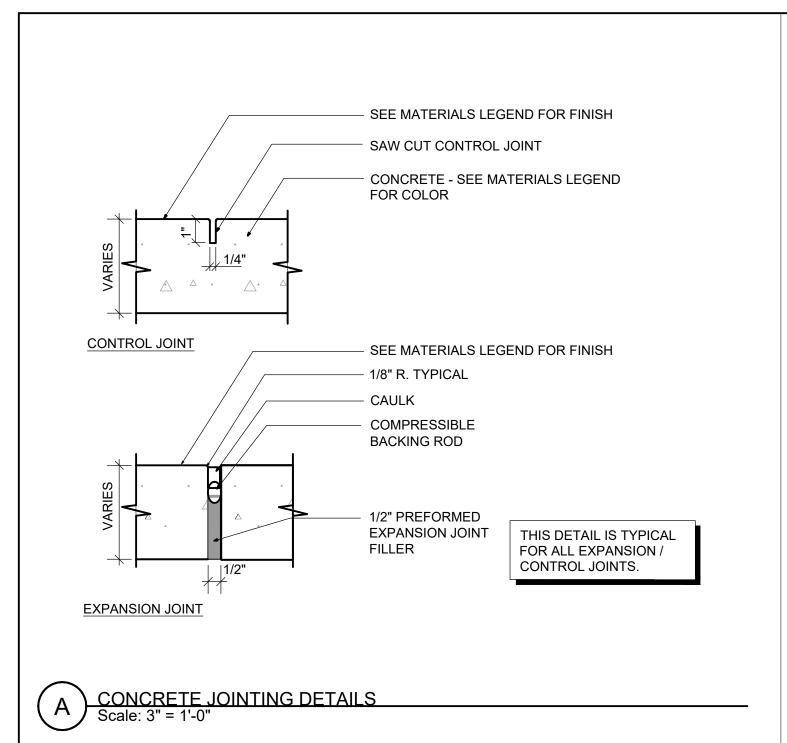
Skol 8214 w Dallas,

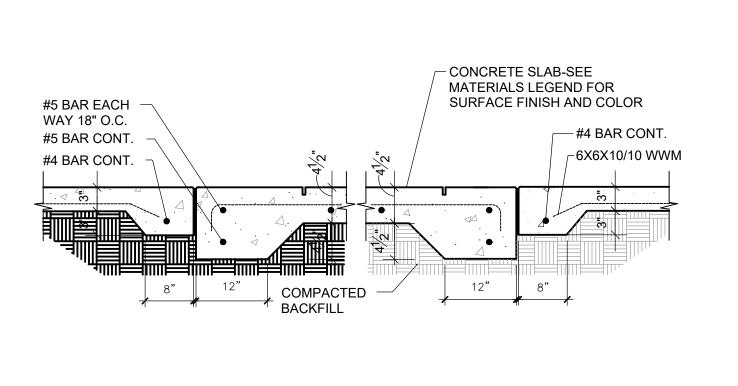
Quail Hollow Rockwall, TX

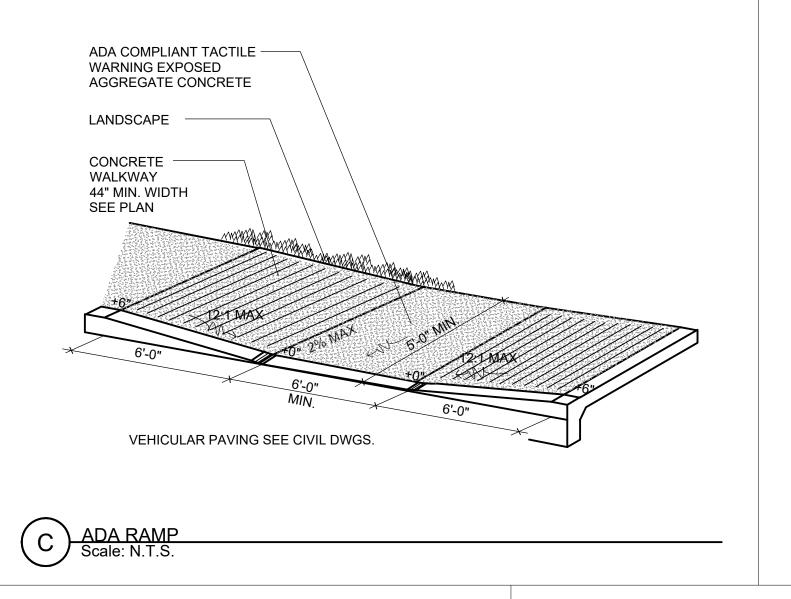
HARDSCAPE PLAN

Date Comment

10/04/24









# COURT BUILDER "



B CONCRETE PAVEMENT - LIGHT DUTY
Scale: 3/4" = 1'-0"

MANUFACTURER: SPORT COURT SUPPLIER: NEXCOURT CONTACT: CHRIS WALKER PHONE: 972-898-7529 COLORS: TBD OPTIONS: 30'X60' MULTI-SPORT COURT, 1/2 BASKETBALL, PICKLEBALL, 2 SINGLE LIGHTS, FULL 3 SIDES BLACK VINYL COATED CHAIN LINK FENCE BACKSTOP PICKLE BALL COURT FENCE NOTE: 8' HIGH FENCE AT REAR OF COURT. 4' HIGH FENCE AT SIDES OF COURT.



THIS DOCUMENT IS ISSUED FOR INTERIM REVIEW AND IS NOT TO BE USED FOR CONSTRUCTION, BIDDING, OR PERMITTING PURPOSES.

MARY N. BATES TEXAS L.A. #3613 ISSUED ON: OCTOBER 04, 2024

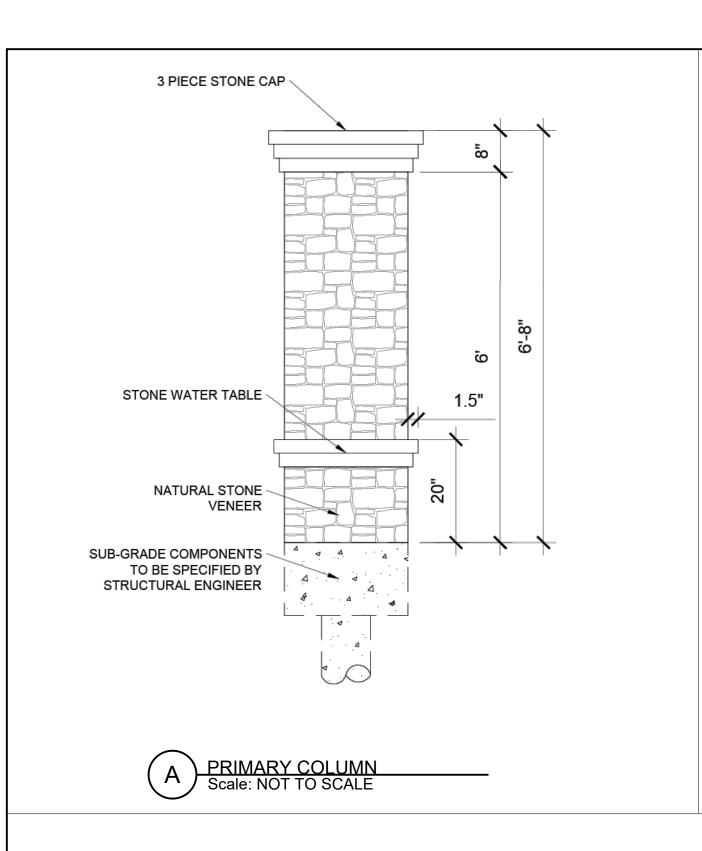
Comparie Drive, Suite Skorburg (8214 Westchester IDallas, Texas 75225

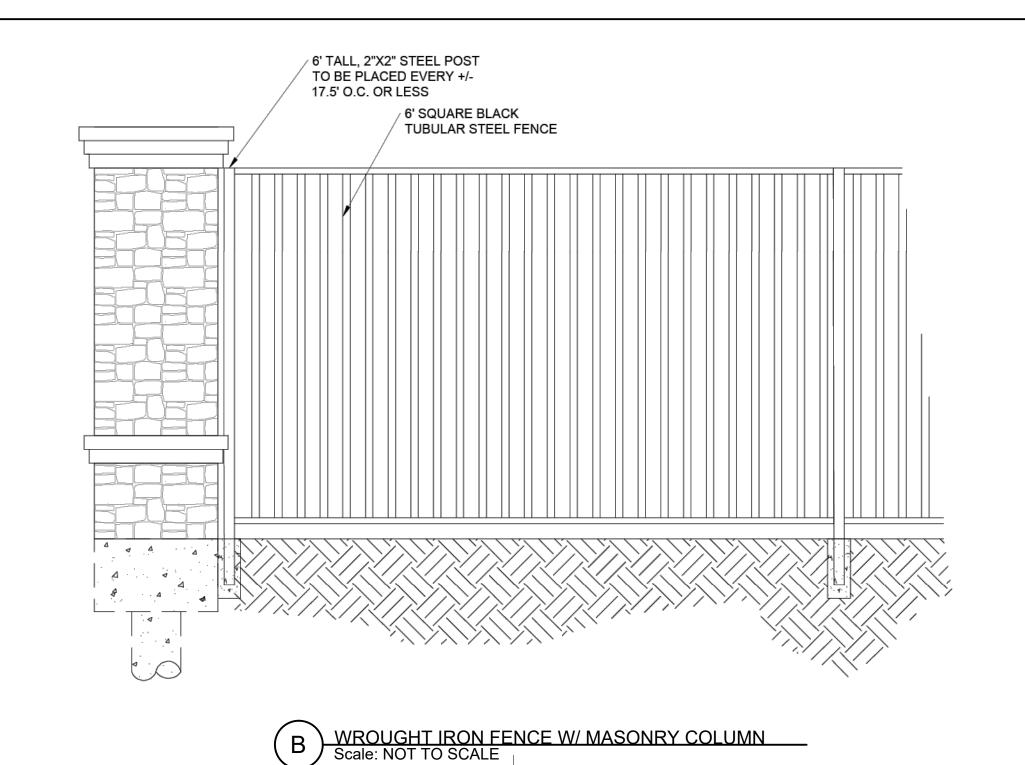
Hollow LTX Quail Rockwall,

HARDSCAPE **DETAILS** 

Date Comment

10/04/24





— ACCESSIBLE CONCRETE RAMP INSIDE EDGE OF RAMP -----FIBAR® WOOD FIBER MUST FALL OUTSIDE ASTM USE ZONE ← FIBAR® WOOD FIBER SLOPE>1% ABOVE GROUND INSTALLATION ABOVE GROUND INSTALLATION ACCESSIBILITY DETAIL

1. INSTALLATION TO BE COMPLETED IN ACCORDANCE WITH MANUFACTURER'S SPECIFICATIONS.

2. DO NOT SCALE DRAWING. 3. THIS DRAWING IS INTENDED FOR USE BY ARCHITECTS, ENGINEERS, CONTRACTORS, CONSULTANTS AND DESIGN PROFESSIONALS

FOR PLANNING PURPOSES ONLY. THIS DRAWING MAY NOT BE USED FOR CONSTRUCTION. 4. ALL INFORMATION CONTAINED HEREIN WAS CURRENT AT THE TIME OF DEVELOPMENT BUT MUST BE REVIEWED AND APPROVED BY

THE PRODUCT MANUFACTURER TO BE CONSIDERED ACCURATE. 5. CONTRACTOR'S NOTE: FOR PRODUCT AND COMPANY INFORMATION VISIT www.CADdetails.com/info AND ENTER

THE FIBAR GROUP LLC 80 BUSINESS PARK DRIVE, SUITE 300 ARMONK, NY 10504 TOLL FREE: 1-800-342-2721 PHONE: (914) 273-8770 FAX: (914) 273-8659

www.fibar.com

ENGINEERED WOOD FIBER PLAYGROUND SAFETY SURFACING
Scale: NOT TO SCALE



MANUFACTURER: LITTLE TYKES SUPPLIER: LEA PARK & PLAY PHONE: (972) 690-8163 COLORS: TBD MODEL: R0306\_45555298831



NOTES:

1. INSTALL ALL SHELTER ELEMENTS PER
MANUFACTURER'S RECOMMENDATIONS.

2. CONTRACTOR TO PROVIDE SIGNED AND SEALED
STRUCTURAL DRAWINGS FOR REVIEW PRIOR TO INSTALLATION. INSTALL WITH 12'X20' (4") CONCRETE SLAB.

MODEL: 12' X 12' NAVAJO SHELTER MANUFACTURER: AMERICANA BUILDING PRODUCTS CONTACT: LEA PARK & PLAY NICK BOLLIG, (940) 205-2761

SHELTER DETAILS



NOTES:

1. SURFACE MOUNT TO SHELTER SLAB

2. SUBMIT COLORS TO MATCH PLAYGROUND EQUIPMENT FOR APPROVAL PRIOR TO ORDERING.

MODEL: 8' RECTANGULAR EXPANDED STEEL ADA TABLE MANUFACTURER: ANOVA CONTACT: LEA PARK & PLAY NICK BOLLIG, (940) 205-2761

PICNIC TABLE



NOTES:

1. SURFACE MOUNT TO 4" CONCRETE SLAB
2. SUBMIT COLORS TO MATCH PLAYGROUND
EQUIPMENT FOR APPROVAL PRIOR TO ORDERING.

SCALE: NOT TO SCALE

NICK BOLLIG, (940) 205-2761

MODEL: 6' LATITUDE CONTOUR BENCH MANUFACTURER: ANOVA CONTACT: LEA PARK & PLAY

National Presence. Local Expertise EVERGREEN DESIGN GROUP 800.680.6630 www.evergreendesigngroup.com

THIS DOCUMENT IS ISSUED FOR INTERIM REVIEW AND IS NOT TO BE USED FOR CONSTRUCTION, BIDDING, OR PERMITTING PURPOSES.

> MARY N. BATES TEXAS L.A. #3613

ISSUED ON: OCTOBER 04, 2024

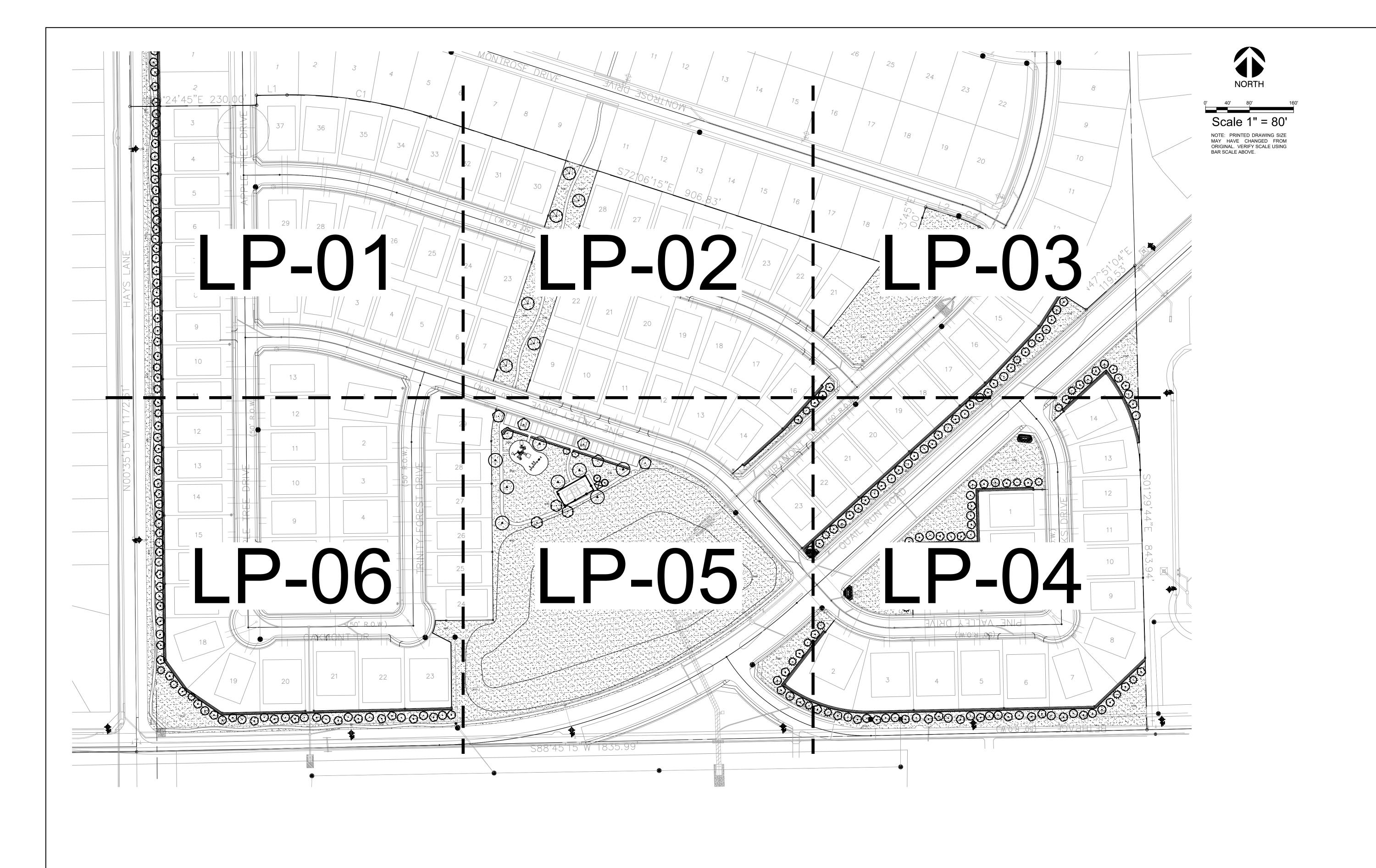
Hollow Uail I

HARDSCAPE DETAILS

Date Comment

Project Number

10/04/24 Drawn By Checked By





THIS DOCUMENT IS ISSUED FOR INTERIM REVIEW AND IS NOT TO BE USED FOR CONSTRUCTION, BIDDING, OR PERMITTING PURPOSES.

MARY N. BATES TEXAS L.A. #3613 ISSUED ON: OCTOBER 04, 2024

**urg Company** tchester Drive, Suite 900 (as 75225

Skorburg (8214 Westchester | Dallas, Texas 75225

Quail Hollow Rockwall, TX

OVERALL HARDSCAPE PLAN

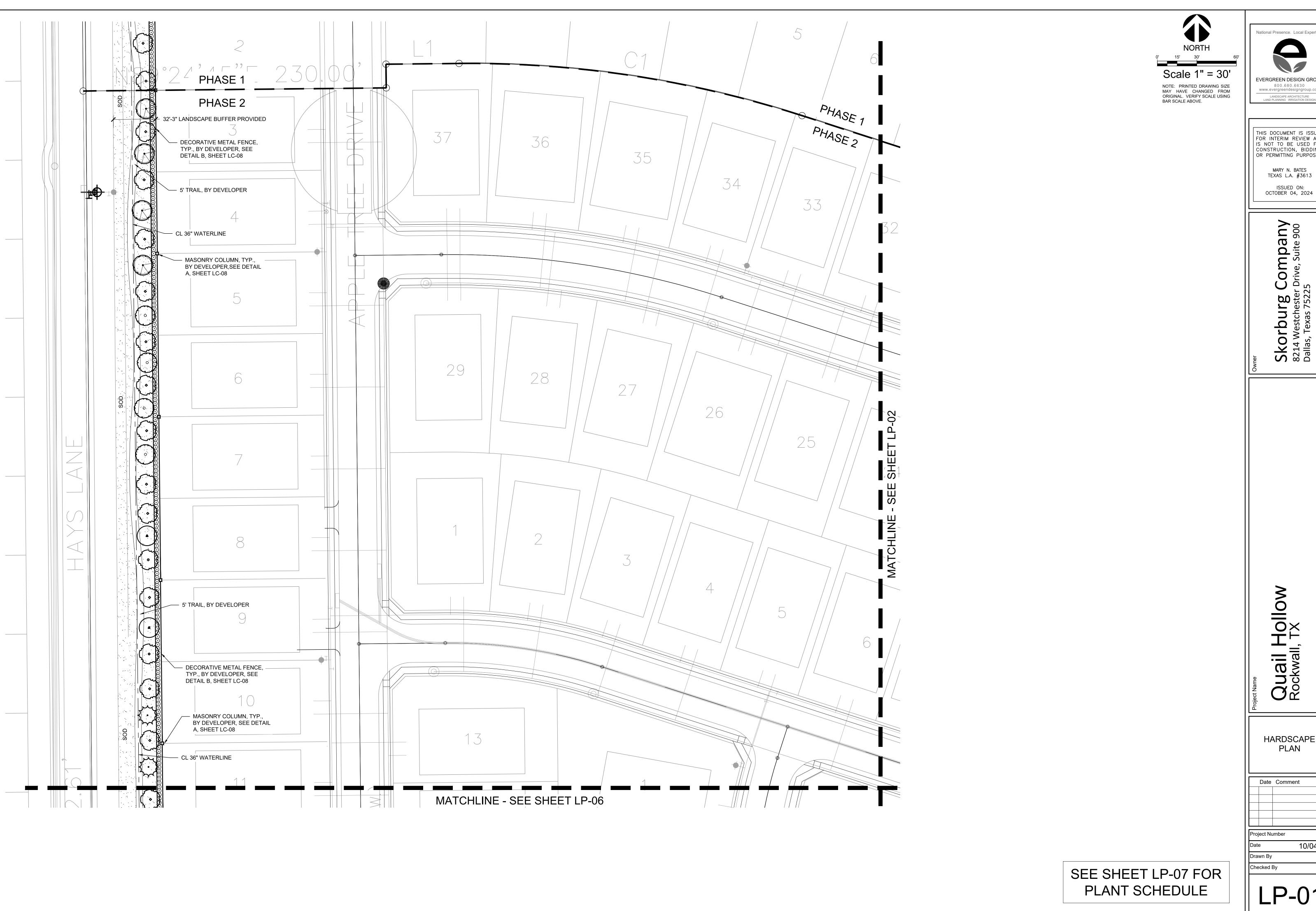
Date Comment

Project Number

Date 10/04/24

Drawn By KB

I P-00



National Presence. Local Expertise. EVERGREEN DESIGN GROUP 800.680.6630 www.evergreendesigngroup.com LANDSCAPE ARCHITECTURE LAND PLANNING · IRRIGATION DESIGN

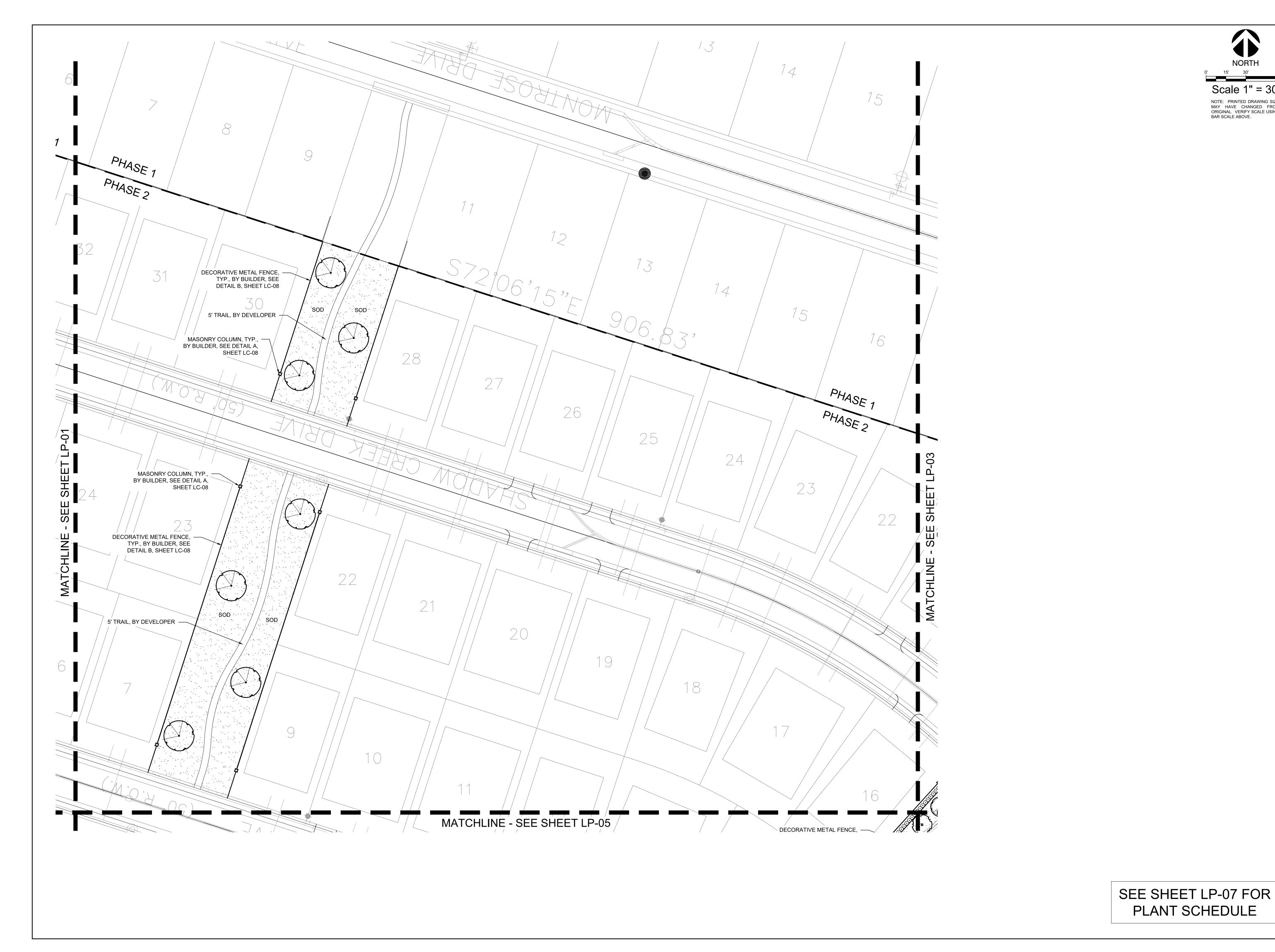
> THIS DOCUMENT IS ISSUED FOR INTERIM REVIEW AND IS NOT TO BE USED FOR CONSTRUCTION, BIDDING, OR PERMITTING PURPOSES. MARY N. BATES TEXAS L.A. #3613 ISSUED ON:

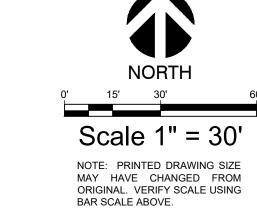
> > mp; e, Suite

Quail Hollow Rockwall, TX

HARDSCAPE PLAN

Date Comment







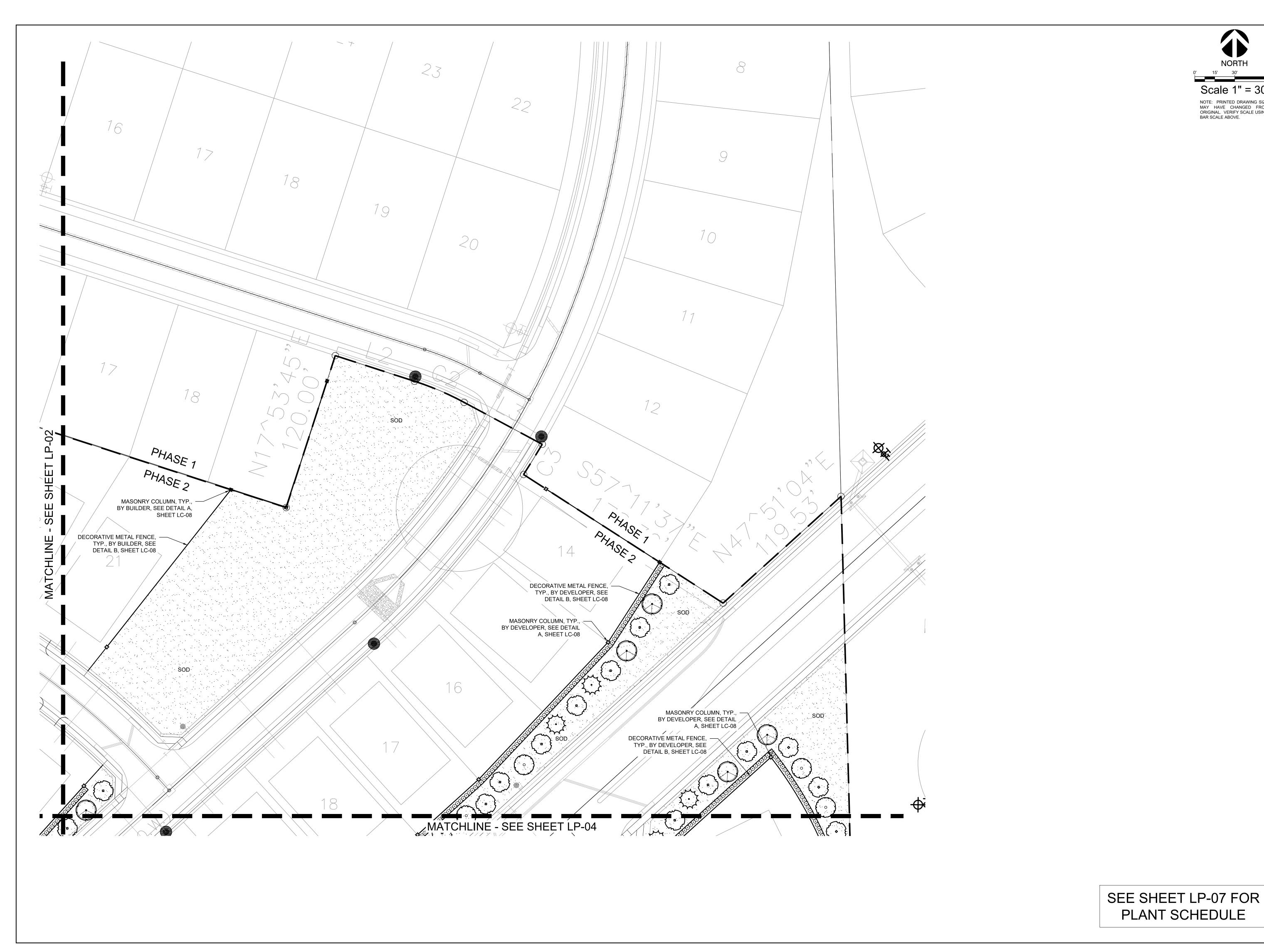
THIS DOCUMENT IS ISSUED FOR INTERIM REVIEW AND IS NOT TO BE USED FOR CONSTRUCTION, BIDDING, OR PERMITTING PURPOSES. MARY N. BATES TEXAS L.A. #3613

ISSUED ON: OCTOBER 04, 2024

Quail Hollow Rockwall, TX

HARDSCAPE PLAN

Date Comment



Scale 1" = 30' NOTE: PRINTED DRAWING SIZE MAY HAVE CHANGED FROM ORIGINAL. VERIFY SCALE USING BAR SCALE ABOVE.



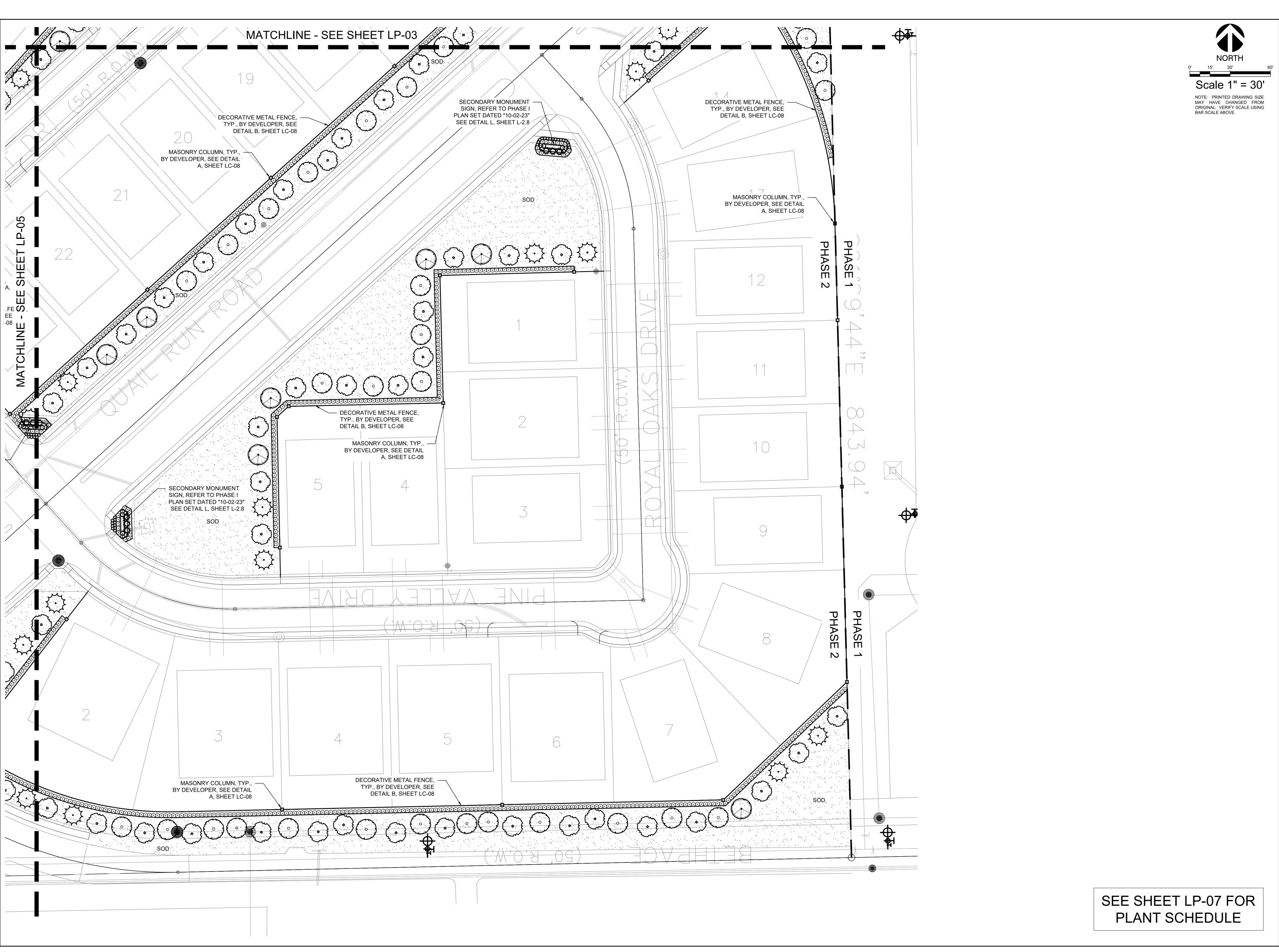
THIS DOCUMENT IS ISSUED FOR INTERIM REVIEW AND IS NOT TO BE USED FOR CONSTRUCTION, BIDDING, OR PERMITTING PURPOSES. MARY N. BATES TEXAS L.A. #3613

ISSUED ON: OCTOBER 04, 2024

Hollow I, TX Quail F Rockwall,

HARDSCAPE PLAN

Date Comment



EVERGREEN DESIGN GROUP 800.680.6630 www.evergreendesigngroup.com

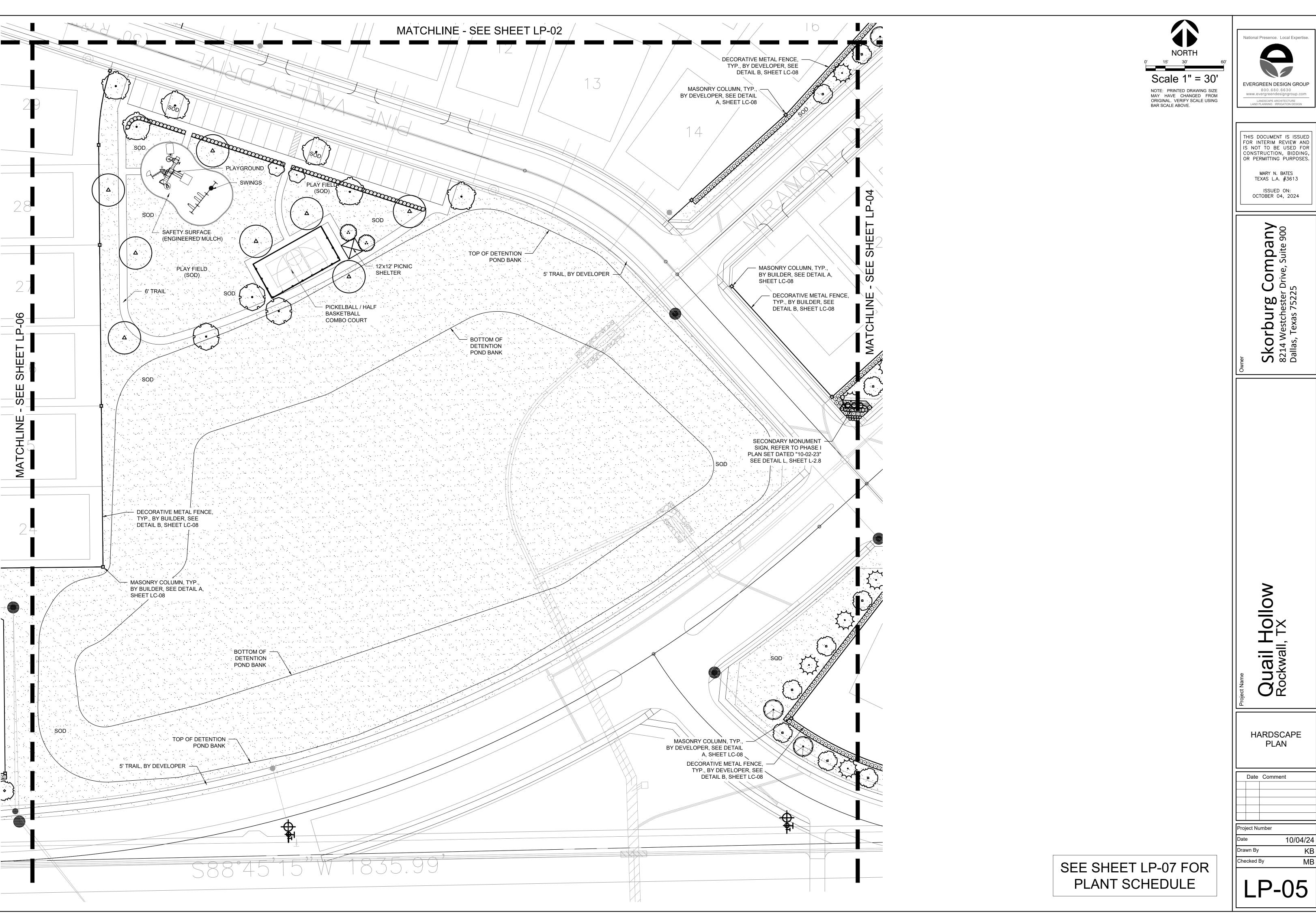
> THIS DOCUMENT IS ISSUED FOR INTERIM REVIEW AND IS NOT TO BE USED FOR CONSTRUCTION, BIDDING, OR PERMITTING PURPOSES. MARY N. BATES

TEXAS L.A. #3613 ISSUED ON: OCTOBER 04, 2024

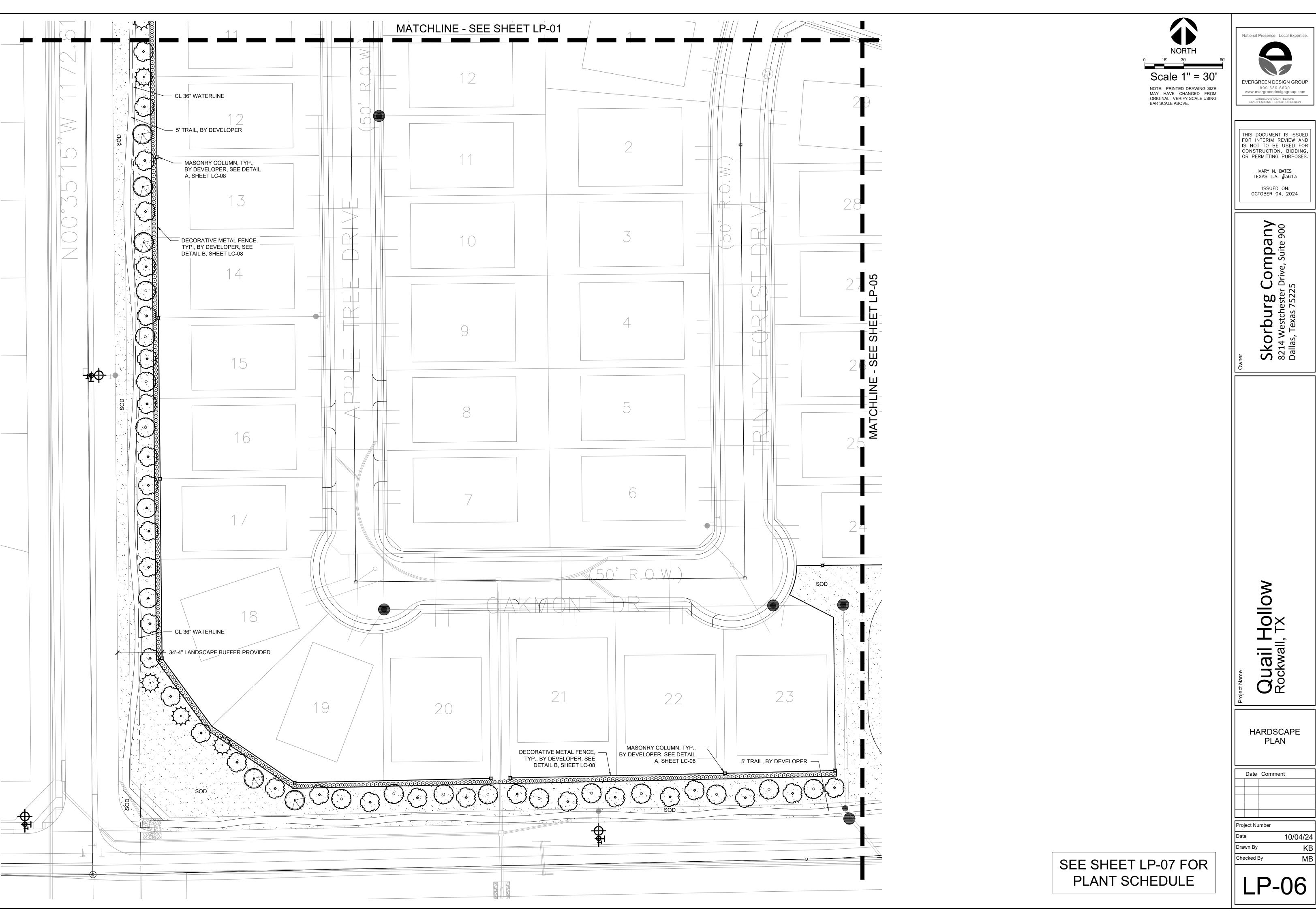
Hollow II, TX Quail F Rockwall,

HARDSCAPE PLAN

Date Comment



**EVERGREEN DESIGN GROUP** 




National Presence. Local Expertise. **EVERGREEN DESIGN GROUP** www.evergreendesigngroup.com LANDSCAPE ARCHITECTURE LAND PLANNING · IRRIGATION DESIGN

THIS DOCUMENT IS ISSUED FOR INTERIM REVIEW AND IS NOT TO BE USED FOR CONSTRUCTION, BIDDING, OR PERMITTING PURPOSES. TEXAS L.A. #3613

LANT SCHEDULE								
EES	CODE	QUANTITY	COMMON NAME	BOTANICAL NAME	CONTAINER	CALIPER	SIZE	NOTES
₹·}	CL	24	DESERT WILLOW	CHILOPSIS LINEARIS	CONT OR B & B	4"		FULL, MATCHING, SYMMETRICAL
	ID	23	POSSUMHAW HOLLY	ILEX DECIDUA	CONT OR B & B	4"		FULL, MATCHING, SYMMETRICAL
$\odot$	IV	47	YAUPON HOLLY	ILEX VOMITORIA	CONT OR B & B	4"		FULL, MATCHING, SYMMETRICAL
	MG	104	DWARF SOUTHERN MAGNOLIA	MAGNOLIA GRANDIFLORA 'LITTLE GEM'	CONT OR B & B	4"		FULL, MATCHING, SYMMETRICAL
	QS	3	SHUMARD OAK	QUERCUS SHUMARDII	CONT OR B & B	4"		FULL, MATCHING, SYMMETRICAL
$\odot$	QV	8	SOUTHERN LIVE OAK	QUERCUS VIRGINIANA	CONT OR B & B	4"		FULL, MATCHING, SYMMETRICAL
	UC	6	CEDAR ELM	ULMUS CRASSIFOLIA	CONT OR B & B	4"		FULL, MATCHING, SYMMETRICAL
•	US	4	MEXICAN BUCKEYE	UNGNADIA SPECIOSA	CONT OR B & B	4"		FULL, MATCHING, SYMMETRICAL
NAMENTAL TREES	CODE	QUANITITY	COMMON NAME	BOTANICAL NAME	CONTAINER	SIZE	SIZE	NOTES
$\bigcirc$	CL	2	DESERT WILLOW	CHILOPSIS LINEARIS	CONT OR B & B		4' HT MIN	FULL, MATCHING, SYMMETRICAL
$\odot$	LI	2	CRAPE MYRTLE	LAGERSTROEMIA INDICA	CONT OR B & B		4' HT MIN	FULL, MATCHING, SYMMETRICAL
RUBS	CODE	QUANITITY	COMMON NAME	BOTANICAL NAME	CONTAINER	SIZE	SPACING	NOTES
	cs	9	PAPAS GRASS	CORTAGERIA SELLOANA	5 GAL.	24" HT.	36" O.C.	FULL, MATCHING, SYMMETRICAL
0	DX	78	DWARF WAX MYRTLE	MYRICA PUSILLA	5 GAL.		36" O.C.	FULL, MATCHING, SYMMETRICAL
0	IC	1345	DWARF BUFORD HOLLY	ILEX CORNUTA 'DWARF BURFORD'	5 GAL.	24" HT.	36" O.C.	FULL, MATCHING, SYMMETRICAL
	MC	18	PINK MUHLY	MUHLENBERGIA CAPILLARIS	5 GAL.	24" HT.	36" O.C.	FULL, MATCHING, SYMMETRICAL
$\odot$	SG	36	AUTUMN SAGE	SALVIA GREGGII	1 GAL.	12" HT.	24" O.C.	FULL, MATCHING, SYMMETRICAL
)	CODE	QUANITITY	COMMON NAME	BOTANICAL NAME	CONTAINER	SIZE	SPACING	NOTES
SON	SOD	387,179 SF	CYNODON DACTYLON 'TIF 419'	TIF 419 BERMUDAGRASS		SOLID SOD		





Skorburg Company 8214 Westchester Drive, Suite 900 Dallas, Texas 75225

Quail Hollow Rockwall, TX

> HARDSCAPE PLAN

Date Comment

Project Number

 Date
 10/04/24

 Drawn By
 KB

 Checked By
 MB

I P-07

### PLANTING SPECIFICATIONS

#### GENERAL

- A. QUALIFICATIONS OF LANDSCAPE CONTRACTOR ALL LANDSCAPE WORK SHOWN ON THESE PLANS SHALL BE PERFORMED BY A SINGLE FIRM
- SPECIALIZING IN LANDSCAPE PLANTING. A LIST OF SUCCESSFULLY COMPLETED PROJECTS OF THIS TYPE, SIZE AND NATURE MAY BE REQUESTED BY THE OWNER FOR FURTHER QUALIFICATION MEASURES.
- THE LANDSCAPE CONTRACTOR SHALL HOLD A VALID NURSERY AND FLORAL CERTIFICATE ISSUED BY THE TEXAS DEPARTMENT OF AGRICULTURE, AS WELL AS OPERATE UNDER A COMMERCIAL PESTICIDE APPLICATOR LICENSE ISSUED BY EITHER THE TEXAS DEPARTMENT OF AGRICULTURE OR THE TEXAS STRUCTURAL PEST CONTROL BOARD.
- WORK COVERED BY THESE SECTIONS INCLUDES THE FURNISHING AND PAYMENT OF ALL MATERIALS, LABOR SERVICES FOUIPMENT LICENSES TAXES AND ANY OTHER ITEMS THAT ARE NECESSARY FOR THE EXECUTION, INSTALLATION AND COMPLETION OF ALL WORK, SPECIFIED HEREIN AND / OR SHOWN
- ON THE LANDSCAPE PLANS, NOTES, AND DETAILS. ALL WORK SHALL BE PERFORMED IN ACCORDANCE WITH ALL APPLICABLE LAWS, CODES AND REGULATIONS REQUIRED BY AUTHORITIES HAVING JURISDICTION OVER SUCH WORK, INCLUDING ALL INSPECTIONS AND PERMITS REQUIRED BY FEDERAL, STATE AND LOCAL AUTHORITIES IN SUPPLY, TRANSPORTATION AND INSTALLATION OF MATERIALS.
- THE LANDSCAPE CONTRACTOR SHALL VERIFY THE LOCATION OF ALL UNDERGROUND UTILITY LINES (WATER, SEWER, ELECTRICAL, TELEPHONE, GAS, CABLE, TELEVISION, ETC.) PRIOR TO THE START OF

#### **PRODUCTS**

- ALL MANUFACTURED PRODUCTS SHALL BE NEW. CONTAINER AND BALLED-AND-BURLAPPED PLANTS
- FURNISH NURSERY-GROWN PLANTS COMPLYING WITH ANSI Z60.1-2014. PROVIDE WELL-SHAPED, FULLY BRANCHED, HEALTHY, VIGOROUS STOCK FREE OF DISEASE, INSECTS, EGGS, LARVAE, AND DEFECTS SUCH AS KNOTS, SUN SCALD, INJURIES, ABRASIONS, AND DISFIGUREMENT. ALL PLANTS WITHIN A SPECIES SHALL HAVE SIMILAR SIZE, AND SHALL BE OF A FORM TYPICAL FOR THE SPECIES. ALL TREES SHALL BE OBTAINED FROM SOURCES WITHIN 200 MILES OF THE PROJECT SITE, AND WITH SIMILAR
- CLIMACTIC CONDITIONS. ROOT SYSTEMS SHALL BE HEALTHY, DENSELY BRANCHED ROOT SYSTEMS, NON-POT-BOUND, FREE FROM ENCIRCLING AND/OR GIRDLING ROOTS, AND FREE FROM ANY OTHER ROOT DEFECTS (SUCH AS
- TREES MAY BE PLANTED FROM CONTAINERS OR BALLED-AND-BURLAPPED (B&B), UNLESS SPECIFIED ON THE PLANTING LEGEND. BARE-ROOT TREES ARE NOT ACCEPTABLE. ANY PLANT DEEMED UNACCEPTABLE BY THE LANDSCAPE ARCHITECT OR OWNER SHALL BE
- IMMEDIATELY REMOVED FROM THE SITE AND SHALL BE REPLACED WITH AN ACCEPTBLE PLANT OF LIKE TYPE AND SIZE AT THE CONTRACTOR'S OWN EXPENSE. ANY PLANTS APPEARING TO BE UNHEALTHY EVEN IF DETERMINED TO STILL BE ALIVE. SHALL NOT BE ACCEPTED. THE LANDSCAPE ARCHITECT AND OWNER SHALL BE THE SOLE JUDGES AS TO THE ACCEPTABILITY OF PLANT MATERIAL
- 5. ALL TREES SHALL BE STANDARD IN FORM, UNLESS OTHERWISE SPECIFIED. TREES WITH CENTRAL LEADERS WILL NOT BE ACCEPTED IF LEADER IS DAMAGED OR REMOVED. PRUNE ALL DAMAGED TWIGS
- CALIPER MEASUREMENTS FOR STANDARD (SINGLE TRUNK) TREES SHALL BE AS FOLLOWS: SIX INCHES ABOVE THE ROOT FLARE FOR TREES UP TO AND INCLUDING FOUR INCHES IN CALIPER, AND TWELVE INCHES ABOVE THE ROOT FLARE FOR TREES EXCEEDING FOUR INCHES IN CALIPER.
- MULTI-TRUNK TREES SHALL BE MEASURED BY THEIR OVERALL HEIGHT, MEASURED FROM THE TOP OF THE ROOT BALL. WHERE CALIPER MEASUREMENTS ARE USED, THE CALIPER SHALL BE CALCULATED AS ONE-HALF OF THE SUM OF THE CALIPER OF THE THREE LARGEST TRUNKS. ANY TREE OR SHRUB SHOWN TO HAVE EXCESS SOIL PLACED ON TOP OF THE ROOT BALL, SO THAT
- THE ROOT FLARE HAS BEEN COMPLETELY COVERED, SHALL BE REJECTED. SOD: PROVIDE WELL-ROOTED SOD OF THE VARIETY NOTED ON THE PLANS. SOD SHALL BE CUT FROM HEALTHY, MATURE TURF WITH SOIL THICKNESS OF 3/4" TO 1". EACH PALLET OF SOD SHALL BE
- ACCOMPANIED BY A CERTIFICATE FROM SUPPLIER STATING THE COMPOSITION OF THE SOD. SEED: PROVIDE BLEND OF SPECIES AND VARIETIES AS NOTED ON THE PLANS, WITH MAXIMUM PERCENTAGES OF PURITY, GERMINATION, AND MINIMUM PERCENTAGE OF WEED SEED AS INDICATED ON PLANS. EACH BAG OF SEED SHALL BE ACCOMPANIED BY A TAG FROM THE SUPPLIER INDICATING THE
- TOPSOIL: SANDY TO CLAY LOAM TOPSOIL, FREE OF STONES LARGER THAN ½ INCH, FOREIGN MATTER,
- PLANTS, ROOTS, AND SEEDS. COMPOST: WELL-COMPOSTED, STABLE, AND WEED-FREE ORGANIC MATTER, pH RANGE OF 5.5 TO 8; MOISTURE CONTENT 35 TO 55 PERCENT BY WEIGHT; 100 PERCENT PASSING THROUGH 3/4-INCH SIEVE; SOLUBLE SALT CONTENT OF 5 TO 10 DECISIEMENS/M; NOT EXCEEDING 0.5 PERCENT INERT CONTAMINANTS AND FREE OF SUBSTANCES TOXIC TO PLANTINGS. NO MANURE OR ANIMAL-BASED PRODUCTS SHALL BE
- G. FERTILIZER: GRANULAR FERTILIZER CONSISTING OF NITROGEN, PHOSPHORUS, POTASSIUM, AND OTHER NUTRIENTS IN PROPORTIONS, AMOUNTS, AND RELEASE RATES RECOMMENDED IN A SOIL REPORT FROM A
- QUALIFIED SOIL-TESTING AGENCY (SEE BELOW). H. MULCH: SIZE AND TYPE AS INDICATED ON PLANS, FREE FROM DELETERIOUS MATERIALS AND SUITABLE AS A
- TOP DRESSING OF TREES AND SHRUBS. TREE STAKING AND GLIVING
- STAKES: 6' LONG GREEN METAL T-POSTS. GUY AND TIE WIRE: ASTM A 641, CLASS 1, GALVANIZED-STEEL WIRE, 2-STRAND, TWISTED, 0.106 INCH
- STRAP CHAFING GUARD: REINFORCED NYLON OR CANVAS AT LEAST 1-1/2 INCH WIDE, WITH GROMMETS TO PROTECT TREE TRUNKS FROM DAMAGE STEEL EDGING: PROFESSIONAL STEEL EDGING. 14 GAUGE THICK X 4 INCHES WIDE. FACTORY PAINTED DARK
- GREEN. ACCEPTABLE MANUFACTURERS INCLUDE COL-MET OR APPROVED EQUAL. M. PRE-EMERGENT HERBICIDES: ANY GRANULAR, NON-STAINING PRE-EMERGENT HERBICIDE THAT IS LABELED FOR THE SPECIFIC ORNAMENTALS OR TURF ON WHICH IT WILL BE UTILIZED. PRE-EMERGENT HERBICIDES SHALL BE APPLIED PER THE MANUFACTURER'S LABELED RATES.

# **METHODS**

 A. SOIL PREPARATION BEFORE STARTING WORK, THE LANDSCAPE CONTRACTOR SHALL VERIFY THAT THE GRADE OF ALL LANDSCAPE AREAS ARE WITHIN +/-0.1' OF FINISH GRADE. THE CONTRACTOR SHALL NOTIFY THE

OWNER IMMEDIATELY SHOULD ANY DISCREPANCIES EXIST.

- a. AFTER FINISH GRADES HAVE BEEN ESTABLISHED, CONTRACTOR SHALL HAVE SOIL SAMPLES FROM THE PROJECT'S LANDSCAPE AREAS TESTED BY AN ESTABLISHED SOIL TESTING LABORATORY. EACH SAMPLE SUBMITTED TO THE LAB SHALL CONTAIN NO LESS THAN ONE QUART OF SOIL, TAKEN FROM BETWEEN THE SOIL SURFACE AND 6" DEPTH. IF NO SAMPLE LOCATIONS ARE INDICATED ON THE PLANS, THE CONTRACTOR SHALL TAKE A MINIMUM OF THREE SAMPLES FROM VARIOUS REPRESENTATIVE LOCATIONS FOR TESTING.
- THE CONTRACTOR SHALL HAVE THE SOIL TESTING LABORATORY PROVIDE RESULTS FOR THE FOLLOWING: SOIL TEXTURAL CLASS, GENERAL SOIL FERTILITY, pH, ORGANIC MATTER CONTENT, SALT (CEC), LIME, SODIUM ADSORPTION RATIO (SAR) AND BORON CONTENT. c. THE CONTRACTOR SHALL ALSO SUBMIT THE PROJECT'S PLANT LIST TO THE LABORATORY ALONG
- WITH THE SOIL SAMPLES. d. THE SOIL REPORT PRODUCED BY THE LABORATORY SHALL CONTAIN RECOMMENDATIONS FOR THE FOLLOWING (AS APPROPRIATE): SEPARATE SOIL PREPARATION AND BACKFILL MIX RECOMMENDATIONS FOR GENERAL ORNAMENTAL PLANTS, XERIC PLANTS, TURE, AND NATIVE SEED. AS WELL AS PRE-PLANT FERTILIZER APPLICATIONS AND RECOMMENDATIONS FOR ANY OTHER SOIL RELATED ISSUES. THE REPORT SHALL ALSO PROVIDE A FERTILIZER PROGRAM FOR
- THE ESTABLISHMENT PERIOD AND FOR LONG-TERM MAINTENANCE. THE CONTRACTOR SHALL INSTALL SOIL AMENDMENTS AND FERTILIZERS PER THE SOILS REPORT RECOMMENDATIONS. ANY CHANGE IN COST DUE TO THE SOIL REPORT RECOMMENDATIONS. EITHER
- INCREASE OR DECREASE. SHALL BE SUBMITTED TO THE OWNER WITH THE REPORT. FOR BIDDING PURPOSES ONLY, THE SOIL PREPARATION SHALL CONSIST OF THE FOLLOWING TURF: INCORPORATE THE FOLLOWING AMENDMENTS INTO THE TOP 8" OF SOIL BY MEANS OF
- ROTOTILLING AFTER CROSS-RIPPING: NITROGEN STABILIZED ORGANIC AMENDMENT - 4 CU. YDS. PER 1,000 S.F. PREPLANT TURF FERTILIZER (10-20-10 OR SIMILAR, SLOW RELEASE, ORGANIC) - 15 LBS PER 1,000
- iii. "CLAY BUSTER" OR EQUAL USE MANUFACTURER'S RECOMMENDED RATE TREES, SHRUBS, AND PERENNIALS: INCORPORATE THE FOLLOWING AMENDMENTS INTO THE TOP 8" OF SOIL BY MEANS OF ROTOTILLING AFTER CROSS-RIPPING:
- NITROGEN STABILIZED ORGANIC AMENDMENT 4 CU. YDS. PER 1,000 S.F. 12-12-12 FERTILIZER (OR SIMILAR, ORGANIC, SLOW RELEASE) - 10 LBS. PER CU. YD. "CLAY BUSTER" OR EQUAL - USE MANUFACTURER'S RECOMMENDED RATE IRON SULPHATE - 2 LBS. PER CU. YD.
- 5. IN THE CONTEXT OF THESE PLANS, NOTES, AND SPECIFICATIONS, "FINISH GRADE" REFERS TO THE FINAL ELEVATION OF THE SOIL SURFACE (NOT TOP OF MULCH) AS INDICATED ON THE GRADING PLANS. a. BEFORE STARTING WORK, THE LANDSCAPE CONTRACTOR SHALL VERIFY THAT THE ROUGH GRADES OF ALL LANDSCAPE AREAS ARE WITHIN +/-0.1' OF FINISH GRADE. SEE SPECIFICATIONS
- FOR MORE DETAILED INSTRUCTION ON TURF AREA AND PLANTING BED PREPARATION. CONSTRUCT AND MAINTAIN FINISH GRADES AS SHOWN ON GRADING PLANS, AND CONSTRUCT AND MAINTAIN SLOPES AS RECOMMENDED BY THE GEOTECHNICAL REPORT. ALL LANDSCAPE AREAS SHALL HAVE POSITIVE DRAINAGE AWAY FROM STRUCTURES AT THE MINIMUM SLOPE SPECIFIED IN THE REPORT AND ON THE GRADING PLANS, AND AREAS OF POTENTIAL PONDING SHALL BE REGRADED TO BLEND IN WITH THE SURROUNDING GRADES AND ELIMINATE PONDING
- c. THE LANDSCAPE CONTRACTOR SHALL DETERMINE WHETHER OR NOT THE EXPORT OF ANY SOIL WILL BE NEEDED. TAKING INTO ACCOUNT THE ROUGH GRADE PROVIDED. THE AMOUNT OF SOIL AMENDMENTS TO BE ADDED (BASED ON A SOIL TEST, PER SPECIFICATIONS), AND THE FINISH GRADES TO BE ESTABLISHED.
- d. ENSURE THAT THE FINISH GRADE IN SHRUB AREAS IMMEDIATELY ADJACENT TO WALKS AND OTHER WALKING SURFACES, AFTER INSTALLING SOIL AMENDMENTS, IS 3" BELOW THE ADJACENT FINISH SURFACE IN ORDER TO ALLOW FOR PROPER MULCH DEPTH. TAPER THE SOIL SURFACE TO MEET FINISH GRADE, AS SPECIFIED ON THE GRADING PLANS, AT APPROXIMATELY 18" AWAY FROM THE WALKS
- e. ENSURE THAT THE FINISH GRADE IN TURF AREAS IMMEDIATELY ADJACENT TO WALKS AND OTHER WALKING SURFACES, AFTER INSTALLING SOIL AMENDMENTS, IS 1" BELOW THE FINISH SURFACE OF THE WALKS. TAPER THE SOIL SURFACE TO MEET FINISH GRADE, AS SPECIFIED ON THE GRADING PLANS, AT APPROXIMATELY 18" AWAY FROM THE WALKS.
- SHOULD ANY CONFLICTS AND/OR DISCREPANCIES ARISE BETWEEN THE GRADING PLANS, GEOTECHNICAL REPORT, THESE NOTES AND PLANS, AND ACTUAL CONDITIONS, THE CONTRACTOR SHALL IMMEDIATELY BRING SUCH ITEMS TO THE ATTENTION OF THE LANDSCAPE
- ARCHITECT, GENERAL CONTRACTOR, AND OWNER. ONCE SOIL PREPARATION IS COMPLETE, THE LANDSCAPE CONTRACTOR SHALL ENSURE THAT THERE ARE NO DEBRIS, TRASH, OR STONES LARGER THAN 1" REMAINING IN THE TOP 6" OF SOIL.

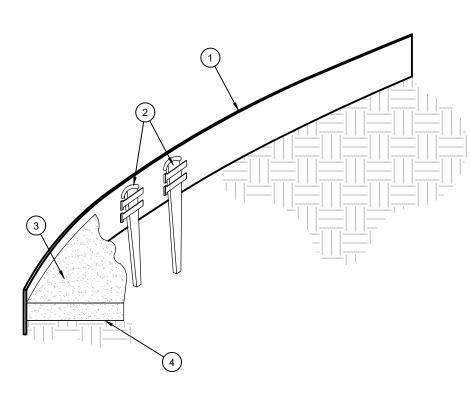
THE CONTRACTOR SHALL PROVIDE SUBMITTALS AND SAMPLES, IF REQUIRED, TO THE LANDSCAPE ARCHITECT, AND RECEIVE APPROVAL IN WRITING FOR SUCH SUBMITTALS BEFORE WORK COMMENCES. SUBMITTALS SHALL INCLUDE PHOTOS OF PLANTS WITH A RULER OR MEASURING STICK FOR SCALE, PHOTOS OR SAMPLES OF ANY REQUIRED MULCHES, AND SOIL TEST RESULTS AND PREPARATION RECOMMENDATIONS FROM THE TESTING LAB (INCLUDING COMPOST AND FERTILIZER RATES AND

TYPES, AND OTHER AMENDMENTS FOR TREE/SHRUB, TURF, AND SEED AREAS AS MAY BE

- APPROPRIATE). 3. SUBMITTALS SHALL ALSO INCLUDE MANUFACTURER CUT SHEETS FOR PLANTING ACCESSORIES SUCH AS TREE STAKES AND TIES EDGING AND LANDSCAPE FABRICS (IF ANY) WHERE MULTIPLE ITEMS ARE SHOWN ON A PAGE, THE CONTRACTOR SHALL CLEARLY INDICATE THE ITEM BEING CONSIDERED.
- C. GENERAL PLANTING REMOVE ALL NURSERY TAGS AND STAKES FROM PLANTS.
- EXCEPT IN AREAS TO BE PLANTED WITH ORNAMENTAL GRASSES, APPLY PRE-EMERGENT HERBICIDES AT THE MANUFACTURER'S RECOMMENDED RATE. TRENCHING NEAR EXISTING TREES:
- CONTRACTOR SHALL NOT DISTURB ROOTS 1-1/2" AND LARGER IN DIAMETER WITHIN THE CRITICAL ROOT ZONE (CRZ) OF EXISTING TREES, AND SHALL EXERCISE ALL POSSIBLE CARE AND PRECAUTIONS TO AVOID INJURY TO TREE ROOTS, TRUNKS, AND BRANCHES. THE CRZ IS DEFINED AS A CIRCULAR AREA EXTENDING OUTWARD FROM THE TREE TRUNK. WITH A RADIUS EQUAL TO 1' FOR EVERY 1" OF TRUNK DIAMETER-AT-BREAST-HEIGHT (4.5' ABOVE THE AVERAGE
- ALL EXCAVATION WITHIN THE CRZ SHALL BE PERFORMED USING HAND TOOLS. NO MACHINE
- EXCAVATION OR TRENCHING OF ANY KIND SHALL BE ALLOWED WITHIN THE CRZ. ALTER ALIGNMENT OF PIPE TO AVOID TREE ROOTS 1-1/2" AND LARGER IN DIAMETER. WHERE TREE ROOTS 1-1/2" AND LARGER IN DIAMETER ARE ENCOUNTERED IN THE FIELD, TUNNEL UNDER SUCH ROOTS. WRAP EXPOSED ROOTS WITH SEVERAL LAYERS OF BURLAP AND KEEP MOIST.
- CLOSE ALL TRENCHES WITHIN THE CANOPY DRIP LINES WITHIN 24 HOURS. ALL SEVERED ROOTS SHALL BE HAND PRUNED WITH SHARP TOOLS AND ALLOWED TO AIR-DRY. DO NOT USE ANY SORT OF SEALERS OR WOUND PAINTS.
- TREE PLANTING HOLES SHALL BE EXCAVATED TO MINIMUM WIDTH OF TWO TIMES THE WIDTH OF THE ROOTBALL. AND TO A DEPTH EQUAL TO THE DEPTH OF THE ROOTBALL LESS TWO TO FOUR INCHES. SCARIFY THE SIDES AND BOTTOM OF THE PLANTING HOLE PRIOR TO THE PLACEMENT OF THE TREE.
  - REMOVE ANY GLAZING THAT MAY HAVE BEEN CAUSED DURING THE EXCAVATION OF THE HOLE. 3. FOR CONTAINER AND BOX TREES, TO REMOVE ANY POTENTIALLY GIRDLING ROOTS AND OTHER ROOT DEFECTS, THE CONTRACTOR SHALL SHAVE A 1" LAYER OFF OF THE SIDES AND BOTTOM OF THE ROOTBALL OF ALL TREES JUST BEFORE PLACING INTO THE PLANTING PIT. DO NOT "TEASE" ROOTS
  - OUT FROM THE ROOTBALL. 4. INSTALL THE TREE ON UNDISTURBED SUBGRADE SO THAT THE TOP OF THE ROOTBALL IS TWO TO FOUR INCHES ABOVE THE SURROUNDING GRADE 5. BACKFILL THE TREE HOLE UTILIZING THE EXISTING TOPSOIL FROM ON-SITE. ROCKS LARGER THAN 1" DIA. AND ALL OTHER DEBRIS SHALL BE REMOVED FROM THE SOIL PRIOR TO THE BACKFILL. SHOULD

ADDITIONAL SOIL BE REQUIRED TO ACCOMPLISH THIS TASK. USE STORED TOPSOIL FROM ON-SITE OR

- IMPORT ADDITIONAL TOPSOIL FROM OFF-SITE AT NO ADDITIONAL COST TO THE OWNER. IMPORTED TOPSOIL SHALL BE OF SIMILAR TEXTURAL CLASS AND COMPOSITION IN THE ON-SITE SOIL. TREES SHALL NOT BE STAKED UNLESS LOCAL CONDITIONS (SUCH AS HEAVY WINDS OR SLOPES) REQUIRE STAKES TO KEEP TREES UPRIGHT. SHOULD STAKING BE REQUIRED. THE TOTAL NUMBER OF TREE STAKES (BEYOND THE MINIMUMS LISTED BELOW) WILL BE LEFT TO THE LANDSCAPE CONTRACTOR'S DISCRETION. SHOULD ANY TREES FALL OR LEAN, THE LANDSCAPE CONTRACTOR SHALL STRAIGHTEN THE TREE, OR REPLACE IT SHOULD IT BECOME DAMAGED. TREE STAKING SHALL
- ADHERE TO THE FOLLOWING GUIDELINES: TWO STAKES PER TREE 2-1/2"-4" TREES THREE STAKES PER TREE
- TREES OVER 4" CALIPER GUY AS NEEDED THREE STAKES PER TREE MINIMUM, QUANTITY AND POSITIONS AS MULTI-TRUNK TREES NEEDED TO STABILIZE THE TREE
- UPON COMPLETION OF PLANTING, CONSTRUCT AN EARTH WATERING BASIN AROUND THE TREE. COVER THE INTERIOR OF THE TREE RING WITH THE WEED BARRIER CLOTH AND TOPDRESS WITH MULCH (TYPE AND DEPTH PER PLANS).
- SHRUB, PERENNIAL, AND GROUNDCOVER PLANTING DIG THE PLANTING HOLES TWICE AS WIDE AND 2" LESS DEEP THAN EACH PLANT'S ROOTBALL. INSTALL THE PLANT IN THE HOLE. BACKFILL AROUND THE PLANT WITH SOIL AMENDED PER SOIL TEST
- RECOMMENDATIONS. INSTALL THE WEED BARRIER CLOTH, OVERLAPPING IT AT THE ENDS. UTILIZE STEEL STAPLES TO KEEP THE WEED BARRIER CLOTH IN PLACE. WHEN PLANTING IS COMPLETE, INSTALL MULCH (TYPE AND DEPTH PER PLANS) OVER ALL PLANTING BEDS. COVERING THE ENTIRE PLANTING AREA.
- F. SODDING SOD VARIETY TO BE AS SPECIFIED ON THE LANDSCAPE PLAN. LAY SOD WITHIN 24 HOURS FROM THE TIME OF STRIPPING. DO NOT LAY IF THE GROUND IS FROZEN. LAY THE SOD TO FORM A SOLID MASS WITH TIGHTLY FITTED JOINTS. BUTT ENDS AND SIDES OF SOD STRIPS - DO NOT OVERLAP STAGGER STRIPS TO DESET JOINTS IN ADJACENT COLIRSES.
- 4 ROLL THE SOD TO ENSURE GOOD CONTACT OF THE SOD'S ROOT SYSTEM WITH THE SOIL 5. WATER THE SOD THOROUGHLY WITH A FINE SPRAY IMMEDIATELY AFTER PLANTING TO OBTAIN AT
- LEAST SIX INCHES OF PENETRATION INTO THE SOIL BELOW THE SOD. G. HYDROMULCHING 1. TURF HYDROMULCH MIX (PER 1,000 SF) SHALL BE AS FOLLOWS:
  - WINTER MIX (OCTOBER 1 MARCH 31) 50# CELLULOSE FIBER MULCH P# UNHULLED BERMUDA SEED
  - # ANNUAL RYE SEED 15# 15-15-15 WATER SOLUBLE FERTILIZER
  - 50# CELLULOSE FIBER MULCH
- HULLED BERMUDA SEED 15# 15-15-15 WATER SOLUBLE FERTILIZER
- 2. SEED HYDROMULCH MIX (PER 1,000 SF) SHALL BE AS FOLLOWS: 50# CELLULOSE FIBER MULCH
- 15# 15-15-15 WATER SOLUBLE FERTILIZER SEED RATE PER LEGEND
- ALL SEED SHALL BE DRILL SEEDED AT THE RATES SHOWN ON THE PLANS, WITH A HYDROMULCH MIX APPLIED AFTER SEEDING.
- THE HYDROMULCH MIX (PER 1.000 SF) SHALL BE AS FOLLOWS: 50# CELLULOSE FIBER MULCH
- 15# 15-15-15 WATER SOLUBLE FERTILIZER 4# ORGANIC BINDER
- MULCH
- 1. INSTALL MULCH TOPDRESSING, TYPE AND DEPTH PER MULCH NOTE, IN ALL PLANTING AREAS AND TREE RINGS. 2. DO NOT INSTALL MULCH WITHIN 6" OF TREE ROOT FLARE AND WITHIN 24" OF HABITABLE STRUCTURES, EXCEPT AS MAY BE NOTED ON THESE PLANS. MULCH COVER WITHIN 6" OF CONCRETE WALKS AND CURBS SHALL NOT PROTRUDE ABOVE THE FINISH SURFACE OF THE WALKS AND CURBS. MULCH
- COVER WITHIN 12" OF WALLS SHALL BE AT LEAST 3" LOWER THAN THE TOP OF WALL. 1. DURING LANDSCAPE PREPARATION AND PLANTING, KEEP ALL PAVEMENT CLEAN AND ALL WORK AREAS
- IN A NEAT, ORDERLY CONDITION. DISPOSED LEGALLY OF ALL EXCAVATED MATERIALS OFF THE PROJECT SITE. K. INSPECTION AND ACCEPTANCE
- 1. UPON COMPLETION OF THE WORK, THE LANDSCAPE CONTRACTOR SHALL PROVIDE THE SITE CLEAN, FREE OF DEBRIS AND TRASH, AND SUITABLE FOR USE AS INTENDED. THE LANDSCAPE CONTRACTOR SHALL THEN REQUEST AN INSPECTION BY THE OWNER TO DETERMINE FINAL ACCEPTABILITY. 2. WHEN THE INSPECTED PLANTING WORK DOES NOT COMPLY WITH THE CONTRACT DOCUMENTS, THE LANDSCAPE CONTRACTOR SHALL REPLACE AND/OR REPAIR THE REJECTED WORK TO THE OWNER'S SATISFACTION WITHIN 24 HOURS.
- THE LANDSCAPE MAINTENANCE PERIOD WILL NOT COMMENCE UNTIL THE LANDSCAPE WORK HAS BEEN RE-INSPECTED BY THE OWNER AND FOUND TO BE ACCEPTABLE. AT THAT TIME, A WRITTEN NOTICE OF FINAL ACCEPTANCE WILL BE ISSUED BY THE OWNER, AND THE MAINTENANCE AND GUARANTEE PERIODS WILL COMMENCE.
- LANDSCAPE MAINTENANCE THE LANDSCAPE CONTRACTOR SHALL BE RESPONSIBLE FOR THE MAINTENANCE OF ALL WORK SHOWN ON THESE PLANS FOR 90 DAYS BEYOND FINAL ACCEPTANCE OF ALL LANDSCAPE WORK BY THE OWNER. LANDSCAPE MAINTENANCE SHALL INCLUDE WEEKLY SITE VISITS FOR THE FOLLOWING ACTIONS (AS APPROPRIATE): PROPER PRUNING, RESTAKING OF TREES, RESETTING OF PLANTS THAT HAVE SETTLED, MOWING AND AERATION OF LAWNS, WEEDING, RESEEDING AREAS WHICH HAVE NOT GERMINATED WELL, TREATING FOR INSECTS AND DISEASES, REPLACEMENT OF MULCH, REMOVAL OF LITTER, REPAIRS TO THE IRRIGATION SYSTEM DUE TO FAULTY PARTS AND/OR WORKMANSHIP, AND THE APPROPRIATE WATERING OF ALL PLANTINGS. THE LANDSCAPE CONTRACTOR SHALL MAINTAIN THE IRRIGATION SYSTEM IN PROPER WORKING ORDER, WITH SCHEDULING ADJUSTMENTS BY SEASON
- TO MAXIMIZE WATER CONSERVATION. SHOULD SEEDED AND/OR SODDED AREAS NOT BE COVERED BY AN AUTOMATIC IRRIGATION SYSTEM. THE LANDSCAPE CONTRACTOR SHALL BE RESPONSIBLE FOR WATERING THESE AREAS AND OBTAINING A FULL HEALTHY STAND OF PLANTS AT NO ADDITIONAL COST TO THE OWNER TO ACHIEVE FINAL ACCEPTANCE AT THE END OF THE MAINTENANCE PERIOD, ALL OF THE FOLLOWING
- CONDITIONS MUST OCCUR-THE LANDSCAPE SHALL SHOW ACTIVE, HEALTHY GROWTH (WITH EXCEPTIONS MADE FOR SEASONAL DORMANCY). ALL PLANTS NOT MEETING THIS CONDITION SHALL BE REJECTED AND REPLACED BY HEALTHY PLANT MATERIAL PRIOR TO FINAL ACCEPTANCE ALL HARDSCAPE SHALL BE CLEANED PRIOR TO FINAL ACCEPTANCE.
- SODDED AREAS MUST BE ACTIVELY GROWING AND MUST REACH A MINIMUM HEIGHT OF 1 1/2 INCHES BEFORE FIRST MOWING. HYDROMULCHED AREAS SHALL SHOW ACTIVE, HEALTHY GROWTH. BARE AREAS LARGER THAN TWELVE SQUARE INCHES MUST BE RESODDED OR RESEEDED (AS APPROPRIATE) PRIOR TO FINAL ACCEPTANCE. ALL SODDED TURF SHALL BE NEATLY MOWED. M. WARRANTY PERIOD, PLANT GUARANTEE AND REPLACEMENTS
- THE LANDSCAPE CONTRACTOR SHALL GUARANTEE ALL TREES, SHRUBS, PERENNIALS, SOD, SEEDED/HYDROMULCHED AREAS, AND IRRIGATION SYSTEMS FOR A PERIOD OF ONE YEAR FROM THE DATE OF THE OWNER'S FINAL ACCEPTANCE (90 DAYS FOR ANNUAL PLANTS). THE CONTRACTOR SHALL REPLACE, AT HIS OWN EXPENSE AND TO THE SATISFACTION OF THE OWNER, ANY PLANTS WHICH DIE IN THAT TIME, OR REPAIR ANY PORTIONS OF THE IRRIGATION SYSTEM WHICH OPERATE IMPROPERLY. 2. AFTER THE INITIAL MAINTENANCE PERIOD AND DURING THE GUARANTEE PERIOD, THE LANDSCAPE CONTRACTOR SHALL ONLY BE RESPONSIBLE FOR REPLACEMENT OF PLANTS WHEN PLANT DEATH
- CANNOT BE ATTRIBUTED DIRECTLY TO OVERWATERING OR OTHER DAMAGE BY HUMAN ACTIONS. PROVIDE A MINIMUM OF (2) COPIES OF RECORD DRAWINGS TO THE OWNER UPON COMPLETION OF WORK. A RECORD DRAWING IS A RECORD OF ALL CHANGES THAT OCCURRED IN THE FIELD AND THAT ARE DOCUMENTED THROUGH CHANGE ORDERS, ADDENDA, OR CONTRACTOR/CONSULTANT DRAWING MARKUPS.



- (1) ROLLED-TOP STEEL EDGING PER PLANS.
- (2) TAPERED STEEL STAKES. (3) MULCH, TYPE AND DEPTH PER PLANS. (4) FINISH GRADE.
- 1) INSTALL EDGING SO THAT STAKES WILL BE ON INSIDE OF PLANTING BED. BOTTOM OF EDGING SHALL BE BURIED A MINIMUM OF 1" BELOW FINISH GRADE 3) TOP OF MULCH SHALL BE 1" LOWER THAN TOP OF EDGING.

DISTANCE PER PLAN

(2) MULCH LAYER

(4) TURF (WHERE SHOWN ON PLAN).

(1) TYPICAL WALKWAY OR PAVING

TYPICAL PLANTING AREA

TYPICAL CURB AND GUTTER

1) INSTALL ROOT BARRIERS NEAR ALL

NEWLY-PLANTED TREES THAT ARE LOCATED

WITHIN FIVE (5) FEET OF PAVING OR CURBS.

2) BARRIERS SHALL BE LOCATED IMMEDIATELY

USE ROOT BARRIERS OF A TYPE THAT

COMPLETELY ENCIRCLE THE ROOTBALL

ADJACENT TO HARDSCAPE. UNDER NO

CIRCUMSTANCES SHALL THE CONTRACTOR

LINEAR ROOT BARRIER MATERIAL. SEE

PLANTING NOTES FOR TYPE AND

MANUFACTURER'S SPECIFICATIONS.

MANUFACTURER. INSTALL PER

TREE TRUNK

TREE CANOPY

(3) PLANT.

PLANTING AT PARKING AREA

ROOT BARRIER - PLAN VIEW

OPEN LANDSCAPE

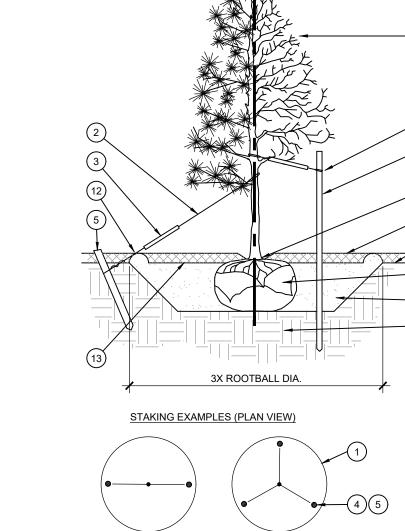
**PARKWAY** 

OR ISLAND

24" MIN. TO EDGE

OF MATURE CANOPY





CONIFEROUS

NON-CONIFEROUS

SCALE: NOT TO SCALE

PREVAILING

PREVAILING

WINDS

- (1) TREE CANOPY. CINCH-TIES (24" BOX/2" CAL. TREES AND SMALLER) OR 12 GAUGE GAI VANIZED WIRE WITH NYI ON TREE STRAPS AT TREE AND STAKE (36" BOX/2.5" CAL. TREES AND LARGER). SECURE TIES OR STRAPS TO TRUNK JUST ABOVE LOWEST MAJOR BRANCHES
- (3) 24" X 3/4" P.V.C. MARKERS OVER WIRES.

ational Presence. Local Expertise

**EVERGREEN DESIGN GROUP** 

800.680.6630

THIS DOCUMENT IS ISSUED

FOR INTERIM REVIEW AND

IS NOT TO BE USED FOR

CONSTRUCTION, BIDDING

OR PERMITTING PURPOSES.

MARY N. BATES

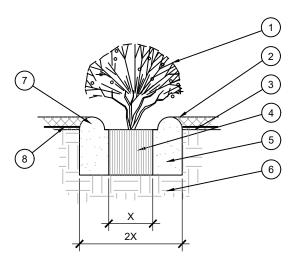
TEXAS L.A. #3613

ISSUED ON:

OCTOBER 04, 2024

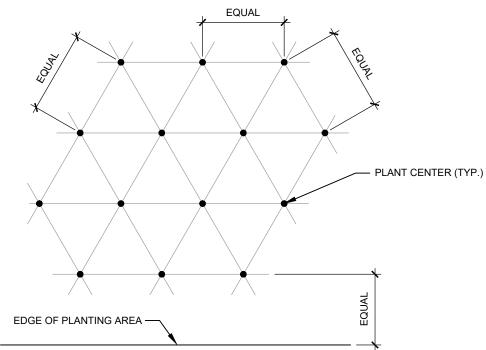
www.evergreendesigngroup.co

- (4) GREEN STEEL T-POSTS. EXTEND POSTS 12" MIN. INTO UNDISTURBED SOIL.
- PRESSURE-TREATED WOOD DEADMAN, TWO PER TREE (MIN.). BURY OUTSIDE OF PLANTING PIT AND 18" MIN. INTO UNDISTURBED SOIL.
- (6) TRUNK FLARE
- 7) MULCH, TYPE AND DEPTH PER PLANS. DO NOT PLACE MULCH WITHIN 6" OF TRUNK.
- (8) FINISH GRADE
- 9) ROOT BALL.
- 10) BACKFILL. AMEND AND FERTILIZE ONLY AS RECOMMENDED IN SOIL FERTILITY ANALYSIS.
- (11) UNDISTURBED NATIVE SOIL.
- (12) 4" HIGH EARTHEN WATERING BASIN.
- (13) FINISH GRADE.
- SCARIFY SIDES OF PLANTING PIT PRIOR TO SETTING TREE. REMOVE EXCESS SOIL APPLIED ON TOP OF THE ROOTBALL THAT COVERS THE ROOT FLARE. THE PLANTING HOLE DEPTH SHALL BE SUCH THAT THE ROOTBALL RESTS ON UNDISTURBED SOIL, AND THE
- ROOT FLARE IS 2"-4" ABOVE FINISH GRADE. FOR B&B TREES, CUT OFF BOTTOM 1/3 OF WIRE BASKET BEFORE PLACING TREE IN HOLE, CUT OFF AND REMOVE REMAINDER OF BASKET AFTER TREE IS SET IN HOLE, REMOVE ALL NYLON TIES, TWINE, ROPE, AND OTHER PACKING MATERIAL. REMOVE AS MUCH
- BURLAP FROM AROUND ROOTBALL AS IS PRACTICAL. REMOVE ALL NURSERY STAKES AFTER PLANTING. 5. FOR TREES 36" BOX/2.5" CAL. AND LARGER, USE THREE STAKES OR DEADMEN (AS APPROPRIATE), SPACED EVENLY AROUND TREE.
- 6 STAKING SHALL BE TIGHT ENOUGH TO PREVENT TRUNK FROM BENDING, BUT LOOSE ENOUGH TO ALLOW SOME TRUNK MOVEMENT



- (1) SHRUB, PERENNIAL, OR ORNAMENTAL GRASS.
- 2) MULCH, TYPE AND DEPTH PER PLANS. PLACE NO MORE THAN 1" OF MULCH WITHIN 6" OF PLANT CENTER.
- (3) FINISH GRADE
- (4) ROOT BALL.
- (5) BACKFILL, AMEND AND FERTILIZE ONLY AS
- (6) UNDISTURBED NATIVE SOIL.
- (7) 3" HIGH EARTHEN WATERING BASIN.
- (8) WEED FABRIC UNDER MULCH.

SHRUB AND PERENNIAL PLANTING



NOTE: ALL PLANTS SHALL BE PLANTED AT EQUAL TRIANGULAR SPACING (EXCEPT WHERE SHOWN ON PLANS AS INFORMAL GROUPINGS). REFER TO PLANT LEGEND FOR SPACING DISTANCE BETWEEN PLANTS.

1) STEP 1: DETERMINE TOTAL PLANTS FOR THE AREA WITH THE FOLLOWING FORMULA: TOTAL AREA / AREA DIVIDER = TOTAL PLANTS PLANT SPACING AREA DIVIDER

2) STEP 2: SUBTRACT THE ROW (S) OF PLANTS THAT WOULD OCCUR AT THE EDGE OF THE PLANTED AREA WITH THE FOLLOWING FORMULA: TOTAL PERIMETER LENGTH / PLANT SPACING = TOTAL PLANT SUBTRACTION

**EXAMPLE:** PLANTS AT 18" O.C. IN 100 SF PLANTING AREA, 40 LF PERIMETER STEP 1: 100 SF/1.95 = 51 PLANTS STEP 2: 51 PLANTS - (40 LF / 1.95 = 21 PLANTS) = 30 PLANTS TOTAL

0 ail kwall

> **HARDSCAPE** PLAN

Date Comment

roject Number 10/04/24 Drawn By

Checked By



**TO:** Planning and Zoning Commission

DATE: May 13, 2025
APPLICANT: James Jackson

CASE NUMBER: Z2025-017; Specific Use Permit for a Church/House of Worship at 670 Stodghill Road

#### **SUMMARY**

Hold a public hearing to discuss and consider a request by James Jackson on behalf of Eastridge Church of Christ for the approval of a <u>Specific Use Permit (SUP)</u> for a <u>Church/House of Worship</u> on a 15.159-acre parcel of land identified as a portion of Lot 1, Block A, Rockwall Lakeside Church of Christ Addition, City of Rockwall, Rockwall County, Texas, zoned Agricultural (AG) District, situated within the FM-549 Overlay (FM-549 OV) District, addressed as 670 N. Stodghill Road, and take any action necessary.

#### **BACKGROUND**

The subject property was annexed into the City of Rockwall on March 16, 1998 by *Ordinance No. 98-10* (i.e. Case No. A1998-001). At the time of annexation, the subject property was zoned Agricultural (AG) District and has remained zoned Agricultural (AG) District since annexation. On March 1, 2004, the City Council approved *Ordinance No. 04-16* (i.e. Case No. Z2004-004) for a Conditional Use Permit (CUP) for a *House of Worship/Church*, a preliminary plat (i.e. Case No. P2004-003), and a site plan (i.e. Case No. SP2004-001) for the subject property. Following these approvals, a *Final Plat* (i.e. Case No. P2004-020) was adopted on May 17, 2004 and established the subject property as Lot 1, Block A, Rockwall Lakeside Church of Christ Addition. The site plan (i.e. Case No. SP2004-004) allowed for the construction of a church on an agriculturally zoned property, and the conditional use permit (i.e. Case No. Z2004-004) allowed an institutional use within an Agricultural (AG) District, which is essentially the same request the applicant is inquiring for today. If the applicant's request were to be approved then it would supersede *Ordinance No. 04-16*. On August 27, 2024, the Planning and Zoning Commission approved an *Exception* (i.e. Case No. MIS2024-017) to allow a front yard fence on the subject property. Currently on the subject property is a 54,766 SF church and a 50,000 SF parking lot.

#### **PURPOSE**

The applicant -- James Jackson -- is requesting the approval of a <u>Specific Use Permit (SUP)</u> to allow for an expansion of an existing <u>Church/House</u> of <u>Worship</u> within an <u>Agricultural</u> (AG) District on the subject property.

#### ADJACENT LAND USES AND ACCESS

The subject property is addressed as 670 Stodghill Road. The land uses adjacent to the subject property are as follows:

North: Directly north of the subject property are three (3) parcels of land (i.e. 2855, 2785, & 2705 Rolling Meadows Drive) developed with single-family homes. North of this is Rolling Meadows Drive, which is identified as a R2 (i.e. residential, two [2] lane, undivided roadway) on the Master Thoroughfare Plan contained in the OURHometown Vision 2040 Comprehensive Plan. Beyond this is the remainder of the Rolling Meadows Estates Subdivision, which consists of 18-residential lots and has been in existence since October 20, 1997. All of these properties are zoned Single-Family Estate District 4.0 (SFE-4).

South: Directly south of the subject property is one (1) parcel of land (i.e. 588 Stodghill Road) zoned Agricultural (AG) District and two (2) parcels of land (i.e. 552 & 556 Stodghill Road) zoned Single-Family Estate 1.5 District (SFE-1.5). South of this are four (4) parcels of land (i.e. 516 & 544 Stodghill and 2155 & 2165 Airport Road) zoned

Agricultural (AG) District, three (3) parcels of land (*i.e.* 2067, 2075, 2101 Airport Road) zoned Single-Family 1 (SF-1) District, and one (1) parcel of land (*i.e.* 2065 Airport Road) zoned Single-Family 16 (SF-16) District. All of these properties are developed with single-family homes with the exception of one (1) vacant lot (*i.e.* 2065 Airport Road). Following this is Airport Road, which is identified as an M4U (*i.e.* major collector, four [4] lane, undivided roadway) on the Master Thoroughfare Plan contained in the OURHometown Vision 2040 Comprehensive Plan.

<u>East</u>: Directly south of the subject property is the Corporate Limit for the City of Rockwall. Beyond this is Stodghill Road, which is identified as a A4D (*i.e. arterial, four [4] lane, divided roadway*) on the Master Thoroughfare Plan contained in the OURHometown Vision 2040 Comprehensive Plan.

<u>West</u>: Directly west of the subject property is the Ridgecrest Subdivision, which consists of 45 residential lots and has been in existence since December 22, 2016. All of these properties are zoned Planned Development District 81 (PD-81). West of this is the Greenlee Subdivision, which consists of 21 residential lots and has been in existence since September 25, 1972. Beyond this is the Airport Acres Subdivision, which consists of 20 residential lots and has been in existence since June 15, 1984. All of these properties are zoned Single-Family 10 (SF-10) District.

MAP 1: LOCATION MAP
YELLOW: SUBJECT PROPERTY



#### CHARACTERISTICS OF THE REQUEST

The applicant has submitted an application and a concept plan requesting a Specific Use Permit (SUP) for the expansion of an existing *Church/House of Worship* on the subject property. According to the Rockwall Central Appraisal District (RCAD) there is an existing 54,766 SF church and 50,000 SF parking lot situated on the subject property. The applicant's letter details that the proposed expansion will be approximately 31,500 SF and will consist of class rooms and offices. The proposed concept plan also details the proposed locations for parking and the existing access drives surrounding the property. Additionally, the previously approved site plan indicated that 299 parking spaces would be provided with the construction of Phase 1 on the subject property. The current concept plan includes an additional 100 parking spaces, which should meet the requirements outlined in Table 5, *Parking Requirement Schedule*, of Article 06, *Parking and Loading*, in the Unified

Development Code (UDC) for the proposed expansion. Specifically, the expansion includes 5,000 square feet of office space, requiring 17 parking spaces (*i.e.* at a ratio of 1 space per 300 square feet of building area), leaving 83 remaining spaces to serve the proposed 26,500 square feet of classroom space.

#### **CONFORMANCE WITH THE CITY'S CODES**

Subsection 02.02(C), *Institutional and Community Service Land Uses*, of Article 13, *Definitions*, of the Unified Development Code (UDC), defines a *Church/House of Worship* as "(a) facility or area primarily used for religious gatherings, ceremonies, and worship services. It typically includes a sanctuary or worship hall, administrative offices, classrooms for religious education, and often ancillary facilities such as a fellowship hall, kitchen, and parking lot. These facilities serve as places for spiritual practice, community gatherings, and religious observance for adherents of a particular faith or denomination." In this case, the applicant's proposed use falls under this classification. According to the *Permissible Use Charts* contained in Article 04, *Permitted Uses*, of the Unified Development Code (UDC), a *Church/House of Worship* land use is permitted by Specific Use Permit (SUP) in an Agricultural (AG) District. The Specific Use Permit (SUP) process allows "...discretionary consideration of certain uses that would typically be considered incompatible within certain locations of a zoning district, but may become compatible with the addition of special provisions, conditions or restrictions." Staff should point out that there is currently an existing *Church/House of Worship* already located at 670 N. Stodghill Road that was constructed in 2005; however, the expansion proposed by the applicant consists of a new buildings and future offices that were not originally identified on the Conditional Use Permit (SUP) approved in 2004 and these new improvements must be reviewed by the Planning and Zoning Commission and City Council.

#### **OURHOMETOWN VISION 2040 COMPREHENSIVE PLAN**

According to the *Land Use Plan* contained in the OURHometown Vision 2040 Comprehensive Plan, the subject is situated within the <u>Central District</u>. The OURHometown Vision 2040 Comprehensive Plan describes the <u>Central District</u> as being "... composed of a wide range of land uses that vary from single-family to industrial." In this case, the applicant is requesting to construct an expansion to an existing *Church/House of Worship*. Given this, the applicant's proposal appears to meet the intent of the district. That being said, this is a discretionary decision for the City Council pending a recommendation from the Planning and Zoning Commission.

#### **NOTIFICATIONS**

On April 18, 2025, staff mailed 35 notices to property owners and occupants within 500-feet of the subject property. In addition, staff notified The Rolling Meadows Estates Homeowner's Association (HOA), which is the only Homeowners Association (HOA) or Neighborhood Organization within 1,500-feet of the subject property participating in the Neighborhood Notification Program. Additionally, staff posted a sign on the subject property, and advertised the public hearings in the Rockwall Herald Banner as required by the Unified Development Code (UDC). At this time, staff has received one (1) notice in opposition to the applicant's request.

#### **CONDITIONS OF APPROVAL**

If the Planning and Zoning Commission chooses to recommend approval of the applicant's request for a Specific Use Permit (SUP) for a *Church/House of Worship* within an Agricultural (AG) District, then staff would propose the following conditions of approval:

- (1) The proposed *Church/House of Worship* shall conform to the Concept Plan depicted in *Exhibit 'B'* of the Specific Use Permit (SUP) ordinance; and.
- (2) The subject property shall be required to submit and receive approval for a site plan and replat prior to the issuance of a building permit; and,
- (3) Any construction resulting from the approval of this zoning change shall conform to the requirements set forth by the Unified Development Code (UDC), the International Building Code (IBC), the Rockwall Municipal Code of Ordinances, city adopted engineering and fire codes and with all other applicable regulatory requirements administered and/or enforced by the state and federal government.



# **DEVELOPMENT APPLICATION**

City of Rockwall Planning and Zoning Department 385 S. Goliad Street Rockwall, Texas 75087

STAFF USE ONLY	3
----------------	---

PLANNING & ZONING CASE NO.

<u>MOTE:</u> THE APPLICATION IS NOT CONSIDERED ACCEPTED BY THE CITY UNTIL THE PLANNING DIRECTOR AND CITY ENGINEER HAVE SIGNED BELOW.

DIRECTOR OF PLANNING:

CITY ENGINEER:

PROPERTY INFORMATION PLEASE PRINT]  ADDRESS  SUBDIVISION  CURRENT ZONING  PROPED ZONING  PROPOSED ZONING  STE PLAN AND PLATTING INFORMATION PLEASE PRINT]  CURRENT ZONING  CURRENT ZONING  STE PLAN AND PLATTING INFORMATION PLEASE PRINT]  CURRENT ZONING  STE PLAN AND PLATTING INFORMATION PLEASE PRINT]  CURRENT ZONING  PROPOSED ZONING  STE PLAN AND PLATTING INFORMATION PLEASE PRINT]  CURRENT ZONING  CURRENT ZONING  CURRENT ZONING  STE PLAN AND PLATTING INFORMATION PLEASE PRINT]  CURRENT ZONING  CURRENT ZONING  ACCURRENT ZONING  CURRENT ZONI	PLEASE CHECK THE APPROPRIATE BOX BELOW TO INDICATE THE TYPE OF DEVELOPMENT REQUEST [SELECT ONLY ONE BOX]:					
The Plans and Plats by Checking this box you acknowledge that due to the Passage of History With Regard to 175 And Parts by Checking this Box you acknowledge that due to the Provided on the development calendar will result for 175 And Fassage of History Provided on the development calendar will result for 175 And Fassage Of History Provided on the development calendar will result for 175 And Fassage Of History Provided on the development calendar will result for 175 And Fassage Of History Provided on the development calendar will result for 175 And Fassage Of History Provided On the development calendar will result for 175 And Fassage Of History Provided On the development calendar will result for 175 And Fassage Of History Provided On the development calendar will result for 175 And Fassage Of History Provided On the development calendar will result for 175 And Fassage Of History Provided On the development calendar will result for 175 And Fassage Of History Provided On the development calendar will result for 175 And Fassage Of History Provided On the development calendar will result for 175 And Fassage Of History Provided On the development calendar will result for 175 And Fassage Of History Provided On the development calendar will result for 175 And Fassage Of History Provided On the development calendar will result for 175 And Fassage Of History Provided On the development calendar will result for 175 And Fassage Of History Provided On the development calendar will result for 175 And Fassage Of History Provided On the development calendar will result for 175 And Fassage Of History Provided On the development of 175 And Fassage Of History Provided On the development of 175 And Fassage Of History Provided On the development of 175 And Fassage Of History Provided On the development of 175 And Fassage Of History Provided On the Office On this the History Provided On the Office On this the History Provided On the Office On this the History Provided On the Office On the Office On the Office On this the History	☐ MASTER PLAT☐ PRELIMINARY☐ FINAL PLAT (\$:☐ REPLAT (\$300.☐ AMENDING OR	(\$100.00 + \$15.00 ACRE) 1 PLAT (\$200.00 + \$15.00 AC 300.00 + \$20.00 ACRE) 1 00 + \$20.00 ACRE) 1 MINOR PLAT (\$150.00)	RE) <sup>1</sup>	ZONING APPLICATION FEES:  ZONING CHANGE (\$200.00 + \$15.00 ACRE) 1  SPECIFIC USE PERMIT (\$200.00 + \$15.00 ACRE) 1  PD DEVELOPMENT PLANS (\$200.00 + \$15.00 ACRE) 1  OTHER APPLICATION FEES:  TREE REMOVAL (\$75.00)		
ADDRESS SUBDIVISION  GENERAL LOCATION  ZONING, SITE PLAN AND PLATTING INFORMATION IPLEASE PRINT]  CURRENT ZONING  PROPOSED ZONING  GURENT ZONING  ACREAGE  SUP  PROPOSED USE  Church  PROPOSED USE  Church  PROPOSED USE  Church  Church  PROPOSED USE  Church  PROPOSED USE  Church  CONTACT PERSON  ADDRESS  CONTACT PERSON  ADDRESS  CITY, STATE & ZIP  PHONE  E-MAIL  CITY, STATE & ZIP  CITY, STATE & ZIP  PHONE  E-MAIL  CITY, STATE & ZIP  CITY, STATE & ZIP  PHONE  E-MAIL  CITY, STATE & ZIP  COWNER] THE UNDERSIGNED, WHO  STATED THE INFORMATION TO BE THE PRICASED OF THIS APPLICATION ALL INFORMATION SUMMITTED HEBENIS TRUE MO CORRECT, AND THE APPLICATION FOR PRICABLE AND DEFENDED TO PRODUCE ANY COPYRICHED TO THE PRIBLE OF THE STATE AND DEFENDED TO PRODUCE ANY COPYRICHED TO THE PRIBLE OF THE CITY OF RODONING THE INFORMATION SUMMITTED HEBENIS TRUE MO CORRECT, AND THE APPLICATION IS SUPECIFICATION IS SUPPLICATION IN SUMMITTED HEBENIS TRUE MO CORRECT, AND THE APPLICATION IS SUPPLICATI	☐ SITE PLAN (\$250.00 + \$20.00 ACRE) 1			1: IN DETERMINING THI PER ACRE AMOUNT. F 2: A \$1,000.00 FEE WI INVOLVES CONSTRUC	OR REQUESTS ON LESS THAN ONE ACR LL BE ADDED TO THE APPLICATION	É, ROUND UP TO ONE (1) ACRE. FEE FOR ANY REQUEST THAT
SUBDIVISION  ZONING, SITE PLAN AND PLATTING INFORMATION [PLEASE PRINT]  CURRENT ZONING  ACREAGE  PROPOSED ZONING  ACREAGE  ACREAG	PROPERTY INFO	ORMATION [PLEASE PR	INT			
SUBDIVISION  ZONING, SITE PLAN AND PLATTING INFORMATION [PLEASE PRINT]  CURRENT ZONING  ACREAGE  PROPOSED ZONING  ACREAGE  ACREAG	ADDRES	s 670	Hw4 35	76		
CONTACT PERSON  ADDRESS  CITY, STATE & ZIP  PHONE  E-MAIL  NOTARY VERIFICATION (REQUIRED)  BEFORE ME, THE UNDERSIGNED AUTHORITY, ON THIS DAY PERSONALLY APPEARED  DEFORE ME, THE UNDERSIGNED AUTHORITY, ON THIS DAY PERSONALLY APPEARED  DEFORE ME, THE UNDERSIGNED AUTHORITY, ON THIS DAY PERSONALLY APPEARED  DEFORE ME, THE UNDERSIGNED AUTHORITY, ON THIS DAY PERSONALLY APPEARED  OWNER)  NOTARY VERIFICATION (REQUIRED)  DEFORE ME, THE UNDERSIGNED AUTHORITY, ON THIS DAY PERSONALLY APPEARED  DEFORE ME, THE UNDERSIGNED AUTHORITY, ON THIS DAY PERSONALLY APPEARED  OWNER)  NOTARY VERIFICATION (REQUIRED)  DEFORE ME, THE UNDERSIGNED AUTHORITY, ON THIS DAY PERSONALLY APPEARED  DEFORE ME, THE UNDERSIGNED AUTHORITY, ON THIS DAY PERSONALLY APPEARED  OWNER)  NOTARY VERIFICATION (REQUIRED)  DEFORE ME, THE UNDERSIGNED AUTHORITY, ON THIS DAY PERSONALLY APPEARED  DEFORE ME, THE UNDERSIGNED AUTHORITY, ON THIS DAY PERSONALLY APPEARED  OWNER)  NOTARY VERIFICATION (REQUIRED)  DEFORE ME, THE UNDERSIGNED AUTHORITY, ON THIS DAY PERSONALLY APPEARED  OWNER)  NOTARY VERIFICATION (REQUIRED)  DEFORE ME, THE UNDERSIGNED AUTHORITY, ON THIS DAY PERSONALLY APPEARED  OWNER)  NOTARY VERIFICATION (REQUIRED)  DEFORMENT ON ON THIS APPLICATION TO BE TIFUE AND CERTIFIED THE FOLLOWING:  10 MERCE THAT THE CITY OF ROCKWALL ON THIS THE APPLICATION FOR DEFONDED ON NEW PROPRIED TO PERMITTED TO PERMOLECE ANY CONFIRMENTON SUBMITTED TO PERMOLECE ANY CONFIR	SUBDIVISIO				LOT	BLOCK
CURRENT USE  PROPOSED ZONING  ACREAGE  JOTS ICURRENTI  LOTS IPROPOSED USE  CHURCH  PROPOSED USE  LOTS PROPOSED  LOTS	GENERAL LOCATIO	N				
PROPOSED ZONING  ACREAGE  ACRE	ZONING, SITE P	LAN AND PLATTING	INFORMATION [PLEASE F	PRINT]		
PROPOSED ZONING  ACREAGE  ACRE	CURRENT ZONING	AG		CURRENT USE	Church	
ACREAGE 5./5 9 LOTS [CURRENT] LOTS [PROPOSED]    SITE PLANS AND PLATS: BY CHECKING THIS BOX YOU ACKNOWLEDGE THAT DUE TO THE PASSAGE OF HB3167 THE CITY NO LONGER HAS FLEXIBILITY WITH REGARD TO ITS APPROVAL PROCESS, AND FAILURE TO ADDRESS ANY OF STAFF'S COMMENTS BY THE DATE PROVIDED ON THE DEVELOPMENT CALENDAR WILL RESULT IN THE DENNAL OF YOUR CASE.  OWNER/APPLICANT/AGENT INFORMATION [PLEASE PRINTICHECK THE PRIMARY CONTACTIORIGINAL SIGNATURES ARE REQUIRED],  DOWNER COST OF THE CONTACT PERSON  ADDRESS  CITY, STATE 8 ZIP  CITY, STATE 8 ZIP  PHONE  E-MAIL	PROPOSED ZONING	5 UP		PROPOSED USE	A	
REGARD TO ITS APPROVAL PROCESS, AND FAILURE TO ADDRESS ANY OF STAFF'S COMMENTS BY THE DATE PROVIDED ON THE DEVELOPMENT CALENDAR WILL RESULT IN THE DENIAL OF YOUR CASE.  OWNER/APPLICANT/AGENT INFORMATION [PLEASE PRINTICHECK THE PRIMARY CONTACTIONIGINAL SIGNATURES ARE REQUIRED].  OWNER CONTACT PERSON  ADDRESS  CITY, STATE & ZIP  PHONE  E-MAIL  CONTACT PERSON  ADDRESS  CITY, STATE & ZIP  PHONE  E-MAIL  CITY, STATE & ZIP  PHONE  E-MAIL  CONTACT PERSON  ADDRESS  CITY, STATE & ZIP  PHONE  E-MAIL  CONTACT PERSON  ADDRESS  CITY, STATE & ZIP  PHONE  E-MAIL  CONTACT PERSON  ADDRESS  CITY, STATE & ZIP  PHONE  E-MAIL  CONTACT PERSON  ADDRESS  CITY, STATE & ZIP  PHONE  E-MAIL  CONTACT PERSON  I CONTACT PERSON  I CONTACT PERSON  CITY, STATE & ZIP  PHONE  E-MAIL  E-MAIL  CONTACT PERSON  I COVER THE COST OF THIS APPLICATION, HAS BEEN PAID TO THE CITY OF ROCKWALL ON THIS THE  DAY OF  TO COVER THE COST OF THIS APPLICATION, IN ASSEEN PAID TO THE CITY OF ROCKWALL ON THIS THE  DAY OF  SUBMITTED IN CONJUNCTION WITH THIS APPLICATION, IF SUCH REPRODUCTION IS ASSOCIATED OR IN RESPONSE TO A REQUEST FOR PUBLIC INFORMATION  SUBMITTED IN CONJUNCTION WITH THIS APPLICATION, IF SUCH REPRODUCTION IS ASSOCIATED OR IN RESPONSE TO A REQUEST FOR PUBLIC INFORMATION  SUBMITTED IN CONJUNCTION WITH THIS APPLICATION TO THE PUBLIC. THE CITY IS ALSO AUTHORIZED AND PERMITTED TO PROVIDE  NOTARY PUBLIC, STATE OF TEXES  OWNER'S SIGNATURE  OWNER'S SIGNATURE  OWNER'S SIGNATURE  DAY OF MARKET  DAY OF MARKET  AND THE DAY OF PUBLIC INFORMATION  NOTARY PUBLIC, STATE OF TEXES  COUNT EXPICES UPS. SCALE OF TEXES  NOTARY PUBLIC, STATE OF TEXES  COUNT EXPICES UPS. SCALE OF TEXES  NOTARY PUBLIC, STATE OF TEXES  COUNT EXPICES UPS. SCALE OF TEXES  COUNT EXPICES UPS. S	ACREAG	15.15	LOTS [CURRENT]			
CONTACT PERSON ADDRESS ADDRESS ADDRESS CITY, STATE & ZIP PHONE E-MAIL	REGARD TO ITS	APPROVAL PROCESS, AND I				
CONTACT PERSON ADDRESS ADDRESS ADDRESS ADDRESS CITY, STATE & ZIP PHONE E-MAIL	OWNER/APPLIC	ANT/AGENT INFOR	MATION [PLEASE PRINT/CHEC	K THE PRIMARY CONT.	ACT/ORIGINAL SIGNATURES ARI	EREQUIRED],
CONTACT PERSON ADDRESS ADDRESS ADDRESS ADDRESS CITY, STATE & ZIP PHONE E-MAIL	<b>☑</b> OWNER	East vidge	Church of Christ	APPLICANT (		
CITY, STATE & ZIP  PHONE  E-MAIL  E-MA	CONTACT PERSON		Co	ONTACT PERSON	Janesy	tackson
PHONE E-MAIL	ADDRESS			ADDRESS	1085 Hide	levlokesus
PHONE E-MAIL	CITY STATE 9 7ID			NITY CTATE 8 71D 1	DI. IIT	175584
NOTARY VERIFICATION [REQUIRED]  BEFORE ME, THE UNDERSIGNED AUTHORITY, ON THIS DAY PERSONALLY APPEARED IS THE UNDERSIGNED AUTHORITY, ON THIS DAY PERSONALLY APPEARED IS THE UNDERSIGNED, WHO STATED THE INFORMATION ON THIS APPLICATION TO BE TRUE AND CERTIFIED THE FOLLOWING:  "I HEREBY SERJIFY THAT I AM THE OWNER FOR THE PURPOSE OF THIS APPLICATION, HAS BEEN PAID TO THE CITY OF ROCKWALL ON THIS THE DAY OF TO COVER THE COST OF THIS APPLICATION, HAS BEEN PAID TO THE CITY OF ROCKWALL ON THIS THE DAY OF INFORMATION CONTAINED WITHIN THIS APPLICATION TO THE PUBLIC. THE CITY IS ALSO AUTHORIZED AND PERMITTED TO REPRODUCE ANY COPYRIGHTED INFORMATION SUBMITTED IN CONJUNCTION WITH THIS APPLICATION, IF SUCH REPRODUCTION IS ASSOCIATED OR IN RESPONSE TO A REQUEST FOR PUBLIC INFORMATION."  GIVEN UNDER MY HAND AND SEAL OF OFFICE ON THIS THE DAY OF MARKET DAY OF MARKET DAY OF TOWNS OF TOWNS OF TOWNS OF THE SERVICES OF 20-2025.  MOLLY RACHELLE, IRBY  NOTATION OF THE PUBLIC STATE DAY OF MARKET DAY OF TOWNS OF TOWNS OF THE SERVICES OF 20-2025.				1	Jockwall /	EU171
NOTARY VERIFICATION [REQUIRED]  BEFORE ME, THE UNDERSIGNED AUTHORITY, ON THIS DAY PERSONALLY APPEARED  "I HEREBY CERTIFY THAT I AM THE OWNER FOR THE PURPOSE OF THIS APPLICATION, ALL INFORMATION SUBMITTED HEREIN IS TRUE AND CORRECT; AND THE APPLICATION FEE OF  TO COVER THE COST OF THIS APPLICATION, HAS BEEN PAID TO THE CITY OF ROCKWALL ON THIS THE  DAY OF  10 BY SIGNING THIS APPLICATION, I AGREE THAT THE CITY OF ROCKWALL (I.E. "CITY") IS AUTHORIZED AND PERMITTED TO PROVIDE INFORMATION CONTAINED WITHIN THIS APPLICATION, IF SUCH REPRODUCTION IS ASSOCIATED OR IN RESPONSE TO A REQUEST FOR PUBLIC INFORMATION."  GIVEN UNDER MY HAND AND SEAL OF OFFICE ON THIS THE  DAY OF  NOLLY RACHELLE, IRBY				100	lebizek52	640 /4 Loo. Ca
TO COVER THE COST OF THIS APPLICATION, HAS BEEN PAID TO THE CITY OF ROCKWALL ON THIS THE DAY OF NOTIFICATION OF THE COST OF THIS APPLICATION, I AGREE THAT THE CITY OF ROCKWALL (I.E. "CITY") IS AUTHORIZED AND PERMITTED TO PROVIDE INFORMATION CONTAINED WITHIN THIS APPLICATION TO THE PUBLIC. THE CITY IS ALSO AUTHORIZED AND PERMITTED TO REPRODUCE ANY COPYRIGHTED INFORMATION SUBMITTED IN CONJUNCTION WITH THIS APPLICATION, IF SUCH REPRODUCTION IS ASSOCIATED OR IN RESPONSE TO A REQUEST FOR PUBLIC INFORMATION."  GIVEN UNDER MY HAND AND SEAL OF OFFICE ON THIS THE H DAY OF MARKET 20 25  OWNER'S SIGNATURE  OWNER'S SIGNATURE  OWNER'S SIGNATURE	NOTARY VERIFICATION [REQUIRED]  BEFORE ME, THE UNDERSIGNED AUTHORITY, ON THIS DAY PERSONALLY APPEARED MIGHT WALKET [OWNER] THE UNDERSIGNED, WHO					
GIVEN UNDER MY HAND AND SEAL OF OFFICE ON THIS THE 4 DAY OF MARCH 20 25  OWNER'S SIGNATURE DELICATION OF THE STATE OF THE SEA OF THE STATE OF THE SEA OF T	5 7d 1 -		E COST OF THIS APPLICATION, HAS B GNING THIS APPLICATION, I AGREE T	EEN PAID TO THE CITY ( THAT THE CITY OF ROCI	OF ROCKWALL ON THIS THE KWALL (I.E. "CITY") IS AUTHORIZEL	DAY OF DAND PERMITTED TO PROVIDE
OWNER'S SIGNATURE District State of Texas Comm. Expires 09-20-2025						
OWNER'S SIGNATURE Comm. Expires .09-20-2025	GIVEN UNDER MY HAND		IS THE 4 DAY OF MAR	Ut 20 25	MC Notar	LLY RACHELLE IRBY y Public, State of Texas
	MOTADV DI IDI IO IAI AND		11 1 1 1 1 1 1 1 1 1 1 1 1 1 1 1 1 1 1		Com	m_Expires_09-20-2025





# City of Rockwall Planning & Zoning Department 385 S. Goliad Street

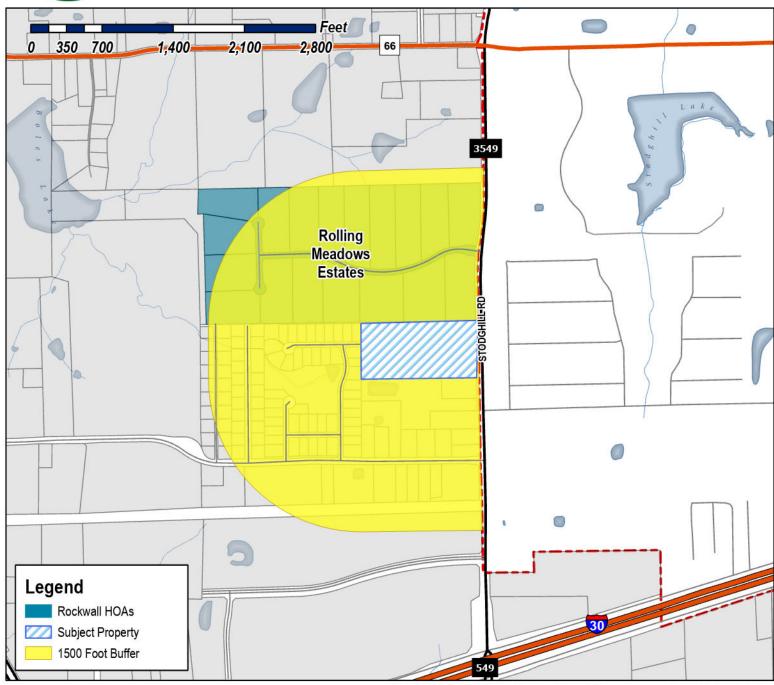
Planning & Zoning Department 385 S. Goliad Street Rockwall, Texas 75087 (P): (972) 771-7745 (W): www.rockwall.com The City of Rockwall GIS maps are continually under development and therefore subject to change without notice. While we endeavor to provide timely and accurate information, we make no guarantees. The City of Rockwall makes no warranty, express or implied, including warranties of merchantability and fitness for a particular purpose. Use of the information is the sole responsibility of the user.





The City of Rockwall GIS maps are continually under development and therefore subject to change without notice. While we endeavor to provide timely and accurate information, we make no guarantees. The City of Rockwall makes no warranty, express or implied, including warranties of merchantability and fitness for a particular purpose. Use of the information is the sole responsibility of the user.





Case Number: Z2025-017

Case Name: Specific Use Permit for a

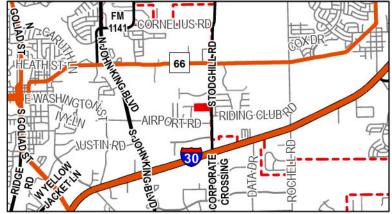
House of Worship

Case Type: Zoning

**Zoning**: Agricultural (AG) District **Case Address**: 670 Stodghill Road

Date Saved: 4/11/2025

For Questions on this Case Call (972) 771-7745



From: Zavala, Melanie

Cc: Miller, Ryan; Lee, Henry; Ross, Bethany; Guevara, Angelica

Subject: Neighborhood Notification Program [Z2025-017]

Date: Wednesday, April 23, 2025 3:25:05 PM

 Date:
 Wednesday, April 23, 2025 3:25:05 PM

 Attachments:
 Public Notice (04.17.2025).pdf

HOA Map (04.17.2025).pdf

#### HOA/Neighborhood Association Representative:

Per your participation in the <u>Neighborhood Notification Program</u>, you are receiving this notice to inform your organization that a zoning case has been filed with the City of Rockwall that is located within 1,500-feet of the boundaries of your neighborhood. As the contact listed for your organization, you are encouraged to share this information with the residents of your subdivision. Please find the attached map detailing the property requesting to be rezoned in relation to your subdivision boundaries. Additionally, below is the summary of the zoning case that will be published in the Rockwall Herald Banner on <u>Friday</u>, <u>April 25</u>, <u>2025</u>. The Planning and Zoning Commission will hold a public hearing on <u>Tuesday</u>, <u>May 13</u>, <u>2025 at 6:00 PM</u>, and the City Council will hold a public hearing on <u>Monday</u>, <u>May 19</u>, <u>2025 at 6:00 PM</u>. Both hearings will take place at 6:00 PM at City Hall, 385 S. Goliad, Rockwall, TX 75087.

All interested parties are encouraged to submit public comments via email to <a href="Planning@rockwall.com">Planning@rockwall.com</a> at least 30 minutes in advance of the meeting. Please include your name, address, and the case number your comments are referring to. These comments will be read into the record during each of the public hearings. Additional information on all current development cases can be found on the City's website: <a href="https://sites.google.com/site/rockwallplanning/development/development-cases">https://sites.google.com/site/rockwallplanning/development/development-cases</a>.

Z2025-017: SUP for a House of Worship

Hold a public hearing to discuss and consider a request by James Jackson on behalf of Eastridge Church of Christ for the approval of a <u>Specific Use Permit (SUP)</u> for a Church/House of Worship on a 15.159-acre parcel of land identified as a portion of Lot 1, Block A, Rockwall Lakeside Church of Christ Addition, City of Rockwall, Rockwall County, Texas, zoned Agricultural (AG) District, situated within the FM-549 Overlay (FM-549 OV) District, addressed as 670 N. Stodghill Road, and take any action necessary.

Thank you,

Melanie Zavala

Planning & Zoning Coordinator | Planning Dept. | City of Rockwall 385 S. Goliad Street | Rockwall, TX 75087

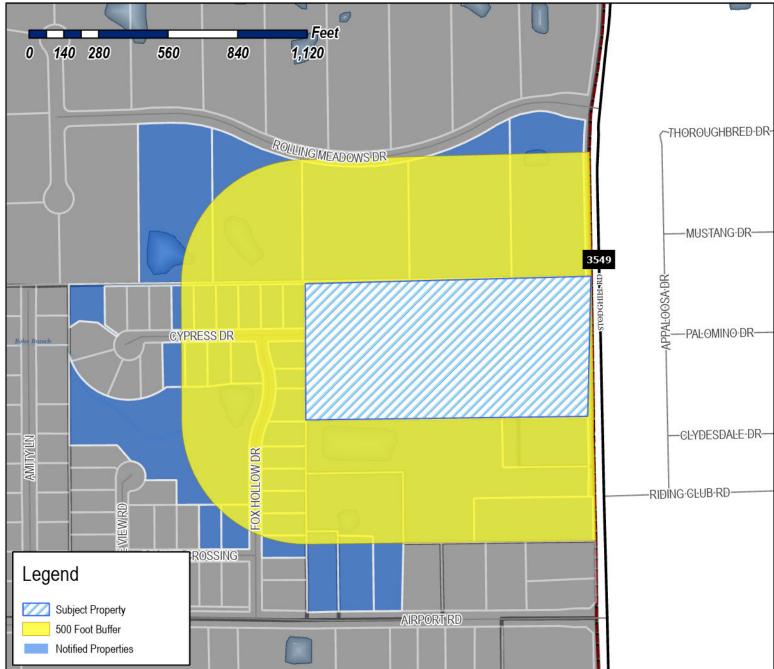
Planning & Zoning Rockwall

972-771-7745 Ext. 6568



The City of Rockwall GIS maps are continually under development and therefore subject to change without notice. While we endeavor to provide timely and accurate information, we make no guarantees. The City of Rockwall makes no warranty, express or implied, including warranties of merchantability and fitness for a particular purpose. Use of the information is the sole responsibility of the user.





Case Number: Z2025-017

Case Name: Specific Use Permit (SUP)

for a House of Worship

Case Type: Zoning

**Zoning:** Agricultural (AG) District

Case Address: 670 Stodghill Road

Date Saved: 4/11/2025

For Questions on this Case Call: (972) 771-7745



RIDGECREST HOMEOWNERS ASSOCIATION INC 1024 S Greenville Ave Ste 230 Allen, TX 75002 RESIDENT 2065 AIRPORT RD ROCKWALL, TX 75087 DANIEL FAMILY TRUST GERZIM DANIEL & JENIS GERZIM - CO-TRUSTEES 2067 AIRPORT RD ROCKWALL, TX 75087

EPTON JEREMY L & KRISTI LYNN HELMER 2075 Airport Rd Rockwall, TX 75087 EVANS GARY L & BECKY 2585 ROLLING MEADOWS DR ROCKWALL, TX 75087 SCARBOROUGH THOMAS M AND KRISTINE B 2614 CYPRESS DR ROCKWALL, TX 75087

SHARKEY LOGAN & LACEY 2615 COYOTE XING ROCKWALL, TX 75087 MULLINS AUDREY M AND DAVID J 2617 CYPRESS DRIVE ROCKWALL, TX 75087 PATE THUY LANCASTER AND MARC JASON 2618 CYPRESS DRIVE ROCKWALL, TX 75087

DE MEYER GUILAUME & JIRAPORN HEEPKAEW 2619 COYOTE CROSSING ROCKWALL, TX 75087 JACOBS REVOCABLE LIVING TRUST 2621 CYPRESS DR ROCKWALL, TX 75087 PEDROZA EDGAR S AND MELISSA R 2622 CYPRESS DR ROCKWALL, TX 75087

HANSEN FRED A AND MARY CAMPBELL 2625 CYPRESS DRIVE ROCKWALL, TX 75087 DONNA ORR PROTECTION TRUST
DONNA ORR - TRUSTEE
2625 Rolling Meadows Dr
Rockwall, TX 75087

MAHAFDHAH LIVING TRUST
BASIL MAHAFDHAH AND DUNIA ALSROUJITRUSTEES
2626 CYPRESS DRIVE
ROCKWALL, TX 75087

HOLLON MICHAEL AND PATTI JO 2629 CYPRESS DRIVE ROCKWALL, TX 75087 RICHARDSON HERNDON JR AND KIMBERLY RENEE 2701 CYPRESS DRIVE ROCKWALL, TX 75087

GARCIA DAVID ALBERTO & SARAH BETH 2705 CYPRESS DRIVE ROCKWALL, TX 75087

MELNICK JEFFREY CREIGHTON AND ANN YARROLL- MELNICK 2705 ROLLING MEADOWS DR ROCKWALL, TX 75087

THOMPSON BENJAMIN KYLE III & JESSICA 2785 ROLLING MEADOWS DR ROCKWALL, TX 75087 DUVALL ERIC A AND TRISHA J 2855 ROLLING MEADOWS DR ROCKWALL, TX 75087

VALDERAS HECTOR AND DIANE M 301 FOX HOLLOW DRIVE ROCKWALL, TX 75087 JOHNSON THOMAS L AND PEGGY M 307 FOX HOLLOW DR ROCKWALL, TX 75087 SPARLING KIRK D AND DARLA 311 FOX HOLLOW DR ROCKWALL, TX 75087

RESIDENT 312 FOX HOLLOW DR ROCKWALL, TX 75087 PLUNK TIMOTHY D AND CHRISTY A 315 FOX HOLLOW DRIVE ROCKWALL, TX 75087 LAPEYROLERIE ANDRE J & PAMELA A 319 FOX HOLLOW DR. ROCKWALL, TX 75087

HEIDMAN ANGELA DAWN AND JOHN SCOTT 323 FOX HOLLOW DR ROCKWALL, TX 75087 NEWHOUSE SCOTT & LINDSAY 327 FOX HOLLOW DR ROCKWALL, TX 75087 LAMB JESSICA LAUREN AND SUZANNE KATHLEEN ROBINSON 331 FOX HOLLOW DR ROCKWALL, TX 75087 RESIDENT 552 N FM3549 STODGHILL RD ROCKWALL, TX 75087 2024 J LARSON REVOCABLE TRUST JUDY KAY LARSON - TRUSTEE 556 N STODGHILL RD ROCKWALL, TX 75087

RESIDENT 588 STODGHILL RD ROCKWALL, TX 75087

LAKESIDE CHURCH OF CHRIST OF ROCKWALL 670 STODGHILL ROAD ROCKWALL, TX 75087 MAYNARD VON & CAROLYM PO BOX 838 FATE, TX 75132 Property Owner and/or Resident of the City of Rockwall:

You are hereby notified that the City of Rockwall Planning and Zoning Commission and City Council will consider the following application:

#### Z2025-017: Specific Use Permit (SUP) for a House of Worship

Hold a public hearing to discuss and consider a request by James Jackson on behalf of Eastridge Church of Christ for the approval of a <u>Specific Use Permit (SUP)</u> for a *Church/House of Worship* on a 15.159-acre parcel of land identified as a portion of Lot 1, Block A, Rockwall Lakeside Church of Christ Addition, City of Rockwall, Rockwall County, Texas, zoned Agricultural (AG) District, situated within the FM-549 Overlay (FM-549 OV) District, addressed as 670 N. Stodghill Road, and take any action necessary.

For the purpose of considering the effects of such a request, the Planning and Zoning Commission will hold a public hearing on <u>Tuesday, May 13, 2025 at 6:00 PM</u>, and the City Council will hold a public hearing on <u>Monday, May 19, 2025 at 6:00 PM</u>. These hearings will be held in the City Council Chambers at City Hall, 385 S. Goliad Street.

As an interested property owner, you are invited to attend these meetings. If you prefer to express your thoughts in writing please return the form to:

#### Angelica Guevara

Rockwall Planning and Zoning Dept. 385 S. Goliad Street Rockwall, TX 75087

You may also email your comments to the Planning Department at planning@rockwall.com. If you choose to email the Planning Department please include your name and address for identification purposes.

Your comments must be received by Monday, May 19, 2025 at 4:00 PM to ensure they are included in the information provided to the City Council.

Sincerely,

Ryan Miller, AICP

Director of Planning & Zoning





	MORE INFORMATION ON THIS CASE CAN BE FOUND AT: https://sites.google.com/site/rockwallplanning/development/development-cases
	PLEASE RETURN THE BELOW FORM
Case No.	Z2025-017: Specific Use Permit (SUP) for a House of Worship
Please pl	ace a check mark on the appropriate line below:
□lami	n favor of the request for the reasons listed below.
□lamo	opposed to the request for the reasons listed below.
Name	
Address	

Tex. Loc. Gov. Code, Sec. 211.006 (d) If a proposed change to a regulation or boundary is protested in accordance with this subsection, the proposed change must receive, in order to take effect, the affirmative vote of at least three-fourths of all members of the governing body. The protest must be written and signed by the owners of at least 20 percent of either: (1) the area of the lots or land covered by the proposed change; or (2) the area of the lots or land immediately adjoining the area covered by the proposed change and extending 200 feet from that area.

PLEASE SEE LOCATION MAP OF SUBJECT PROPERTY ON THE BACK OF THIS NOTICE

# PUBLIC NOTICE

CITY OF ROCKWALL
PLANNING AND ZONING DEPARTMENT
PHONE: (972) 771-7745
EMAIL: PLANNING@ROCKWALL.COM

Property Owner and/or Resident of the City of Rockwall:

You are hereby notified that the City of Rockwall Planning and Zoning Commission and City Council will consider the following application:

Z2025-017: Specific Use Permit (SUP) for a House of Worship

Hold a public hearing to discuss and consider a request by James Jackson on behalf of Eastridge Church of Christ for the approval of a <u>Specific Use Permit (SUP)</u> for a <u>Church/House of Worship</u> on a 15.159-acre parcel of land identified as a portion of Lot 1, Block A, Rockwall Lakeside Church of Christ Addition, City of Rockwall, Rockwall County, Texas, zoned Agricultural (AG) District, situated within the FM-549 Overlay (FM-549 OV) District, addressed as 670 N. Stodghill Road, and take any action necessary.

For the purpose of considering the effects of such a request, the Planning and Zoning Commission will hold a public hearing on <u>Tuesday, May 13, 2025 at 6:00 PM</u>, and the City Council will hold a public hearing on <u>Monday, May 19, 2025 at 6:00 PM</u>. These hearings will be held in the City Council Chambers at City Hall, 385 S. Goliad Street.

As an interested property owner, you are invited to attend these meetings. If you prefer to express your thoughts in writing please return the form to:

Angelica Guevara Rockwall Planning and Zoning Dept. 385 S. Goliad Street Rockwall, TX 75087

You may also email your comments to the Planning Department at planning@rockwall.com. If you choose to email the Planning Department please include your name and address for identification purposes.

Your comments must be received by Monday, May 19, 2025 at 4:00 PM to ensure they are included in the information provided to the City Council.

Sincerely,

Ryan Miller, AICP Director of Planning & Zoning USE THIS OR CODE TO GO DIRECTLY TO THE WEBSITE



MORE INFORMATION ON THIS CASE CAN BE FOUND AT: https://sites.google.com/site/rockwallplanning/development/development-cases

Case No. Z2025-017: Specific Use Permit (SUP) for a House of Worship

Please place a check mark on the appropriate line below:

I am in favor of the request for the reasons listed below.

PLEASE RETURN THE BELOW FORM

I am opposed to the request for the reasons listed below.

Traffic already cuts through my neighborhood on Sundays & Wednesdays. Our area alreadyhar issues with water run off & more concrete will only make that problem

Name:

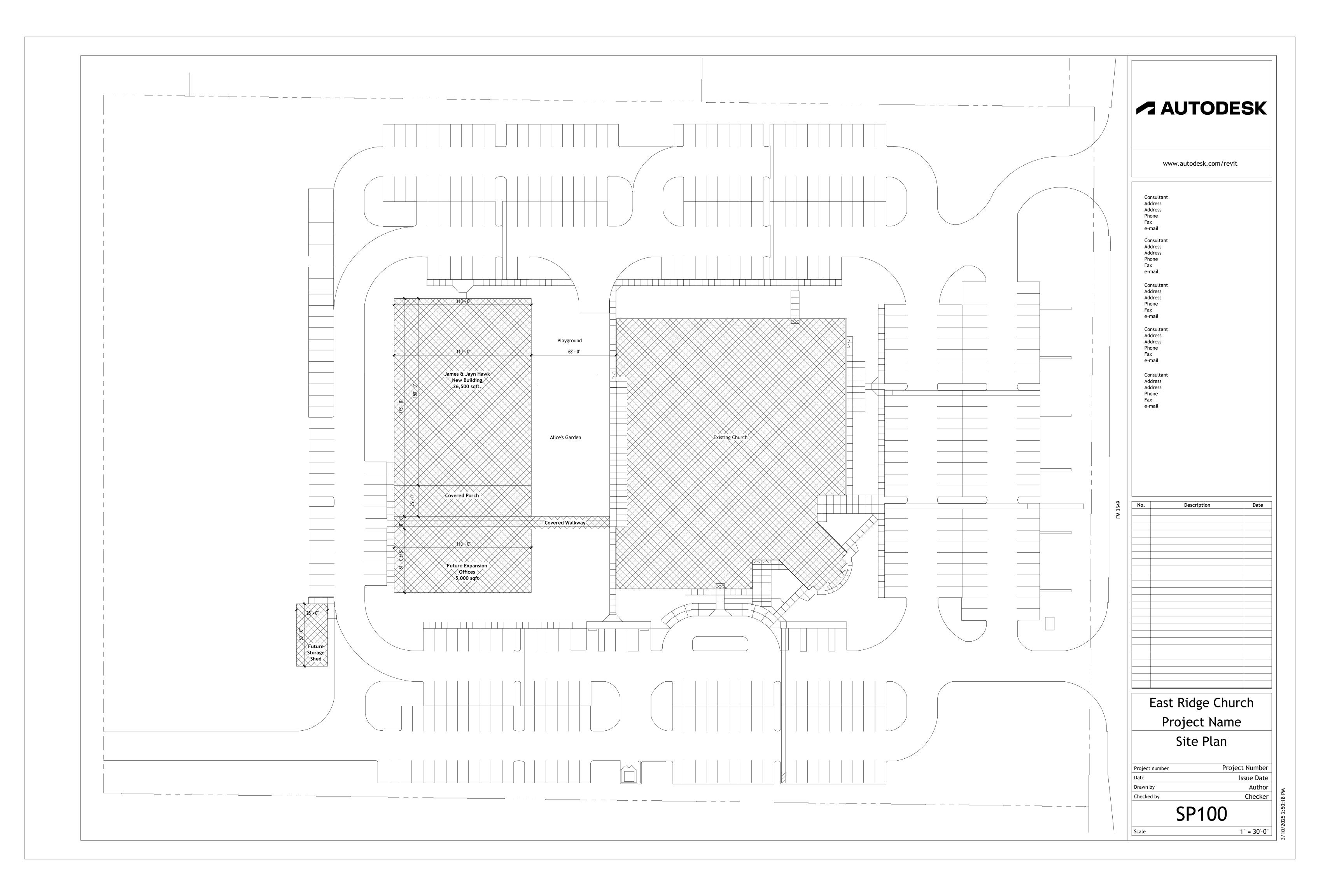
Christy Hester

Address:

465 Fox Hollow Rockwall Tx 75087

Tex. Loc. Gov. Code, Sec. 211.006 (d) If a proposed change to a regulation or boundary is protested in accordance with this subsection, the proposed change must receive, in order to take effect, the affirmative vote of at least three-fourths of all members of the governing body. The protest must be written and signed by the owners of at least 20 percent of either: (1) the area of the lots or land covered by the proposed change; or (2) the area of the lots or land immediately adjoining the area covered by the proposed change and extending 200 feet from that area.

PLEASE SEE LOCATION MAP OF SUBJECT PROPERTY ON THE BACK OF THIS NOTICE



#### **CITY OF ROCKWALL**

#### ORDINANCE NO. <u>25-XX</u>

#### SPECIFIC USE PERMIT NO. S-XXX

AN ORDINANCE OF THE CITY COUNCIL OF THE CITY OF ROCKWALL, TEXAS, SUPERSEDING ORDINANCE NO. 04-16, AND AMENDING THE UNIFIED DEVELOPMENT CODE [ORDINANCE NO. 20-02] OF THE CITY OF ROCKWALL, TEXAS, AS PREVIOUSLY AMENDED, SO AS TO GRANT A SPECIFIC USE PERMIT (SUP) TO ALLOW A CHURCH/HOUSE OF WORSHIP ON A 15.159-ACRE PARCEL OF LAND IDENTIFIED AS A PORTION OF LOT 1, BLOCK A, ROCKWALL LAKESIDE CHURCH OF CHRIST ADDITION, CITY OF ROCKWALL, ROCKWALL COUNTY, TEXAS; PROVIDING FOR SPECIAL CONDITIONS; PROVIDING FOR A PENALTY OR FINE NOT TO EXCEED THE SUM OF TWO THOUSAND DOLLARS (\$2,000.00) FOR EACH OFFENSE; PROVIDING FOR A SEVERABILITY CLAUSE; PROVIDING FOR A REPEALER CLAUSE; PROVIDING FOR AN EFFECTIVE DATE.

WHEREAS, a request has been made by James Jackson on behalf of Eastridge Church of Christ for the approval of a <u>Specific Use Permit (SUP)</u> for a <u>Church/House of Worship</u> on a 15.159-acre parcel of land identified as a portion of Lot 1, Block A, Rockwall Lakeside Church of Christ Addition, City of Rockwall, Rockwall County, Texas, zoned Agricultural (AG) District, situated within the FM-549 Overlay (FM-549 OV) District, addressed as 670 N. Stodghill Road, and being more specifically described and depicted in <u>Exhibit</u> 'A' of this ordinance, which herein after shall be referred to as the <u>Subject Property</u> and incorporated by reference herein; and

WHEREAS, the Planning and Zoning Commission of the City of Rockwall and the governing body of the City of Rockwall, in compliance with the laws of the State of Texas and the ordinances of the City of Rockwall, have given the requisite notices by publication and otherwise, and have held public hearings and afforded a full and fair hearing to all property owners generally, and to all persons interested in and situated in the affected area and in the vicinity thereof, the governing body in the exercise of its legislative discretion has concluded that the Unified Development Code [Ordinance No. 20-02] of the City of Rockwall should be amended as follows:

NOW, THEREFORE, BE IT ORDAINED BY THE CITY COUNCIL OF THE CITY OF ROCKWALL, TEXAS:

**SECTION 1.** That the approval of this ordinance shall supersede all requirements approved by *Ordinance No. 04-16*; and

**SECTION 2.** That the *Subject Property* shall be used and developed only in the manner and for the purposes described in this Specific Use Permit (SUP) ordinance and as specifically set forth in Subsection 01.01, *Land Use Schedule*, of Article 04, *Permissible Uses*, and Subsection 02.01, *Agricultural District*, and Subsection 03.01, *General Residential District Standards*, of Article 05, *District Development Standards*, of the Unified Development Code [*Ordinance No. 20-02*] of the City of Rockwall -- as heretofore amended and may be amended in the future -- and with the following conditions:

#### 2.1 OPERATIONAL CONDITIONS

The following conditions pertain to the operation of a *Church/House of Worship* on the *Subject Property* and conformance to these requirements is necessary for continued operations:

- 1) The proposed *Church/House of Worship* shall conform to the *Site Plan* depicted in *Exhibit 'B'* of this ordinance.
- 2) The subject property will need to be replatted prior to the issuance of a Building Permit.

#### 2.2 COMPLIANCE

Approval of this ordinance in accordance with Subsection 02.02, *Specific Use Permits (SUP)*, of Article 11, *Development Applications and Review Procedures*, of the Unified Development Code (UDC) will require the *Subject Property* to comply with the following:

- 1) Upon obtaining a *Certificate of Occupancy (CO)*, should the business owner operating under the guidelines of this ordinance fail to meet the minimum operational requirements set forth herein and outlined in the Unified Development Code (UDC), the City may (after proper notice) initiate proceedings to revoke the Specific Use Permit (SUP) in accordance with Subsection 02.02(F), *Revocation*, of Article 11, *Development Applications and Review Procedures*, of the Unified Development Code (UDC) [*Ordinance No. 20-02*].
- **SECTION 3.** That the official zoning map of the City be corrected to reflect the changes in zoning described herein.
- **SECTION 4.** That all ordinances of the City of Rockwall in conflict with the provisions of this ordinance be, and the same are hereby repealed to the extent of that conflict.
- **SECTION 5.** Any person, firm, or corporation violating any of the provisions of this ordinance shall be deemed guilty of a misdemeanor and upon conviction shall be punished by a penalty of fine not to exceed the sum of *TWO THOUSAND DOLLARS* (\$2,000.00) for each offence and each and every day such offense shall continue shall be deemed to constitute a separate offense.
- **SECTION 6.** If any section or provision of this ordinance or the application of that section or provision to any person, firm, corporation, situation or circumstance is for any reason judged invalid, the adjudication shall not affect any other section or provision of this ordinance or the application of any other section or provision to any other person, firm, corporation, situation or circumstance, and the City Council declares that it would have adopted the valid portions and applications of the ordinance without the invalid parts and to this end the provisions of this ordinance shall remain in full force and effect.

**SECTION 7.** That this ordinance shall take effect immediately from and after its passage.

PASSED AND APPROVED BY THE CITY COUNCIL OF THE CITY OF ROCKWALL, TEXAS, THIS THE 2<sup>ND</sup> DAY OF JUNE, 2025.

	Tim McCallum, Mayor	
1		

ATTEST:

Kristy Teague, City Secretary

### **APPROVED AS TO FORM:**

Frank J. Garza, City Attorney

1<sup>st</sup> Reading: *May 19, 2025* 

2<sup>nd</sup> Reading: <u>June 2, 2025</u>


Exhibit 'A':
Location Map


Address: 670 N. Stodghill Road

Legal Description: A Portion of Lot 1, Block A, Rockwall Lakeside Church of Christ Addition



Exhibit 'B': Concept Plan





**TO:** Planning and Zoning Commission

**DATE:** May 13, 2025

**APPLICANT:** Adam Buczek; *Skorburg Company* 

CASE NUMBER: Z2025-018; Zoning Change (AG to SF-1) for 379 N. Country Lane

#### **SUMMARY**

Hold a public hearing to discuss and consider a request by Adam Buczek of the Skorburg Company on behalf of Dr. Karl Erwin of the Estate of Karl W. Erwin for the approval of a *Zoning Change* from an Agricultural (AG) District to a Single-Family 1 (SF-1) District on a 2.581-acre portion of a larger 101.43-acre tract of land identified as Tract 4 of the J. M. Gass Survey, Abstract No. 88, City of Rockwall, Rockwall County, Texas, zoned Agricultural (AG) District, addressed as 379 N. Country Lane, and take any action necessary.

#### **BACKGROUND**

The subject property was annexed on August 30, 1999 by *Ordinance No. 99-33* [Case No. A1999-001]. At the time of annexation, the subject property was zoned Agricultural (AG) District. According to the Rockwall Central Appraisal District (RCAD), currently situated on the subject property is: [1] a 3,200 SF single-family home, [2] a 720 SF attached carport, [3] a 2,025 SF barn, and [4] a 1,320 SF barn. The two (2) barns were constructed in 1960. The single-family home and attached carport were constructed in 1985. Beyond these structures, the subject property has remained largely undeveloped and the zoning designation has not changed since annexation.

#### **PURPOSE**

On March 15, 2024, the applicant -- *Adam Buczek* -- submitted an application requesting to change the zoning of the subject property from an Agricultural (AG) District to a Single-Family 1 (SF-1) District. The applicant has indicated that the purpose of the zoning change is to rezone the 2.581-acre portion of the 101.43-acre tract of land leftover from the Erwin Farms Subdivision zoning case (*i.e. Case No. Z2025-005*). Under this case, a 98.316-acre portion of the property was rezoned to Planned Development District 104 (PD-104), which allows for a 123-lot single-family, residential subdivision that consists of three (3) lot sizes (*i.e.* [A] 100, 100' x 120' lots; [B] 17, 120' x 230' lots; and [C] 6, 120' x 275' lots).

#### ADJACENT LAND USES AND ACCESS

The subject property is addressed as 379 N. Country Lane. The land uses adjacent to the subject property are as follows:

North:

Directly north of the subject property is North Country Lane, which is identified as an M4U (*i.e. major collector, four [4] lane, undivided roadway*) on the Master Thoroughfare Plan contained in the OURHometown Vision 2040 Comprehensive Plan. Beyond this is the Nelson Lakes Subdivision, which consists of 262 single-family residential lots on 120.90-acres. This subdivision was filed with Rockwall County on February 28, 2023, and is zoned Planned Development District 90 (PD-90) for Single-Family 10 (SF-10) District land uses. Beyond this is FM-552, which is identified as an A4D (*i.e. arterial, four [4] lane, divided roadway*) on the Master Thoroughfare Plan contained in the OURHometown Vision 2040 Comprehensive Plan.

South:

Directly south of the subject property is the remaining 98.316-acre portion of the a larger 101.43-acre tract of land identified as Tract 4 of the J. M. Gass Survey, Abstract No. 88, which is zoned Planned Development District 104 (PD-104) for Single-Family 10 (SF-10) District land uses. Beyond this is Clem Road, which is identified as a *Minor Collector* on the on the Master Thoroughfare Plan contained in the OURHometown Vision 2040 Comprehensive

Plan. South of this thoroughfare is the Winding Creek Subdivision, which consists of 138 single-family residential lots on 78.83-acres. This subdivision was filed with Rockwall County on January 10, 2024, and is zoned Planned Development District 91 (PD-91) for Single-Family 16 (SF-16) District land uses. Beyond this is Maytona Ranch Estates, which consists of 19 single-family residential lots on 15.50-acres. This subdivision was filed with Rockwall County on September 26, 1983 before annexation into the city, and is currently zoned Agriculture (AG) District.

East:

Directly east of the subject property is the remaining 98.316-acre portion of the a larger 101.43-acre tract of land identified as Tract 4 of the J. M. Gass Survey, Abstract No. 88 which is zoned Planned Development District 104 (PD-104) for Single-Family 10 (SF-10) District land uses. Beyond this is: [1] 12 residential lots, zoned Single-Family 16 (SF-16) District, that are in the Northcrest Estates, Phase 2 Addition; [2] three (3) residential lots, zoned Planned Development District 72 (PD-72) for Single-Family Estate 1.5 (SFE-1.5) District land uses, that are in the Watson Estates Addition; [3] six (6) residential lots, zoned Single-Family 1 (SF-1), Single-Family Estate 1.5 (SFE-1.5) and Single-Family Estates 4.0 (SFE-4.0) Districts, that are in the Mustang Acres Addition; [4] one (1) residential lots, zoned Single-Family 1 (SF-1) District, that is in the Blueberry Hill Estates Addition; and [5] nine (9) residential lots, zoned Agricultural (AG), Single-Family Estate 1.5 (SFE-1.5), Single-Family Estate 2.0 (SFE-2.0), Single-Family Estate 4.0 (SFE-4.0) Districts, that are unplatted. Beyond this is Stodghill Road [FM-3549], which is identified as an A4D (i.e. arterial, four [4] lane, divided roadway) on the Master Thoroughfare Plan contained in the OURHometown Vision 2040 Comprehensive Plan.

West:

Directly west of the subject property is a two (2) acre tract of land (*i.e. Tract 14-10, Abstract No. 88, of the J.M Gass Survey*) owned by the City of Rockwall and developed with the North Country Water Tower. Beyond this is a 46.267-acre tract of land (*i.e. Tract 14, Abstract No. 88, of the J.M. Gass Survey*) owned by the City of Rockwall and dedicated as Alma Williams Park.

MAP 1: LOCATION MAP
YELLOW: SUBJECT PROPERTY



#### CHARACTERISTICS OF THE REQUEST

The applicant is requesting to rezone the 2.581-acre tract of land from an Agricultural (AG) District to a Single-Family 1 (SF-1) District. The applicant has stated that if approved, it would be the property owner's intent to subdivide the property into two (2) parcels of land -- each being a minimum of one (1) acre in size -- in the future. It should be noted, that if this zoning change is approved, any development on the subject property will be required to adhere to all applicable requirements of the Unified Development Code (UDC) for a property that is zoned Single-Family 1 (SF-1) District.

#### **CONFORMANCE WITH THE CITY'S CODES**

According to Subsection 05.02, Single-Family 1 (SF-1) District, of Article 05, District Development Standards, of the Unified Development Code (UDC), "(t)he Single-Family 1 (SF-1) District is the property zoning classification for larger, single-family lots that are a minimum of one (1) acre in size ... [and] is also intended to be used for developments that incorporate public/private parks, denominational and private schools, and churches that are essential in creating the basic neighborhood unit." The requested zoning change does appear to conform to the surrounding area. If the applicant's zoning request is approved, the subject property will be required to conform to all of the requirements stipulated for a property in a Single-Family 1 (SF-1) District, which are summarized as follows:

TABLE 1: SINGLE -FAMILY 1 (SF-1) DISTRICT STANDARDS

DWELLING UNITS/LOT	1.0
DWELLING UNITS/ACRE (1)	1.0
MINIMUM DWELLING UNIT SIZE	2,500
MINIMUM LOT AREA	8,400 SF
MINIMUM LOT WIDTH (2)	70'
MINIMUM LOT DEPTH	100'
MINIMUM FRONT YARD SETBACK	20'
MINIMUM SIDE YARD SETBACK (3)	6'
MINIMUM REAR YARD SETBACK	10'
MINIMUM BETWEEN BUILDINGS	10'
MAXIMUM BUILDING HEIGHT	36'
MAXIMUM LOT COVERAGE	45.00%
MINIMUM REQUIRED PARKING SPACES (4) & (5)	2

#### NOTES:

- 1: THE SINGLE-FAMILY 1 (SF-1)
- 2: FRONTAGE ON A PUBLIC STREET
- 3: THE SIDE SETBACK ADJACENT TO A STREET IS TREATED THE SAME AS A FRONT YARD BUILDING SETBACK.
- 4: MINIMUM LENGTH OF DRIVEWAY PAVEMENT FROM PUBLIC RIGHT-OF-WAY FOR REAR AND SIDE YARD IS 20-FEET.
- 5: AN ENCLOSED GARAGE SHALL NOT BE CONSIDERED IN MEETING THE OFF-STREET PARKING REQUIREMENTS.

#### CONFORMANCE WITH OURHOMETOWN VISION 2040 COMPREHENSIVE PLAN

According to the OURHometown Vision 2040 Comprehensive Plan, the subject property is located within the <u>Northeast Residential District</u> and is designated for <u>Low Density Residential (LDR)</u> land uses. The <u>Northeast Residential District</u> is defined as being "...characterized by its established low-density residential subdivisions and rural/estate style lots... (t)he <u>Northeast Residential District</u> being mostly an established residential district, is not anticipated to change or transition." With this being said, most properties with single-family homes along N. Country Lane are situated on larger tracts of land. Based on this, the proposed zoning change conforms to the *District Strategies* which state that "...the maintenance of the Estate and Rural Residential housing types are important to balancing the diversity of suburban lots to large lot housing within the City." The applicant request also conforms to this strategy given that this district requires a minimum of one (1) acre lots. In addition, the *Land Use Plan* defines the <u>Low Density Residential</u> land use as a "...land use category [that] consists of residential subdivisions that are two (2) units per gross acre or less ..." In this case, the applicant is requesting a density of one (1) dwelling unit per acre. Based on this, the applicant's request appears to be in substantial conformance with the OURHometown Vision 2040 Comprehensive Plan.

#### **INFRASTRUCTURE**

Based on the proposed request, the following infrastructure is required to be constructed to provide adequate public services for the development of the subject property:

- (1) <u>Roadways</u>. North Country Lane is identified as an M4U (i.e. major collector, four [4] lane, undivided roadway), which requires a minimum of a 65-foot right-of-way with a 45-foot back-to-back concrete street centered within the right-of-way. This means that the property owner will be required to dedicate the remaining right-of-way at the time of subdivision plat to ensure that the full right-of-way width of 65-feet is provided, and construct a minimum of 24-feet of paving with a five (5) foot sidewalk.
- (2) <u>Water</u>. The adjacent development is providing the water improvements for the proposed two (2) future parcels of land. Based on this *no* water improvements are necessary for the development of the subject property.
- (3) <u>Wastewater</u>. The adjacent development is providing the sewer improvements for the proposed two (2) future parcels of land. Based on this <u>no</u> wastewater improvements are necessary for the development of the subject property.
- (4) <u>Drainage</u>. All existing drainage patterns shall be maintained with the improvement of the subject property. In addition, no *lot-to-lot* drainage shall be allowed. Based on this additional detention may be required at the time of development.

#### STAFF ANALYSIS

The proposed zoning change is consistent with the Unified Development Code (UDC), and conforms to the OURHometown Vision 2040 Comprehensive Plan; however, all zoning cases are discretionary decisions for the City Council pending a recommendation from the Planning and Zoning Commission.

#### **NOTIFICATIONS**

On April 22, 2025, staff notified 62 property owners and occupants within 500-feet of the subject property. Staff also notified the Dalton Ranch Homeowner's Association (HOA) which is the only Homeowner's Association (HOA) or Neighborhood Organization within 1,500-feet of the subject property participating in the Neighborhood Notification Program. Additionally, staff posted a sign on the subject property, and advertised the public hearings in the Rockwall Herald Banner as required by the Unified Development Code (UDC). At the time this report was written, staff had not received any notices in regard to the applicant's request.

#### **CONDITIONS OF APPROVAL**

If the Planning and Zoning Commission chooses to recommend approval of the applicant's request to rezone the subject property from an Agricultural (AG) District to a Single-Family 1 (SF-1) District, then staff would propose the following conditions of approval:

(1) Any construction resulting from the approval of this <u>Zoning Change</u> shall conform to the requirements set forth by the Unified Development Code (UDC), the International Building Code (IBC), the Rockwall Municipal Code of Ordinances, city adopted engineering and fire codes and with all other applicable regulatory requirements administered and/or enforced by the state and federal government.



# **DEVELOPMENT APPLICATION**

City of Rockwall Planning and Zoning Department 385 S. Goliad Street Rockwall, Texas 75087

PLANNING & ZONING CASE NO.
<u>NOTE:</u> THE APPLICATION IS NOT CONSIDERED ACCEPTED BY THE CITY UNTIL THE PLANNING DIRECTOR AND CITY ENGINEER HAVE SIGNED BELOW.
DIRECTOR OF PLANNING:
CITY ENGINEER:

PLEASE CHECK THE APPROPRIATE BOX BELOW TO INDICATE THE TYPE OF DEVELOPMENT REQUEST (SELECT ONLY ONE BOX):

LLAGE OFFERN THE	ATT NOT NIATE BOX BEEOM TO INDICATE THE THE	OF DEVELOT MENT MEN	SOLOT TOLLEGY GIVE BOXT.				
☐ PRELIMINARY ☐ FINAL PLAT (\$: ☐ REPLAT (\$300. ☐ AMENDING OR ☐ PLAT REINSTA  SITE PLAN APPLI ☐ SITE PLAN (\$25	(\$100.00 + \$15.00 ACRE) 1 PLAT (\$200.00 + \$15.00 ACRE) 1 300.00 + \$20.00 ACRE) 1 00 + \$20.00 ACRE) 1 NINOR PLAT (\$150.00) TEMENT REQUEST (\$100.00)	✓ ZONING CHA  ☐ SPECIFIC US ☐ PD DEVELOF  OTHER APPLIC ☐ TREE REMO ☐ VARIANCE R  NOTES: ☐ IN DETERMINING T PER ACRE AMOUNT. ② A \$1,000.00 FEE N	ZONING APPLICATION FEES:  ZONING CHANGE (\$200.00 + \$15.00 ACRE)  SPECIFIC USE PERMIT (\$200.00 + \$15.00 ACRE)  SPECIFIC USE PERMIT (\$200.00 + \$15.00 ACRE)  OTHER APPLICATION FEES:  TREE REMOVAL (\$75.00)  VARIANCE REQUEST/SPECIAL EXCEPTIONS (\$100.00)  NOTES:  IN DETERMINING THE FEE, PLEASE USE THE EXACT ACREAGE WHEN MULTIPLYING BY THE PER ACRE AMOUNT. FOR REQUESTS ON LESS THAN ONE ACRE, ROUND UP TO ONE (1) ACRE.  A \$1.000.00 FEE WILL BE ADDED TO THE APPLICATION FEE FOR ANY REQUEST THAT INVOLVES CONSTRUCTION WITHOUT OR NOT IN COMPLIANCE TO AN APPROVED BUILDING				
PROPERTY INFO	ORMATION [PLEASE PRINT]						
ADDRES	379 N Country Ln, Rockwall, TX	75087					
SUBDIVISIO	J.A. Ramsey, Abstract No. 186,	Tract 6	LOT - BLOCK -				
GENERAL LOCATION	East of FM 1141 on the south sid	East of FM 1141 on the south side of and with frontage with N Country Ln					
ZONING, SITE P	LAN AND PLATTING INFORMATION (PLEA	ASE PRINT]					
CURRENT ZONING	G Agricultural (AG)	CURRENT USE	Ag & 1 residential lot				
PROPOSED ZONING	SF-1	PROPOSED USE	Two 1-acre min SF residential lots				
ACREAG	E 2.581 LOTS [CURREN	ŋ <b>1</b>	LOTS [PROPOSED] 2				
REGARD TO ITS RESULT IN THE D	APPROVAL PROCESS, AND FAILURE TO ADDRESS ANY OF DENIAL OF YOUR CASE.	F STAFF'S COMMENTS BY	AGE OF <u>HB3167</u> THE CITY NO LONGER HAS FLEXIBILITY WITH THE DATE PROVIDED ON THE DEVELOPMENT CALENDAR WILL				
	ANT/AGENT INFORMATION [PLEASE PRINT/O	/					
☐ OWNER	Estate of Karl W Erwin	<b>▼</b> APPLICANT	Skorburg Company				
CONTACT PERSON	Dr. Karl Erwin, Executor	CONTACT PERSON	Adam Buczek				
ADDRESS	2030 Crosswood Ln	ADDRESS	8214 Westchester Dr				
			Suite 900				
CITY, STATE & ZIP	Irving, Tx 75063	CITY, STATE & ZIP	Dallas, Tx 75225				
PHONE	(469) 877-4307	PHONE	(214) 522-4945				
E-MAIL	kderwindpa@live.com	E-MAIL	abuczek@skorburgcompany.com				
NOTARY VERIFICATION [REQUIRED]  SEFORE ME, THE UNDERSIGNED AUTHORITY, ON THIS DAY PERSONALLY APPEARED Dr. Karl Erwin, Executor [OWNER] THE UNDERSIGNED, WHO STATED THE INFORMATION ON THIS APPLICATION TO BE TRUE AND CERTIFIED THE FOLLOWING:							
239.00  MARCH  MFORMATION CONTAINE  UBMITTED IN CONJUNCT  SIVEN UNDER MY HAND	, TO COVER THE COST OF THIS APPLICATION, H., 2025. BY SIGNING THIS APPLICATION, I AGE  DOWNTHIN THIS APPLICATION TO THE PUBLIC. THE CITY INTO WITH THIS APPLICATION, IF SUCH REPRODUCTION IS ASSOCIATED AND SEAL OF OFFICE ON THIS THE DAY OF MACOUNTY OF THE DAY OF MACOUNTY SIGNATURE	AS BEEN PAID TO THE CITY REE THAT THE CITY OF RO IS ALSO AUTHORIZED AND SOCIATED OR IN RESPONSE	CKWALL (I.E. "CITY") IS AUTHORIZED AND PERMITTED TO PROVIDE DERMITTED TO REPORT OF ANY CONVENTION OF A REQUEST FOR PUBLIC INFORMATION."  OR A REQUEST FOR PUBLIC INFORMATION."  OR HEBERT  Notary ID #132449803  My Commission Expires  April 23, 2028				
OTAKT PUBLIC IN AND	FOR THE STATE OF TEXAS	A PORT	MY COMMISSION EXPIRES 4/23/2028				





# City of Rockwall Planning & Zoning Department 385 S. Goliad Street Rockwall, Texas 75087

(P): (972) 771-7745 (W): www.rockwall.com

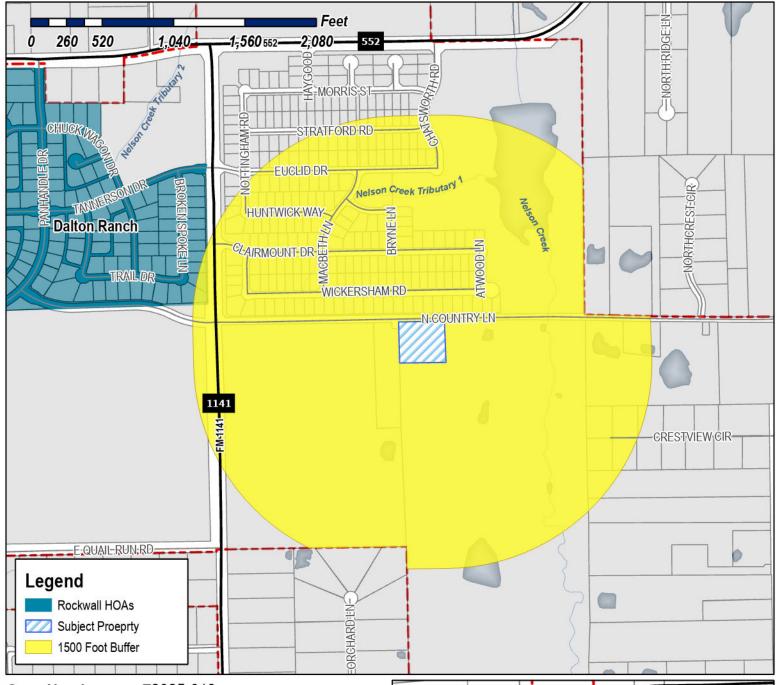
The City of Rockwall GIS maps are continually under development and therefore subject to change without notice. While we endeavor to provide timely and accurate information, we make no guarantees. The City of Rockwall makes no warranty, express or implied, including warranties of merchantability and fitness for a particular purpose. Use of the information is the sole responsibility of the user.





The City of Rockwall GIS maps are continually under development and therefore subject to change without notice. While we endeavor to provide timely and accurate information, we make no guarantees. The City of Rockwall makes no warranty, express or implied, including warranties of merchantability and fitness for a particular purpose. Use of the information is the sole responsibility of the user.





**Case Number**: Z2025-018

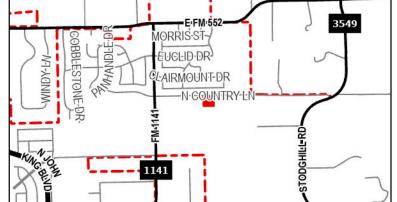
Case Name: Zoning Change from AG to SFE-1

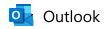
Case Type: Zoning

**Zoning:** Agricultural (AG) District **Case Address:** 379 N. Country Lane

Date Saved: 4/17/2025

For Questions on this Case Call (972) 771-7745





#### Neighborhood Notification Program [Z2025-018]

From Zavala, Melanie <MZavala@rockwall.com>

Date Wed 4/23/2025 3:16 PM

2 attachments (788 KB)

Public Notice (04.17.2025).pdf; HOA Map (04.21.2025).pdf;

#### HOA/Neighborhood Association Representative:

Per your participation in the <u>Neighborhood Notification Program</u>, you are receiving this notice to inform your organization that a zoning case has been filed with the City of Rockwall that is located within 1,500-feet of the boundaries of your neighborhood. As the contact listed for your organization, you are encouraged to share this information with the residents of your subdivision. Please find the attached map detailing the property requesting to be rezoned in relation to your subdivision boundaries. Additionally, below is the summary of the zoning case that will be published in the Rockwall Herald Banner on <u>Friday, April 25</u>, <u>2025</u>. The Planning and Zoning Commission will hold a public hearing on <u>Tuesday, May 13</u>, <u>2025 at 6:00 PM</u>, and the City Council will hold a public hearing on <u>Monday, May 19</u>, <u>2025 at 6:00 PM</u>. Both hearings will take place at 6:00 PM at City Hall, 385 S. Goliad, Rockwall, TX 75087.

All interested parties are encouraged to submit public comments via email to <a href="Planning@rockwall.com">Planning@rockwall.com</a> at least 30 minutes in advance of the meeting. Please include your name, address, and the case number your comments are referring to. These comments will be read into the record during each of the public hearings. Additional information on all current development cases can be found on the City's website: <a href="https://sites.google.com/site/rockwallplanning/development/development-cases.">https://sites.google.com/site/rockwallplanning/development/development-cases.</a>

#### Z2025-018: Zoning Change from AG to SF-1

Hold a public hearing to discuss and consider a request by Adam Buczek of the Skorburg Company on behalf of Dr. Karl Erwin of the Estate of Karl W. Erwin for the approval of a <u>Zoning Change</u> from an Agricultural (AG) District to a Single-Family 1 (SF-1) District on a 2.581-acre portion of a larger 101.43-acre tract of land identified as Tract 4 of the J. M. Gass Survey, Abstract No. 88, City of Rockwall, Rockwall County, Texas, zoned Agricultural (AG) District, addressed as 379 N. Country Lane, and take any action necessary.

Thank you,

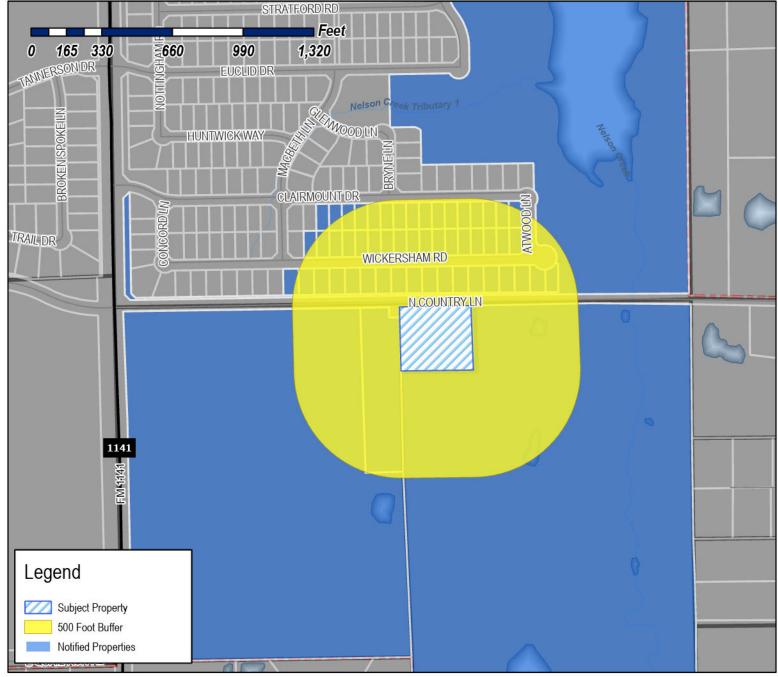
#### Melanie Zavala

Planning & Zoning Coordinator | Planning Dept. | City of Rockwall 385 S. Goliad Street | Rockwall, TX 75087 | Planning & Zoning Rockwall 972-771-7745 Ext. 6568



The City of Rockwall GIS maps are continually under development and therefore subject to change without notice. While we endeavor to provide timely and accurate information, we make no guarantees. The City of Rockwall makes no warranty, express or implied, including warranties of merchantability and fitness for a particular purpose. Use of the information is the sole responsibility of the user.





**Case Number**: Z2025-018

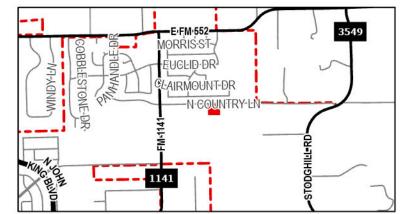
Case Name: Zoning Change from AG to SFE-1

Case Type: Zoning

**Zoning:** Agricultural (AG) District 379 N. Country Lane

Date Saved: 4/17/2025

For Questions on this Case Call: (972) 771-7745



QUALICO DEVELOPMENTS (US), INC 14400 The Lakes Blvd Ste 200 Bldg C Pflugerville, TX 78660 ERWIN KARL DANIEL EXECUTOR KARL W ERWIN ESTATE 2030 CROSSWOOD LANE IRVING, TX 75063

CITY OF ROCKWALL 205 W RUSK ST ROCKWALL, TX 75087

RESIDENT 2105 WICKERSHAM RD ROCKWALL, TX 75087 RESIDENT 2109 CLAIRMOUNT DR ROCKWALL, TX 75087 RESIDENT 2109 WICKERSHAM RD ROCKWALL, TX 75087

RESIDENT 2110 WICKERSHAM RD ROCKWALL, TX 75087 RESIDENT 2113 WICKERSHAM RD ROCKWALL, TX 75087 LAMA-CASTRO ESTEBAN RICARDO & GRACIE LAMA 2113 CLAIRMOUNT DR ROCKWALL, TX 75087

RESIDENT 2114 WICKERSHAM RD ROCKWALL, TX 75087 RESIDENT 2116 WICKERSHAM RD ROCKWALL, TX 75087 RESIDENT 2117 CLAIRMOUNT DR ROCKWALL, TX 75087

RESIDENT 2117 WICKERSHAM RD ROCKWALL, TX 75087 RESIDENT 2120 WICKERSHAM RD ROCKWALL, TX 75087 RESIDENT 2121 CLAIRMOUNT DR ROCKWALL, TX 75087

RESIDENT 2121 WICKERSHAM RD ROCKWALL, TX 75087 RESIDENT 2124 WICKERSHAM RD ROCKWALL, TX 75087 RESIDENT 2125 CLAIRMOUNT DR ROCKWALL, TX 75087

RESIDENT 2125 WICKERSHAM RD ROCKWALL, TX 75087 RESIDENT 2128 WICKERSHAM RD ROCKWALL, TX 75087 RESIDENT 2129 WICKERSHAM RD ROCKWALL, TX 75087

CONFIDENTIAL OWNER 2129 Clairmount Dr Rockwall, TX 75087 RESIDENT 2132 WICKERSHAM RD ROCKWALL, TX 75087 RESIDENT 2201 CLAIRMOUNT DR ROCKWALL, TX 75087

RESIDENT 2201 WICKERSHAM RD ROCKWALL, TX 75087 RESIDENT 2202 WICKERSHAM RD ROCKWALL, TX 75087 RESIDENT 2203 CLAIRMOUNT DR ROCKWALL, TX 75087

RESIDENT 2204 WICKERSHAM RD ROCKWALL, TX 75087 RESIDENT 2205 WICKERSHAM RD ROCKWALL, TX 75087 RESIDENT 2206 WICKERSHAM RD ROCKWALL, TX 75087

RESIDENT	RESIDENT	SALTER CHRIS DAVID & LISA GALLEGOS
2207 CLAIRMOUNT DR	2207 WICKERSHAM RD	2207 CLAIRMOUNT DR
ROCKWALL, TX 75087	ROCKWALL, TX 75087	ROCKWALL, TX 75087
RESIDENT 2209 CLAIRMOUNT DR ROCKWALL, TX 75087	CHON JOYCE & TU CHIN & NAM L KIM 2209 CLAIRMOUNT DR ROCKWALL, TX 75087	RESIDENT 2210 WICKERSHAM RD ROCKWALL, TX 75087
RESIDENT 2211 WICKERSHAM RD ROCKWALL, TX 75087	RESIDENT 2213 CLAIRMOUNT DR ROCKWALL, TX 75087	FULCHER CARRIE &     JAKE ARLEDGE 2214 WICKERSHAM RD ROCKWALL, TX 75087
RESIDENT	RESIDENT	RESIDENT
2215 CLAIRMOUNT DR	2215 WICKERSHAM RD	2218 WICKERSHAM RD
ROCKWALL, TX 75087	ROCKWALL, TX 75087	ROCKWALL, TX 75087
RESIDENT	RESIDENT	RESIDENT
2219 CLAIRMOUNT DR	2219 WICKERSHAM RD	2220 WICKERSHAM RD
ROCKWALL, TX 75087	ROCKWALL, TX 75087	ROCKWALL, TX 75087
RESIDENT	RESIDENT	RESIDENT
2222 WICKERSHAM RD	2223 CLAIRMOUNT DR	2223 WICKERSHAM RD
ROCKWALL, TX 75087	ROCKWALL, TX 75087	ROCKWALL, TX 75087
RESIDENT	RESIDENT	RESIDENT
2226 WICKERSHAM RD	2227 CLAIRMOUNT DR	2227 WICKERSHAM RD
ROCKWALL, TX 75087	ROCKWALL, TX 75087	ROCKWALL, TX 75087
ZAMBRANO PEDRO A & LAURA R	RESIDENT	RESIDENT
2227 CLAIRMOUNT DR	2230 WICKERSHAM RD	2231 CLAIRMOUNT DR
ROCKWALL, TX 75087	ROCKWALL, TX 75087	ROCKWALL, TX 75087
RESIDENT	RESIDENT	RESIDENT
2231 WICKERSHAM RD	2235 WICKERSHAM RD	2239 WICKERSHAM RD
ROCKWALL, TX 75087	ROCKWALL, TX 75087	ROCKWALL, TX 75087
RESIDENT	RESIDENT	CITY OF ROCKWALL
325 N COUNTRY LN	379 N COUNTRY LN	385 S GOLIAD ST
ROCKWALL, TX 75087	ROCKWALL, TX 75087	ROCKWALL, TX 75087

ROCKWELL TX LLC 4250 W Lovers Ln Ste 150 Dallas, TX 75209 WINDSOR HOMES CUMBERLAND LLC 5310 Harvest Hill Rd Ste 162 Dallas, TX 75230 Property Owner and/or Resident of the City of Rockwall:

You are hereby notified that the City of Rockwall Planning and Zoning Commission and City Council will consider the following application:

#### Z2025-018: Zoning Change from AG to SF-1

Hold a public hearing to discuss and consider a request by Adam Buczek of the Skorburg Company on behalf of Dr. Karl Erwin of the Estate of Karl W. Erwin for the approval of a <u>Zoning Change</u> from an Agricultural (AG) District to a Single-Family 1 (SF-1) District on a 2.581-acre portion of a larger 101.43-acre tract of land identified as Tract 4 of the J. M. Gass Survey, Abstract No. 88, City of Rockwall, Rockwall County, Texas, zoned Agricultural (AG) District, addressed as 379 N. Country Lane, and take any action necessary.

For the purpose of considering the effects of such a request, the Planning and Zoning Commission will hold a public hearing on <u>Tuesday, May 13, 2025 at 6:00 PM</u>, and the City Council will hold a public hearing on <u>Monday, May 19, 2025 2025 at 6:00 PM</u>. These hearings will be held in the City Council Chambers at City Hall, 385 S. Goliad Street.

As an interested property owner, you are invited to attend these meetings. If you prefer to express your thoughts in writing please return the form to:

#### **Bethany Ross**

Rockwall Planning and Zoning Dept. 385 S. Goliad Street Rockwall, TX 75087

You may also email your comments to the Planning Department at planning@rockwall.com. If you choose to email the Planning Department please include your name and address for identification purposes.

Your comments must be received by Monday, May 19, 2025 at 4:00 PM to ensure they are included in the information provided to the City Council.

Sincerely,

Name:

Address:

Ryan Miller, AICP

Director of Planning & Zoning





MORE INFORMATION ON THIS CASE CAN BE FOUND AT: https://sites.google.com/site/rockwallplanning/development/development-cases

Case No. Z2025-018: Zoning Change from AG to SF-1

Please place a check mark on the appropriate line below:

I am in favor of the request for the reasons listed below.

I am opposed to the request for the reasons listed below.

Tex. Loc. Gov. Code, Sec. 211.006 (d) If a proposed change to a regulation or boundary is protested in accordance with this subsection, the proposed change must receive, in order to take effect, the affirmative vote of at least three-fourths of all members of the governing body. The protest must be written and signed by the owners of at least 20 percent of either: (1) the area of the lots or land covered by the proposed change; or (2) the area of the lots or land immediately adjoining the area covered by the proposed change and extending 200 feet from that area.

PLEASE SEE LOCATION MAP OF SUBJECT PROPERTY ON THE BACK OF THIS NOTICE



Skorburg Company 8214 Westchester Dr., Ste.

900

Dallas, TX 75225 Phone: 214/522-4945 Fax: 214/522-7244

March 27, 2025

City of Rockwall Attn: Ryan Miller, AICP 385 S Goliad St Rockwall, TX 75087

Dear Mr. Miller,

In conjunction with the April 17, 2025 submittal cycle, the Skorburg Company (on behalf of The Estate of Karl W. Erwin, the "Owner") respectfully requests the enclosed zoning change proposal be taken to the next available Planning and Zoning Commission meeting for a work session as the first step in the zoning change request process. The  $\pm$  2.581 acres is expected to remain owned by the Owner for the foreseeable future, and the subject property is located within Tract 6 of the J. A. Ramsey Survey, Abstract No. 186, City of Rockwall, Rockwall County, Texas located east of FM 1141 on the south of and with road frontage to North Country Lane (the "Property").

The Property is currently zoned AG and contains one residential homestead. This is a straight zoning request to change the zoning to SF-1 (minimum 1-acre lots) with the objective of allowing the Owner to plat the Property in the future for two (2) minimum 1-acre sized lots (not to exceed 2 single family residential lots on the  $\pm$  2.581 acres).

Subject to receipt of the necessary approvals and in conjunction with the development of the Erwin Farms subdivision, the developer of Erwin Farms is committed to constructing / extending a sanitary sewer line into the Property in a manner that will enable the future lots within the Property to be on the City's sanitary sewer system as depicted on Exhibit "A" attached hereto.

If you have any questions or need further information, please don't hesitate to contact me.

Sincerely,

**Skorburg Company** 

By:

Adam J. Buczek, President

#### **Legal Description**

Being a tract of land situated in the John M. Gass Survey, Abstract Number 88, in the City of Rockwall, Rockwall County, Texas, being part of a tract of land described in the Special Warranty Deed to Karl Daniel Erwin, Trustee of Sub-Trust A of the Karl W. Erwin Family Trust, recorded in Volume 6424, Page 27, Deed Records of Rockwall County Texas (D.R.R.C.T.) and being more particularly described as follows:

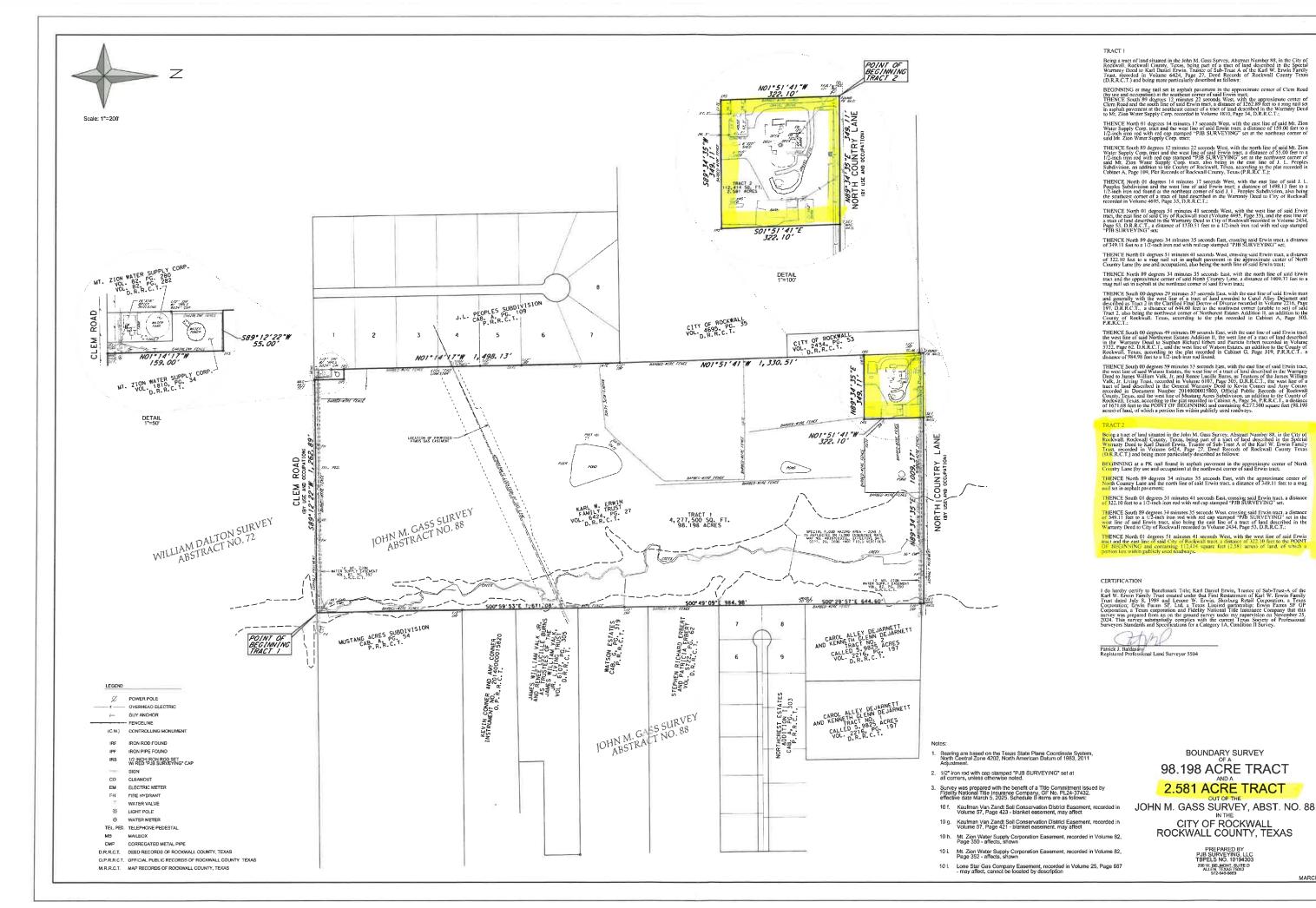
BEGINNING at PK nail found in asphalt pavement in the approximate center of North Country Lane (by use and occupation) at the northwest corner of said Erwin tract;

THENCE North 89 degrees 34 minutes 35 seconds East, with the approximate center of North Country Lane and the north line of said Erwin tract, a distance of 349.11 feet to a mag nail set in asphalt pavement;

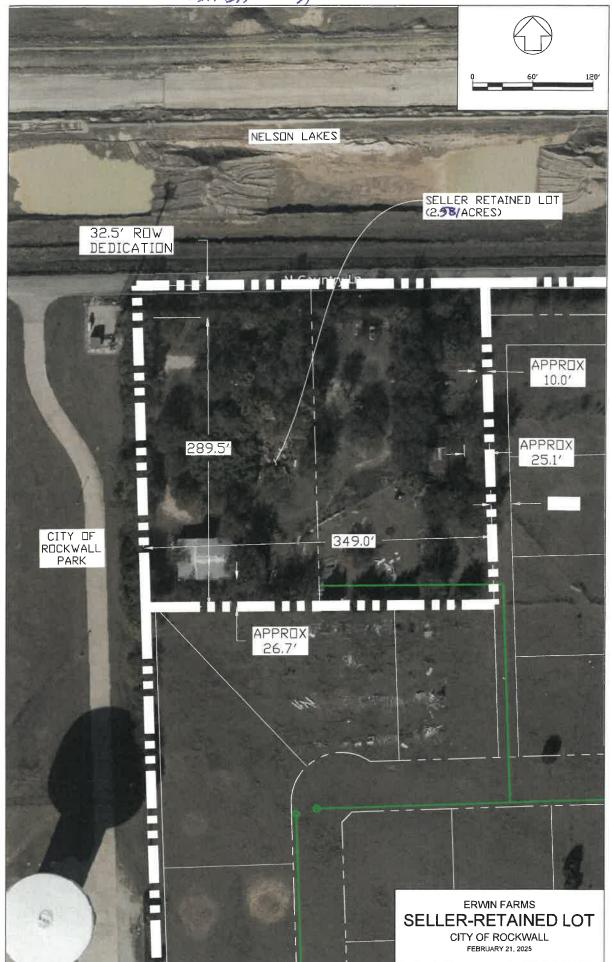
THENCE South 01 degrees 51 minutes 41 seconds East, crossing said Erwin tract, a distance of 322.10 feet to a 1/2-inch iron rod with red cap stamped "PJB SURVEYING" set;

THENCE South 89 degrees 34 minutes 35 seconds West, crossing said Erwin tract, a distance of 349.11 feet to a 1/2-inch iron rod with red cap stamped "PJB SURVEYING" set in the west line of said Erwin tract, also being the east line of a tract of land described in the Warranty Deed to City of Rockwall recorded in Volume 2434, Page 53, D.R.R.C.T.;

THENCE North 01 degrees 51 minutes 41 seconds West, with the west line of said Erwin tract and the east line of said City of Rockwall tract, a distance of 322.10 feet to the POINT OF BEGINNING and containing 112,414 square feet (2.581 acres) of land, of which a portion lies within publicly used roadways.



MARCH 2025



= = Alignment of sawitary sever line to the Property via Erwin Farms.

LEGEND:				
	Land Use NOT Permitted			
Р	Land Use Permitted By-Right			
Р	Land Use Permitted with Conditions			
S	Land Use Permitted Specific Use Permit (SUP)			
Х	Land Use Prohibited by Overlay District			
Α	Land Use Permitted as an Accessory Use			

# PERMITTED LAND USES IN A SINGLE-FAMILY 1 (SF-1) DISTRICT

LAND USE SCHEDULE	LAND USE DEFINITION REFERENCE [Reference Article 13, Definitions]	CONDITIONAL USE REFERENCE Reference [Article 04, Permissible Uses]	SINGLE FAMILY 1 (SF-1) DISTRICT
AGRICULTURAL AND ANIMAL RELATED LAND USES	2.02(A)	2.03(A)	
Agricultural Uses on Unplatted Land	<u>(1)</u>		Р
Private Horse Corral or Stable	<u>(10)</u>	<u>(6)</u>	S
Community Garden	(11)	<u>(7)</u>	S
Urban Farm	<u>(12)</u>	<u>(8)</u>	S
RESIDENTIAL AND LODGING LAND USES	2.02(B)	2.03(B)	
Residential Accessory Building or Structure	<u>(1)</u>	<u>(1)</u>	Р
Residential Garage	<u>(7)</u>	<u>(4)</u> & <u>(5)</u>	А
Guest Quarters/Secondary Living Unit/Accessory Dwelling Unit	<u>(8)</u>	<u>(6)</u>	А
Home Occupation	<u>(9)</u>	<u>(7)</u>	Р
Portable Building	<u>(15)</u>	<u>(10)</u>	Р
Residential Infill in an Established Subdivision	<u>(16)</u>	<u>(11)</u>	S
Short-Term Rental (Owner-Occupied, Single-Family Home, Townhome, or Duplex)	(17)	(12)	Р
Short-Term Rental (Non-Owner-Occupied, Single-Family Home, Townhome, or Duplex)	<u>(17)</u>	<u>(13)</u>	Р
Short-Term Rental (Apartment or Condominium)	(17)	<u>(14)</u>	Р
Single-Family Detached Structure	<u>(19)</u>	<u>(16)</u>	Р
Private Swimming Pool	<u>(21)</u>		A
Private Sports Court with Standalone or Dedicated Lighting	<u>(22)</u>	<u>(18)</u>	S
INSTITUTIONAL AND COMMUNITY SERVICE LAND USES	2.02(C)	2.03(C)	
Church/House of Worship	<u>(4)</u>	<u>(2)</u>	S
Daycare with Seven (7) or More Children	<u>(9)</u>	<u>(4)</u>	S
Group or Community Home	(11)	<u>(5)</u>	Р
Public or Private Primary School	<u>(21)</u>	<u>(7)</u>	S
Public or Private Secondary School	(22)	(8)	S
Temporary Education Building for a Public or Private School	(23)	<u>(9)</u>	S
RECREATION, ENTERTAINMENT AND AMUSEMENT LAND USES	2.02(E)	2.03(E)	
Public or Private Community or Recreation Club as an Accessory Use	<u>(4)</u>		S
Private Country Club	<u>(5)</u>		S
Temporary Fundraising Events by Non-Profit	<u>(7)</u>	<u>(4)</u>	Р
Public Park or Playground	<u>(12)</u>		Р
Tennis Courts (i.e. Not Accessory to a Public or Private Country Club)	<u>(14)</u>		S
RETAIL AND PERSONAL SERVICES LAND USES	2.02(F)	2.03(F)	
Temporary Real Estate Sales Office	<u>(27)</u>		Р
COMMERCIAL AND BUSINESS SERVICES LAND USES	2.02(G)	2.03(G)	
Temporary On-Site Construction Office	<u>(18)</u>	<u>(6)</u>	Р
INDUSTRIAL AND MANUFACTURING LAND USES	2.02(I)	2.03(I)	
Temporary Asphalt or Concrete Batch Plant	<u>(2)</u>	<u>(2)</u>	Р
Mining and Extraction of Sand, Gravel, Oil and/or Other Materials	<u>(12)</u>	<u>(5)</u>	S
UTILITIES, COMMUNICATIONS AND TRANSPORTATION LAND USES	2.02(K)	2.03(K)	

# LEGEND: Land Use NOT Permitted P Land Use Permitted By-Right P Land Use Permitted with Conditions S Land Use Permitted Specific Use Permit (SUP) X Land Use Prohibited by Overlay District A Land Use Permitted as an Accessory Use

# PERMITTED LAND USES IN A SINGLE-FAMILY 1 (SF-1) DISTRICT

LAND USE SCHEDULE	LAND USE DEFINITION REFERENCE [Reference Article 13, Definitions]	CONDITIONAL USE REFERENCE Reference [Article 04, Permissible Uses]	SINGLE FAMILY 1 (SF-1) DISTRICT
Antenna for a Residential Property	(2)	<u>(1)</u>	A
Antenna for an Amateur Radio	<u>(3)</u>	<u>(2)</u>	A
Antenna Dish	<u>(4)</u>	<u>(3)</u>	A
Utilities (Non-Municipally Owned or Controlled), Including Sanitary Landfill, Water Treatment, and Supply, and Wastewater Treatment	(10)		S
Municipally Owned or Controlled Facilities, Utilities and Uses (Includes Utilities with a Franchise Utility Agreement with the City of Rockwall)	<u>(11)</u>		Р
Private Streets	<u>(12)</u>		S
Railroad Yard or Shop	<u>(14)</u>		S
Satellite Dish	<u>(16)</u>		A
Solar Energy Collector Panels and Systems	<u>(17)</u>	<u>(7)</u>	A
Utilities Holding a Franchise from the City of Rockwall	(21)		S
Utility Installation Other than Listed	(22)		S
Utility/Transmission Lines	(23)		S

#### 11 NORTHEAST RESIDENTIAL DISTRICT

#### DISTRICT DESCRIPTION

The Northeast Residential District is characterized by its established low-density residential subdivisions and rural/estate style lots. This district is anticipated to be a future growth center for the City, having several large vacant tracts of land suitable for low-density, residential development. In addition, the City currently owns a large tract of land that will be a northern community park and serve this district in the future.

#### DISTRICT STRATEGIES

The Northeast Residential District being mostly an established residential district, is not anticipated to change or transition. The strategies for this district are:

- **1** Estate and Rural Residential. The maintenance of the Estate and Rural Residential housing types are important to balancing the diversity of suburban lots to large lot housing within the City. These areas also provide rural reserves for the City and create a natural transition zone to the east, towards FM-3549.
- 2 Suburban Residential. Any new Suburban Residential developments should include a mix of larger to mid-sized lots. Lots in these developments should not be smaller than existing Suburban Residential in this district.
- 3 Infill Development. Residential infill development within this district should be compatible with the surrounding structures and should generally follow the guidelines for low density, suburban housing or rural/estate housing.
- 4 Neighborhood/Convenience Centers. The commercial in this district is intended to support the existing residential subdivisions and should be compatible in scale with the adjacent residential structures.
- S John King Boulevard Trail Plan. A ten (10) foot hike/bike trail should be incorporated along John King Boulevard with rest stops and signage as indicated in Appendix 'B' of this Comprehensive Plan.

#### POINTS OF REFERENCE

- A. Stoney Hollow Subdivision
- B. Celia Hays Elementary School
- C. North Country Lane Park
- D. Saddlebrook Estates Subdivision
- E. Resthaven Funeral Home

#### LAND USE PALETTES

- Current Land Use
- Future Land Use











DISTRICT (PAGE

RESIDENTIAL

NORTHWEST



01.64%



♠ NORTHERN ESTATES DISTRICT (PAGE 1-24)

C

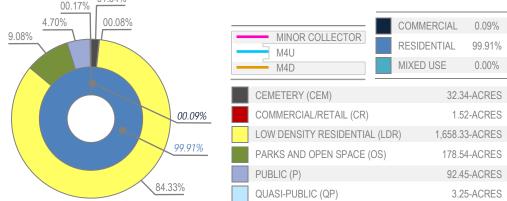




Current Rural Residential

E

CENTRAL DISTRICT (PAGE 1-13) ◆



### 05 FUTURE LAND USE PLAN

#### 01 LAND USE PLAN DESIGNATIONS

#### 01.01 RESIDENTIAL O









#### LOW DENSITY RESIDENTIAL (LDR)

The Low Density Residential land use category consists of residential subdivisions that are two (2) units per gross acre or less; however, a density of up to two and one-half (2½) units per gross acre may be permitted for developments that incorporate increased amenity and a mix of land uses (see Chapter 8, Residential Developments, of this Comprehensive Plan).

#### **DESIGNATION CHARACTERISTICS**

- Primary Land Uses: Suburban, Estate and Rural Residential (i.e. Single-Family Detached Homes)
- 2 Secondary Land Uses: Amenities, Parks, Open Space, and Institutional/Civic Land Uses
- Zoning Districts: All Single-Family Estate (SFE) Districts (i.e. SFE 1.5, 2.0 & 4.0), certain Planned Development (PD) Districts and the Single-Family One (SF-1) District.

#### EXISTING LAND USE EXAMPLES

- Breezy Hill Subdivision
- 2 Stone Creek Subdivision
- Oaks of Buffalo Way Subdivision

#### RESIDENTIAL DENSITY CHART





#### MEDIUM DENSITY RESIDENTIAL (MDR)

The Medium Density Residential land use category consists of residential subdivisions that are greater than two and one-half (2½) units per gross acre, but not higher than three (3) units per gross acre; however, a density of up to three and one-half (31/2) units per gross acre may be permitted for developments that incorporate increased amenity and a mix of land uses (see Chapter 8, Residential Developments, of this Comprehensive Plan).

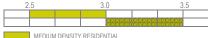
#### **DESIGNATION CHARACTERISTICS**

- 1 Primary Land Uses: Suburban Residential (i.e. Single-Family Detached Homes)
- Secondary Land Uses: Amenities, Parks, Open Space, and Institutional/Civic Land Uses
- 3 Zoning Districts: Certain Planned Development (PD) Districts and the Single-Family 16 (SF-16) District

#### EXISTING LAND USE EXAMPLES

- Caruth Lakes Subdivision
- 2 Lago VistaSubdivision
- Park Place Subdivision

#### RESIDENTIAL DENSITY CHART



MEDIUM DENSITY RESIDENTIAL WITH INCREASED AMENITY



#### HIGH DENSITY RESIDENTIAL (HDR)

The High Density Residential land use category may consist of single-family residential homes, duplexes, townhomes, apartments, lofts, condominiums or other forms of housing that exceed three and one-half (31/2) units per gross acre. These developments should contain increased amenities and open space, and incorporate pedestrian connectivity to adjacent land uses.

#### **DESIGNATION CHARACTERISTICS**


- 1 Primary Land Uses: Suburban and Urban Residential (i.e. Single-Family Detached, Single-Family Attached, Zero Lot Line Homes, Townhomes, Duplexes, Condominiums and Multi-Family Apartments)
- Secondary Land Uses: Amenities, Parks, Open Space, and Institutional/Civic Land Uses
- Zoning Districts: Certain Planned Development (PD) Districts, Single-Family 10 (SF-10) District, Single-Family 8.4 (SF-8.4) District, Single-Family 7 (SF-7) District, Zero Lot Line (ZL-5) District, Two Family (2F) District, and the Multi-Family 14 (MF-14) District.

#### **EXISTING LAND USE EXAMPLES**

- Turtle Cove Subdivision
- Sixteen50 @ Lake Ray Hubbard Apartments

Mission Rockwall Apartment Complex

#### RESIDENTIAL DENSITY CHART



NOTE: HIGH DENSITY RESIDENTIAL REQUIRES INCREASED AMENITY

















#### CITY OF ROCKWALL

#### **ORDINANCE NO. 25-XX**

AN ORDINANCE OF THE CITY COUNCIL OF THE CITY OF ROCKWALL. TEXAS, **AMENDING** THE UNIFIED DEVELOPMENT CODE [ORDINANCE NO. 20-02] OF THE CITY OF ROCKWALL, AS HERETOFORE AMENDED, SO AS TO APPROVE A CHANGE IN ZONING FROM AN AGRICULTURAL (AG) DISTRICT TO A SINGLE-FAMILY 1 (SF-1) DISTRICT FOR A 2.581-ACRE TRACT OF LAND IDENTIFIED AS TRACT 6 OF THE J. A. RAMSEY SURVEY, ABSTRACT NO. 183, CITY OF ROCKWALL, ROCKWALL COUNTY, TEXAS, AND BEING MORE SPECIFICALLY DESCRIBED AND DEPICTED IN EXHIBITS 'A' & 'B' OF THIS ORDINANCE; PROVIDING FOR SPECIAL CONDITIONS; PROVIDING FOR A PENALTY OF FINE NOT TO EXCEED THE SUM OF TWO THOUSAND DOLLARS (\$2,000.00) FOR EACH OFFENSE; PROVIDING FOR A SEVERABILITY CLAUSE: PROVIDING FOR A REPEALER CLAUSE; PROVIDING FOR AN EFFECTIVE DATE.

WHEREAS, the City has received a request from Adam Buczek of the Skorburg Company on behalf of Dr. Karl Erwin of the Estate of Karl W. Erwin for the approval of a <u>Zoning Change</u> from an Agricultural (AG) District to Single-Family 1 (SF-1) District for a 2.581-acre tract of land identified as Tract 6 of the J.A. Ramsey Survey, Abstract No. 183, City of Rockwall, Rockwall County, Texas, zoned Agricultural (AG) District, and more fully described and depicted in *Exhibits 'A' & 'B'* of this ordinance, which hereinafter shall be referred to as the *Subject Property* and incorporated by reference herein; and

**WHEREAS**, the Planning and Zoning Commission of the City of Rockwall and the governing body of the City of Rockwall in compliance with the laws of the State of Texas and the ordinances of the City of Rockwall have given the requisite notices by publication and otherwise, and have held public hearings and afforded a full and fair hearing to all property owners generally and to all persons interested in and situated in the affected area, and in the vicinity thereof, and the governing body in the exercise of its legislative discretion, has concluded that the Unified Development Code (UDC) [Ordinance No. 20-02] should be amended as follows:

NOW, THEREFORE, BE IT ORDAINED BY THE CITY COUNCIL OF THE CITY OF ROCKWALL, TEXAS:

**SECTION 1.** That the Unified Development Code (UDC) [Ordinance No. 20-02] of the City of Rockwall, Texas, as heretofore amended, be and the same are hereby amended by amending the zoning map of the City of Rockwall so as to change the zoning of the Subject Property from an Agricultural (AG) District to a Single-Family 1 (SF-1) District;

**SECTION 2.** That the *Subject Property* shall be used only in the manner and for the purposes provided for a Single-Family 1 (SF-1) District as stipulated in Section 01.01, *Use of Land and Buildings*, of Article 04, *Permissible Uses* and Section 03.01, *General Residential District Standards*, and Section 03.05, *Single-Family 1 (SF-1) District*, of Article 05, *District Development Standards*, of the Unified Development Code (UDC) [*Ordinance No. 20-02*] of the City of Rockwall as heretofore amended, as amended herein by granting of this zoning change,

and as maybe amended in the future;

**SECTION 3.** That the official zoning map of the City be corrected to reflect the changes in the zoning described herein;

**SECTION 4.** Any person, firm, or corporation violating any of the provisions of this ordinance shall be deemed guilty of a misdemeanor and upon conviction shall be punished by a penalty of fine not to exceed the sum of *Two Thousand Dollars* (\$2,000.00) for each offence and each and every day such offense shall continue shall be deemed to constitute a separate offense;

**SECTION 5.** If any section, paragraph, or provision of this ordinance or the application of that section, paragraph, or provision to any person, firm, corporation or situation is for any reason judged invalid, the adjudication shall not affect any other section, paragraph, or provision of this ordinance or the application of any other section, paragraph or provision to any other person, firm, corporation or situation, nor shall adjudication affect any other section, paragraph, or provision of the Unified Development Code (UDC) of the City of Rockwall, Texas, and the City Council declares that it would have adopted the valid portions and applications of the ordinance without the invalid parts and to this end the provisions for this ordinance are declared to be severable; and

**SECTION 6.** That all ordinances of the City of Rockwall in conflict with the provisions of this ordinance be and the same are hereby repealed, and all other ordinances of the City of Rockwall not in conflict with the provisions of this ordinance shall remain in full force and effect;

**SECTION 7.** That this ordinance shall take effect immediately from and after its passage.

PASSED AND APPROVED BY THE CITY COUNCIL OF THE CITY OF ROCKWALL, TEXAS, THIS THE  $2^{\rm ND}$  DAY OF JUNE, 2025.

ATTEST:	Tim McCallum, <i>Mayor</i>
Kristy Teague, City Secretary	
APPROVED AS TO FORM:	
Frank J. Garza, City Attorney	
1 <sup>st</sup> Reading: <u>May 19, 2025</u>	

2<sup>nd</sup> Reading: *June 2, 2025* 

# Exhibit 'A': Location Map

Address: 379 N. Country Lane

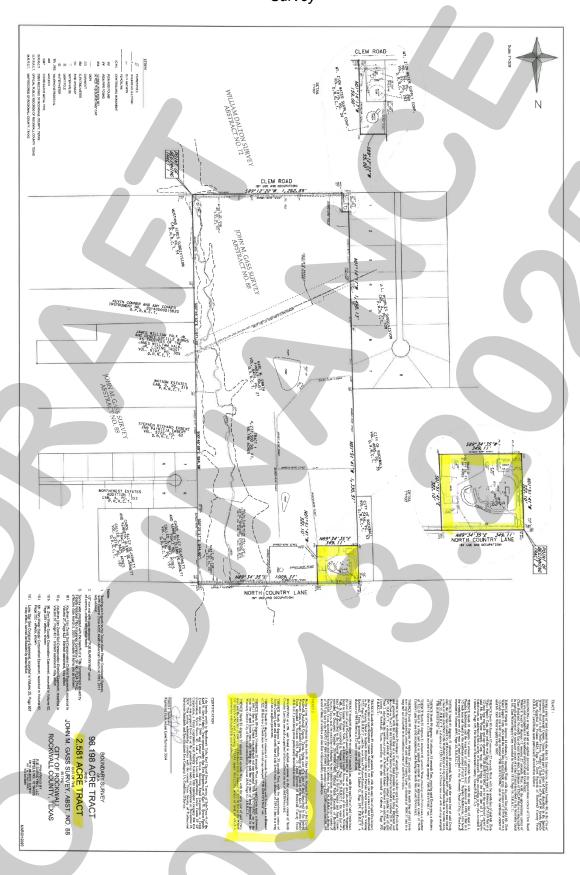
Legal Description: Tract 6 of the J.A. Ramsey Survey, Abstract No. 183



Z2025-018: Zoning Change from AG to SF-1 Ordinance No. 25-XX

Page | 3

## Exhibit 'B': Survey





#### **CITY OF ROCKWALL**

#### PLANNING AND ZONING MEMORANDUM

#### PLANNING AND ZONING DEPARTMENT

385 S. GOLIAD STREET • ROCKWALL, TX 75087 PHONE: (972) 771-7745 • EMAIL: PLANNING@ROCKWALL.COM

**TO:** Planning and Zoning Commission

**DATE:** May 13, 2025

**APPLICANT:** Luis and Elsa Cervantes

SUBJECT: Z2025-019; Specific Use Permit (SUP) for an Accessory Building at 251 Wayne Drive

On April 29, 2025, the applicants -- Luis and Elsa Cervantes -- sent an email to staff requesting to withdraw Case No. Z2025-019 (see Exhibit 'A'). According to Subsection 01.03, Application Withdrawal, of the Article 11, Development Application and Review Procedures, of the Unified Development Code (UDC), "(i)f an application requires notice to be published in the newspaper and/or notifications of a public hearing sent to affected property owners, such request for withdrawal of an application must be placed on the public hearing agenda and acted upon by the applicable body." This means that the Planning and Zoning Commission will need to vote on the applicant's request to withdraw. Should the Planning and Zoning Commission have any questions, staff will be available at the May 13, 2025 meeting.


From: Luis Cervantes
To: Guevara, Angelica
Subject: Luis & Elsa Cervantes

**Date:** Tuesday, April 29, 2025 10:43:45 AM

#### To whom it may concern

I am the owner at 251 Wayne Dr, Rockwall, TX 75032 i had requested a permit to be able to build a storage/ garge on my property, I am informing that I no longer will our want to continue with the build. I want to cancel the permit and want to say thank you for your time. We want to cancel it completely.

Sincerely Luis & Elsa Cervantes



**TO:** Planning and Zoning Commission

DATE: May 13, 2025
APPLICANT: Justin Jeffus

CASE NUMBER: Z2025-020; Specific Use Permit (SUP) for an Accessory Structure at 1214 East Fork Road

#### **SUMMARY**

Hold a public hearing to discuss and consider a request by Justin Jeffus for the approval of a <u>Specific Use Permit (SUP)</u> for an *Accessory Structure* that exceeds the maximum size on a 1.06-acre parcel of land identified Lot 2 of the Blase Addition, City of Rockwall, Rockwall County, Texas, zoned Single-Family 10 (SF-10) District, addressed as 1214 East Fork Road, and take any action necessary.

#### **BACKGROUND**

The subject property was annexed into the City of Rockwall on June 20, 1959 by *Ordinance No. 59-02* [*i.e. Case No. A1959-002*]. At the time of annexation, the subject property was zoned Single-Family 2 (SF-2) District. Sometime between January 3, 1972 and May 16, 1983, the subject property was rezoned from Single-Family 2 (SF-2) District to Single-Family 10 (SF-10) District. On January 22, 2008, the City Council approved a final plat [*i.e. Case No. P2007-036*] that established the subject property as Lot 2, Block 1, Blase Addition. According to the Rockwall Central Appraisal District (RCAD) there is an existing 4,735 SF single-family home that was constructed in 2008 situated on the subject property.

#### **PURPOSE**

The applicant -- *Justin Jeffus* -- is requesting approval of a <u>Specific Use Permit (SUP)</u> for the purpose of allowing the construction of a 655 SF *Accessory Structure* on the subject property.

#### ADJACENT LAND USES AND ACCESS

The subject property is located at 1214 East Fork Drive. The land uses adjacent to the subject property are as follows:

North:

Directly north of the subject property is a 4.32-acre parcel of land (*i.e.* Lot 3, Block 1, Blase Addition) zoned Single-Family 10 (SF-10) District. Beyond this is a 15.092-acre parcel of land (*i.e.* Lot 1, Block A, Rockwall Elementary School No. 9 Addition) that belongs to Rockwall Independent School District and is zoned Planned Development District 29 (PD-29). North of this is N. Lakeshore Drive Road, which is identified as a A4D (*i.e.* arterial, four (4) lane, divided roadway) on the Master Thoroughfare Plan contained in the OURHometown Vision 2040 Comprehensive Plan.

South:

Directly south of the subject property is East Fork Drive, which is identified as an *M4U* (i.e. major collector, four (4) lane, undivided roadway) on the Master Thoroughfare Plan contained in the OURHometown Vision 2040 Comprehensive Plan. Beyond this is Phase 3 of The Preserve Subdivision, which consists of 117 residential lots and has been in existence since August 31, 2007. These properties are zoned Planned Development District 41 (PD-41). South of this is Southwestern Drive, which is identified as a *Minor Collector* on the Master Thoroughfare Plan contained in the OURHometown Vision 2040 Comprehensive Plan.

East:

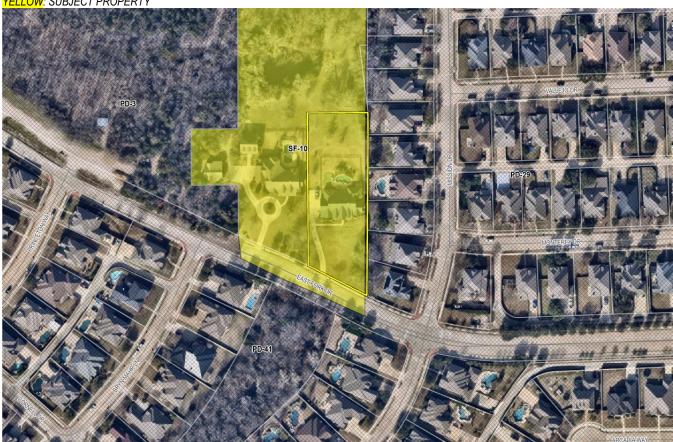
Directly east of the subject property are Phases 1, 1A, and 2 of the Lakeview Summit Subdivisions, which are all zoned Planned Development District 29 (PD-29). Beyond this is a vacant 4.6021-acre tract of land (*i.e. Tract 4 of the J.H.B. Jones Survey, Abstract No. 124 & the S.S. McCurry Survey, Abstract No. 146*), which is zoned Planned

Development District 56 (PD-56). East of this is SH-205, which is identified as a A4D (*i.e. arterial, four [4] lane, divided roadway*) on the Master Thoroughfare Plan contained in the OURHometown Vision 2040 Comprehensive Plan.

West:

Directly west of the subject property is a 4.32-acre parcel of land (*i.e. Lot 3, Block 1, Blase Addition*) zoned Single-Family 10 (SF-10) District. Beyond this is a vacant 9.623-acre tract of land which is part of a 13.3-acre tract of land (*i.e. Tract 11-3 of the A. Hanna Survey, Abstract No. 98*) zoned Planned Development District 3 (PD-3). East of this is a 0.8790-acre parcel of land (*i.e. Lot 2, Block A, North lake Shore Daycare*), which consists of a daycare (*i.e. Kiddie Academy*) and is zoned Planned Development District 41 (PD-41).

MAP 1: LOCATION MAP
YELLOW: SUBJECT PROPERTY



#### **CHARACTERISTICS OF THE PROJECT**

The applicant is requesting approval of a Specific Use Permit (SUP) for an *Accessory Structure* on the subject property. The structure is a total of 655 SF in size. The accessory structure has an approximate total height of 20-feet, 4½-inches or 15-feet, 2½-inches at the midpoint of the roof, with a 12:12 roof pitch. The proposed building elevations provided by the applicant indicate the structure will be clad in stone, have a brick or cast stone header, and consist of shaker siding. A chimney will also be incorporated into the structure.

#### CHARACTERISTICS OF THE REQUEST AND CONFORMANCE TO THE CITY'S CODES

According to Article 13, *Definitions*, of the Unified Development Code (UDC) a *Residential Accessory Building or Structure* is defined as "(a) supplementary structure or building on a residential property that is secondary to the primary dwelling and serves a supportive or complementary function. These structures are typically used for purposes such as storage, recreation, or housing equipment and are ancillary to the primary residential use of the property." In addition, according to Subsection 07.04, *Accessory Structure Development Standards*, of Article 05, *District Development Standards*, of the Unified Development Code (UDC) an *Accessory Building* in a Single-Family 10 (SF-10) District is permitted by-right up to 144 SF and 15-feet in height. In this case,

the proposed *Accessory Building* is exceeding both the size and height requirements. The proposed *Accessory Building* is approximately 655 SF in size and 20-feet, 4½-inches in total height. That being said, the height of an *Accessory Building* with a pitched roof is taken at the midpoint of the roof pitch. Given this, the height of the proposed *Accessory Building* is 15-feet, 2½-inches. Based on this, the applicant is requesting approval of an *Accessory Structure* that exceeds the maximum permissible size by 511 SF and exceeds the maximum height by 2½-inches.

In addition, each property shall be permitted one (1) detached garage up to 625 SF and one (1) accessory building up to 144 SF or two (2) accessory buildings up to 144 SF each. If a property has an existing accessory building greater than 144 SF, no additional accessory buildings or detached garages shall be permitted. In this case, the proposed structure would be the only accessory building on the subject property and would be greater than the maximum permissible size. If approved, no other accessory structures would be permitted on the subject property.

If the applicant's Specific Use Permit (SUP) is approved, staff has included operational conditions in the Specific Use Permit (SUP) ordinance that tie down the size and height of the proposed structure. With this being said, the approval of a Specific Use Permit (SUP) request is a discretionary decision for the City Council pending a recommendation from the Planning and Zoning Commission.

#### **NOTIFICATIONS**

On April 18, 2025, staff mailed 75 property owner notifications to property owners and occupants within 500-feet of the subject property. Staff also notified the Rockwall Shores, The Shores on Lake Ray Hubbard, Lakeview Summit, and The Preserve Homeowner's Associations (HOAs), which are the only Homeowner's Associations (HOAs) or Neighborhood Organizations within 1,500-feet of the subject property participating in the Neighborhood Notification Program. Additionally, staff posted a sign on the subject property, and advertised the public hearings in the Rockwall Herald Banner as required by the Unified Development Code (UDC). At the time this report was drafted, staff has not received any notices in reference to the applicant's request.

#### **CONDITIONS OF APPROVAL**

If the Planning and Zoning Commission chooses to recommend approval of the applicant's request for a <u>Specific Use Permit</u> (SUP) to construct an *Accessory Building* on the subject property, then staff would propose the following conditions of approval:

- (1) The applicant shall be responsible for maintaining compliance with the operational conditions contained in the <u>Specific Use</u> <u>Permit (SUP)</u> ordinance and which are detailed as follows:
  - (a) The development of the *Accessory Structure* shall generally conform to the <u>Site Plan</u> as depicted in *Exhibit 'B'* of the Specific Use Permit (SUP) ordinance.
  - (b) The Accessory Structure shall generally conform to the <u>Building Elevations</u> as depicted in Exhibit 'C' of the Specific Use Permit (SUP) ordinance.
  - (c) The Accessory Structure shall not exceed a maximum height of 20-feet, 41/4-inches.
  - (d) The Accessory Structure shall not exceed a maximum size of 655 SF.
  - (e) The Accessory Structure shall not be sold or conveyed separately from the single-family home without meeting the requirements of the zoning district and subdivision ordinance; and,
  - (f) No additional Accessory Structures may be constructed on the Subject Property.
- (2) Any construction resulting from the approval of this <u>Specific Use Permit (SUP)</u> request shall conform to the requirements set forth by the Unified Development Code (UDC), the International Building Code (IBC), the Rockwall Municipal Code of Ordinances, city adopted engineering and fire codes and with all other applicable regulatory requirements administered and/or enforced by the state and federal government.



#### **DEVELOPMENT APPLICATION**

City of Rockwall Planning and Zoning Department 385 S. Goliad Street Rockwall, Texas 75087

١.	IAFF	USE	ONL	Y .	_
					_

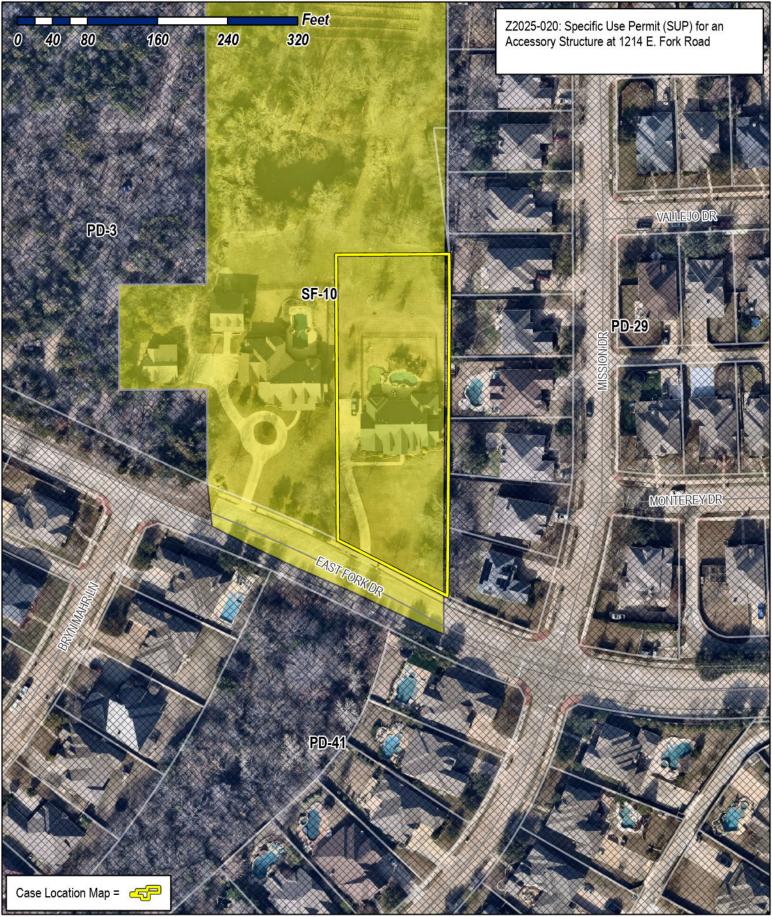
PLANNING & ZONING CASE NO.

<u>NOTE:</u> THE APPLICATION IS NOT CONSIDERED ACCEPTED BY THE CITY UNTIL THE PLANNING DIRECTOR AND CITY ENGINEER HAVE SIGNED BELOW.

DIRECTOR OF PLANNING:

**CITY ENGINEER:** 

PLEASE CHECK THE AP	PROPRIATE BOX BELOW	TO INDICATE THE	TYPE OF	DEVELOPMENT REQU	JEST [SELECT O	NLY ONE BOX	1:	
PLATTING APPLICATION FEES:  ☐ MASTER PLAT (\$100.00 + \$15.00 ACRE) 1  ☐ PRELIMINARY PLAT (\$200.00 + \$15.00 ACRE) 1  ☐ FINAL PLAT (\$300.00 + \$20.00 ACRE) 1  ☐ REPLAT (\$300.00 + \$20.00 ACRE) 1  ☐ AMENDING OR MINOR PLAT (\$150.00)  ☐ PLAT REINSTATEMENT REQUEST (\$100.00)			ZONING APPLICATION FEES:  ☐ ZONING CHANGE (\$200.00 + \$15.00 ACRE)  ☐ SPECIFIC USE PERMIT (\$200.00 + \$15.00 ACRE)  ☐ PD DEVELOPMENT PLANS (\$200.00 + \$15.00 ACRE)  ☐ OTHER APPLICATION FEES: ☐ TREE REMOVAL (\$75.00) ☐ VARIANCE REQUEST/SPECIAL EXCEPTIONS (\$100.00)  2					
SITE PLAN APPLICA  SITE PLAN (\$250.0  AMENDED SITE P		CAPING PLAN (\$10	00.00)	NOTES: 1: IN DETERMINING THE PER ACRE AMOUNT. FOR A \$1,000.00 FEE WII INVOLVES CONSTRUCT PERMIT.	OR REQUESTS ON LESS LL BE ADDED TO THE	THAN ONE ACRE, APPLICATION FE	ROUND UP TO ONI	E (1) ACRE. UEST THAT
PROPERTY INFOR	MATION (PLEASE PRIN	rj						
ADDRESS	1214 fast =	Fork Rd						
SUBDIVISION	Blase Addit	ion			LOT	2	BLOCK	1
GENERAL LOCATION	North Rocku	vall						
ZONING, SITE PLA	N AND PLATTING I	NFORMATION	[PLEASE	PRINT]				
CURRENT ZONING	Residential			CURRENT USE	Desident	ial		
PROPOSED ZONING				PROPOSED USE				
ACREAGE		LOTS [CI	JRRENT]	1	LOTS [	PROPOSED]	1	
	LATS: BY CHECKING THIS I PROVAL PROCESS, AND FAI IIAL OF YOUR CASE.							
OWNER/APPLICAN	T/AGENT INFORM	ATION [PLEASE I	PRINT/CHEC	K THE PRIMARY CONT	ACT/ORIGINAL SIG	NATURES ARE I	REQUIRED]	
□ OWNER		ffus		☐ APPLICANT	Justi			
CONTACT PERSON	Justin J.		C	ONTACT PERSON		n Jeff		
ADDRESS	1214 East	Fork Kd		ADDRESS	1214.	East Foi	ik Kid	
CITY, STATE & ZIP	Rockwall TX	75087		CITY, STATE & ZIP	Rockw	oll TX =	75027	
PHONE	214-801-01			PHONE		01-009		
E-MAIL	jjeffs@m			E-MAIL		s@my o		
		DAY PERSONALLY A		Justin J	_ * "	•	THE UNDERSI	
\$ 215.90 INFORMATION CONTAINED	M THE OWNER FOR THE PURP TO COVER THE C 20 <b>25</b> BY SIGNI WITHIN THIS APPLICATION TO WITH THIS APPLICATION, IF S	OST OF THIS APPLICATION ONG THIS APPLICATION ON THE PUBLIC. THE	ATION, HAS E DN, I AGREE E CITY IS AL	BEEN PAID TO THE CITY ( THAT THE CITY OF ROC LSO AUTHORIZED AND	OF ROCKWALL ON TI KWALL (I.E. "CITY") I PERMITTED TO REI	HIS THE S AUTHORIZED . PRODUCE ANY	5 <b>† h</b> AND PERMITTED	DAY O TO PROVID INFORMATIO
GIVEN UNDER MY HAND AN	ID SEAL OF OFFICE ON THIS	THE 15th DAY OF	Apri	20.25		My Co	mmission Expir 0/18/2025 Notary ID 33396957	res
NOTARY PUBLIC IN AND FO		Marta 1	aalillo		MV COMM	SSION EXPIRES	10/18/	125
	AT THE OTHER OF TENNIS	Harry 1	Wallin		WI COMMINIO	JOI ON LAN INLU	10/10/	NO





# City of Rockwall Planning & Zoning Department 385 S. Goliad Street Rockwall, Texas 75087 (D): (070) 774 7745

(P): (972) 771-7745 (W): www.rockwall.com

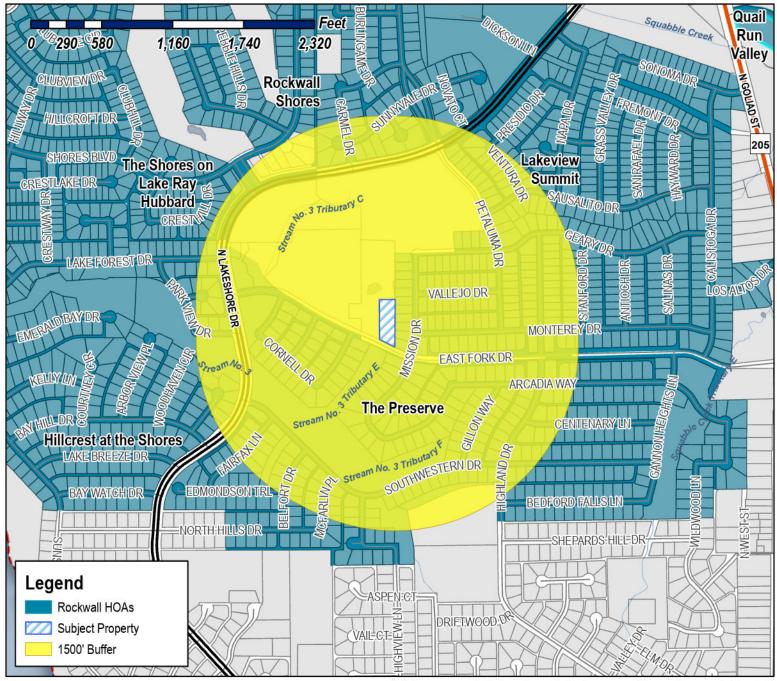
The City of Rockwall GIS maps are continually under development and therefore subject to change without notice. While we endeavor to provide timely and accurate information, we make no guarantees. The City of Rockwall makes no warranty, express or implied, including warranties of merchantability and fitness for a particular purpose. Use of the information is the sole responsibility of the user.





The City of Rockwall GIS maps are continually under development and therefore subject to change without notice. While we endeavor to provide timely and accurate information, we make no guarantees. The City of Rockwall makes no warranty, express or implied, including warranties of merchantability and fitness for a particular purpose. Use of the information is the sole responsibility of the user.





**Case Number**: Z2025-020

Case Name: Specific Use Permit (SUP)

for an Accessory Structure

Case Type: Zoning

**Zoning:** Single-Family 10 (SF-10) District

Case Address: 1214 E. Fork Road

Date Saved: 4/21/2025

For Questions on this Case Call (972) 771-7745



From: Zavala, Melanie

Cc: Miller, Ryan; Lee, Henry; Ross, Bethany; Guevara, Angelica

Subject: Neighborhood Notification program [Z2025-020]

Date: Wednesday, April 23, 2025 3:22:59 PM

Attachments: Public Notice (04.21.2025).pdf

HOA Map (04.21.2025).pdf

#### HOA/Neighborhood Association Representative:

Per your participation in the Neighborhood Notification Program, you are receiving this notice to inform your organization that a zoning case has been filed with the City of Rockwall that is located within 1,500-feet of the boundaries of your neighborhood. As the contact listed for your organization, you are encouraged to share this information with the residents of your subdivision. Please find the attached map detailing the property requesting to be rezoned in relation to your subdivision boundaries. Additionally, below is the summary of the zoning case that will be published in the Rockwall Herald Banner on Friday, April 25, 2025. The Planning and Zoning Commission will hold a public hearing on Tuesday, May 13, 2025 at 6:00 PM, and the City Council will hold a public hearing on Monday, May 19, 2025 at 6:00 PM. Both hearings will take place at 6:00 PM at City Hall, 385 S. Goliad, Rockwall, TX 75087.

All interested parties are encouraged to submit public comments via email to <a href="Planning@rockwall.com">Planning@rockwall.com</a> at least 30 minutes in advance of the meeting. Please include your name, address, and the case number your comments are referring to. These comments will be read into the record during each of the public hearings. Additional information on all current development cases can be found on the City's website: <a href="https://sites.google.com/site/rockwallplanning/development/development-cases.">https://sites.google.com/site/rockwallplanning/development/development-cases.</a>

Z2025-020: SUP for an Accessory Structure

Hold a public hearing to discuss and consider a request by Justin Jeffus for the approval of a <u>Specific Use Permit (SUP)</u> for an Accessory Structure that exceeds the maximum size on a 1.06-acre parcel of land identified Lot 2 of the Blase Addition, City of Rockwall, Rockwall County, Texas, zoned Single-Family 10 (SF-10) District, addressed as 1214 East Fork Road, and take any action necessary.

Thank you,

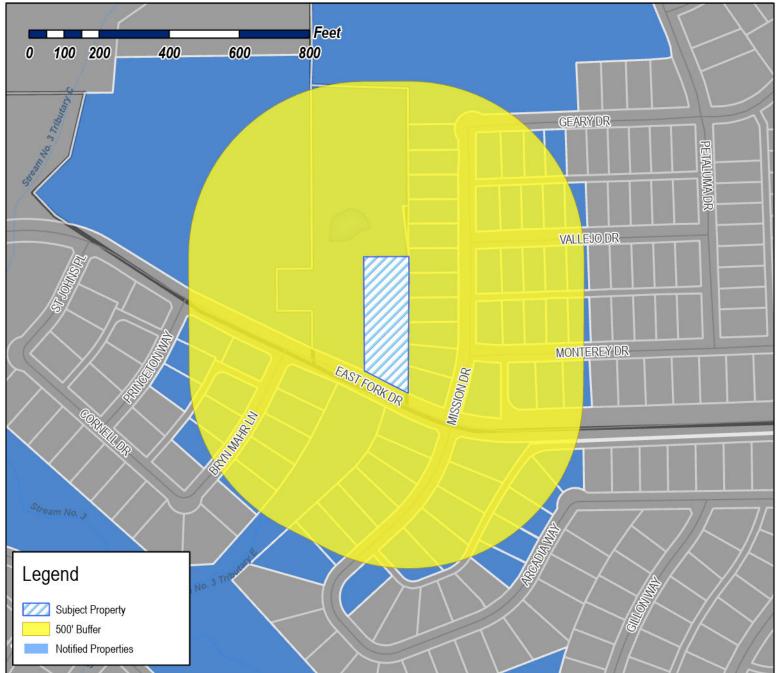
Melanie Zavala

Planning & Zoning Coordinator | Planning Dept. | City of Rockwall 385 S. Goliad Street | Rockwall, TX 75087 | Planning & Zoning Rockwall 972-771-7745 Ext. 6568



The City of Rockwall GIS maps are continually under development and therefore subject to change without notice. While we endeavor to provide timely and accurate information, we make no guarantees. The City of Rockwall makes no warranty, express or implied, including warranties of merchantability and fitness for a particular purpose. Use of the information is the sole responsibility of the user.





Case Number: Z2025-020

Case Name: Specific Use Permit (SUP)

for an Accessory Structure

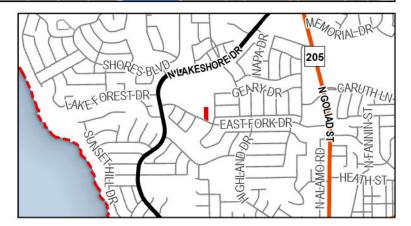
Case Type: Zoning

**Zoning:** Single-Family 10 (SF-10) District

Case Address: 1214 E. Fork Road

Date Saved: 4/21/2025

For Questions on this Case Call: (972) 771-7745



JEFFUS JUSTIN AND ERIN 1214 E FORK ROCKWALL, TX 75087 BLASE CHRISTOPHER & JILL 1220 E FORK ROCKWALL, TX 75087 BIZO LLC 1220 E FORK ROCKWALL, TX 75087

BREC ENTERPRISES LLC 1220 E FORK DRIVE ROCKWALL, TX 75087 ANZAI BYRON H 1239 MISSION DRIVE ROCKWALL, TX 75087 HUX MARK 1245 MISSION DR ROCKWALL, TX 75087

CONFIDENTIAL 1251 MISSION DR ROCKWALL, TX 75087 WANG JESSE AND LESLIE C ROACH 1257 Mission Dr Rockwall, TX 75087

MARTINEZ GLORIA & JOSE LUIS AND AUBREY MARTINEZ 1263 MISSION DR ROCKWALL, TX 75087

MAHROUMI MOHAMMAD AND PARISA SHAHBAZI MANOCHEHR KIANPOUR 1269 MISSION DRIVE ROCKWALL, TX 75087

RESIDENT 1275 MISSION DR ROCKWALL, TX 75087 RESIDENT 1281 MISSION DR ROCKWALL, TX 75087

CHANDLER JEFFREY & KIMBERLY 1293 MISSION DR ROCKWALL, TX 75087 GUANCIAL JOSEPH LOUIS AND SOPHIA XUAN VO 1299 MISSION DR ROCKWALL, TX 75087 RESIDENT 1325 PETALUMA DR ROCKWALL, TX 75087

CLARK CHARLES L AND SANDRA J CLARK 1395 Tanglevine Ln Rockwall, TX 75087

WALSER JERRY B & DEBBIE K 1450 ASHBOURNE DR ROCKWALL, TX 75087 LING JOYCE H & ROBERT H 17736 LILIANA CT ROWLAND HEIGHTS, CA 91748

LERNER ROBER THOMAS AND STEPHANIE 620 ARCADIA WAY ROCKWALL, TX 75087 BYRD CHRISTOPHER A & CARRIE E 622 ARCADIA WAY ROCKWALL, TX 75087 GILBERT JACOB AND ELIZABETH 624 ARCADIA WAY ROCKWALL, TX 75087

BARKER MARION CARLISLE JR AND DENISE JIMENEZ 626 ARCADIA DR ROCKWALL, TX 75087

QUAGLIANA DOUGLAS 628 ARCADIA DR ROCKWALL, TX 75087 CAMPBELL DUNCAN AND TIFFANY 629 ARCADIA WAY ROCKWALL, TX 75087

BLACK RICARDO N & LORY C 655 MISSION DR ROCKWALL, TX 75087 JOHN AND JENNIFER JANAK FAMILY TRUST
JOHN PAUL JANAK AND JENNIFER LEIGH JANAK TRUSTEES
656 MISSION DR
ROCKWALL, TX 75087

MALONE CLANTON 657 MISSION DR ROCKWALL, TX 75087

HULL JEFFREY C AND CARLA R 659 MISSION DR ROCKWALL, TX 75087 VILLAFANA BILL G & DIANE B 660 MISSION DR ROCKWALL, TX 75087 CUMMINGS TERRENCE J & CHERYL L 661 MISSION DR ROCKWALL, TX 75087 WELLS WESTLEY ADAM AND LEEANN 662 MISSION DRIVE ROCKWALL, TX 75087 COLLIER JAMES P AND LINDA K 663 MISSION DRIVE ROCKWALL, TX 75087 EBEIER JOHN C & DANIELLE B EBEIER 664 MISSION DR ROCKWALL, TX 75087

RAMSEY JAMES & CYNTHIA 665 MISSION DR ROCKWALL, TX 75087 BLACKWELL DEREK AND CASSIE 667 MISSION DR ROCKWALL, TX 75087 JACKSON TRACY & RETHA 668 MISSION DR ROCKWALL, TX 75087

AARON F DAVIS AND AMANDA M DAVIS LIVING TRUST AARON F DAVIS AND AMANDA M DAVIS - CO-TRUSTEES 670 Mission Dr Rockwall, TX 75087

JOHNSTON KERRY A AND ELIZABETH A 672 BRYN MAHR ROCKWALL, TX 75087 GRAVES JAMES GREGORY & ALISHA DIANE 673 BRYN MAHR LN ROCKWALL, TX 75087

VOTTERI CHRISTOPHER MARK & BONNIE DARLINDA 674 BRYN MAHR LN ROCKWALL, TX 75087 FLYNT MARK A & JOAN L TRUSTEES FLYNT FAMILY LIVING TRUST 674 PRINCETON WAY ROCKWALL, TX 75087

TREVINO RAUL & MARIA J 675 BRYN MAHR LANE ROCKWALL, TX 75087

NORVILLE HORACE SCOTT AND HEATHER
JACKSON
676 BRYN MAHR LANE
ROCKWALL, TX 75087

COPPER BEECH TRUST
JAMES MICHAEL KARRETT JR AND RAFFAELA
LENA KARRETT - CO-TRUS
676 PRINCETON WAY
ROCKWALL, TX 75087

PALMER JAMIE A AND MITCHELL 677 BRYN MAHR LN ROCKWALL, TX 75087

SOLOMON BRIAN & KELLY 678 BRYN MAHR LANE ROCKWALL, TX 75087 OGBONNA OBIOMA 678 PRINCETON WAY ROCKWALL, TX 75087 BARKER CHARLES W & LISA M 680 BRYN MAHR LANE ROCKWALL, TX 75087

CORONADO JIMMY AND SHANNA V 681 BRYN MAHR LN ROCKWALL, TX 75087 SANDOVAL YSIDRO ANTHONY III AND LESLIE AUDRA 727 MONTEREY DR ROCKWALL, TX 75087

ZUVER MARSHA 730 MONTEREY DR ROCKWALL, TX 75087

HOLTZ PAMELA JEAN AND TIMOTHY MICHAEL 730 VALLEJO DRIVE ROCKWALL, TX 75087 GARCIA RUDOLPH L & ALMA C 731 VALLEJO DR ROCKWALL, TX 75087 ALVARADO JOSE & ROXANA 733 MONTEREY DR ROCKWALL, TX 75087

RESIDENT 736 MONTEREY DR ROCKWALL, TX 75087 WARNICK DAVID S & KELLY S 736 VALLEJO DR ROCKWALL, TX 75087 RESIDENT 737 GEARY DR ROCKWALL, TX 75087

PATTERSON RONYA R & MARY W 737 VALLEJO DR ROCKWALL, TX 75087 BLACKNALL SHARITA & ANTHONY 739 MONTEREY DR ROCKWALL, TX 75087 MATTHEWS SAMUEL JERRY LIFE ESTATE SARAH J MATTHEWS 742 MONTEREY DRIVE ROCKWALL, TX 75087 BEYENE RAHEL ERMIAS KUMSA 742 VALLEJO DR ROCKWALL, TX 75087

RAMSEY JON PAUL & JENNY H 743 GEARY DR ROCKWALL, TX 75087 CHASE MICHAEL B & TIFFANY CHASE 743 VALLEJO DR ROCKWALL, TX 75087

ESTRADA ALVIO R AND JANIS P 748 MONTEREY DR ROCKWALL, TX 75087 WILLINGHAM CAREY AND KENDA 748 VALLEJO DR ROCKWALL, TX 75087 WALKOWICZ MEGAN D 749 GEARY DRIVE ROCKWALL, TX 75087

COOPER BRADY E & DIANE J 749 VALLEJO DR ROCKWALL, TX 75087 DODSON HUA 751 MONTEREY DR ROCKWALL, TX 75087 RESIDENT 754 VALLEJO DR ROCKWALL, TX 75087

BUCHANAN DONALD BLAKE AND CHRISTINA MARIE 754 MONTEREY DRIVE ROCKWALL, TX 75087

RESIDENT 755 GEARY DR ROCKWALL, TX 75087 ALSROUJI ALAA AND DOAA ALSROUJI 755 VALLEJO DR ROCKWALL, TX 75087

SIMMONS INVESTMENTS LLC 8172 CHURCH STEEPLE ST LAS VEGAS, NV 89131 PRESERVE HOMEOWNERS ASSOC INC C/O REALMANAGE P.O. BOX 702348 DALLAS, TX 75370

PROGRESS RESIDENTIAL BORROWER 23 LLC PO BOX 4090 SCOTTSDALE, AZ 85261 Property Owner and/or Resident of the City of Rockwall:

You are hereby notified that the City of Rockwall Planning and Zoning Commission and City Council will consider the following application:

#### Z2025-020: Specific Use Permit (SUP) for an Accessory Structure at 1214 East Fork Road

Hold a public hearing to discuss and consider a request by Justin Jeffus for the approval of a Specific Use Permit (SUP) for an Accessory Structure that exceeds the maximum size on a 1.06-acre parcel of land identified Lot 2 of the Blase Addition, City of Rockwall, Rockwall County, Texas, zoned Single-Family 10 (SF-10) District, addressed as 1214 East Fork Road, and take any action necessary.

For the purpose of considering the effects of such a request, the Planning and Zoning Commission will hold a public hearing on Tuesday, May 13, 2025 at 6:00 PM, and the City Council will hold a public hearing on Monday, May 19, 2025 2025 at 6:00 PM. These hearings will be held in the City Council Chambers at City Hall, 385 S. Goliad Street.

As an interested property owner, you are invited to attend these meetings. If you prefer to express your thoughts in writing please return the form to:

#### Angelica Guevara

Rockwall Planning and Zoning Dept. 385 S. Goliad Street Rockwall, TX 75087

You may also email your comments to the Planning Department at planning@rockwall.com. If you choose to email the Planning Department please include your name and address for identification purposes.

Your comments must be received by Monday, May 19, 2025 at 4:00 PM to ensure they are included in the information provided to the City Council.

Sincerely,

Ryan Miller, AICP

Director of Planning & Zoning





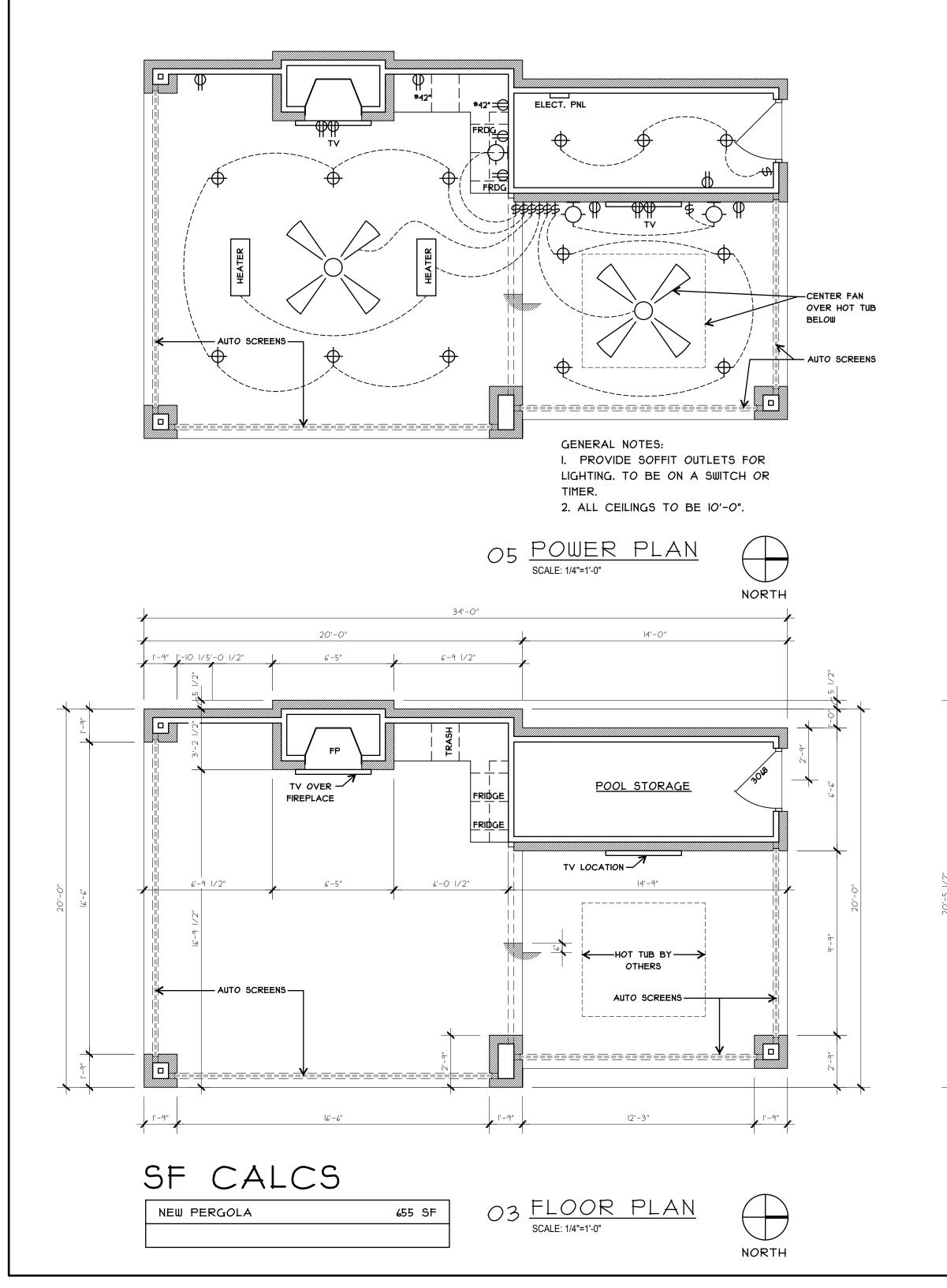
MORE INFORMATION ON THIS CASE CAN BE FOUND AT: https://sites.google.com/site/rockwallplanning/development/development-cases
PLEASE RETURN THE BELOW FORM
Case No. Z2025-020: Specific Use Permit (SUP) for an Accessory Structure at 1214 East Fork Road
Please place a check mark on the appropriate line below:
☐ I am in favor of the request for the reasons listed below.
☐ I am opposed to the request for the reasons listed below.
Name:
Address:

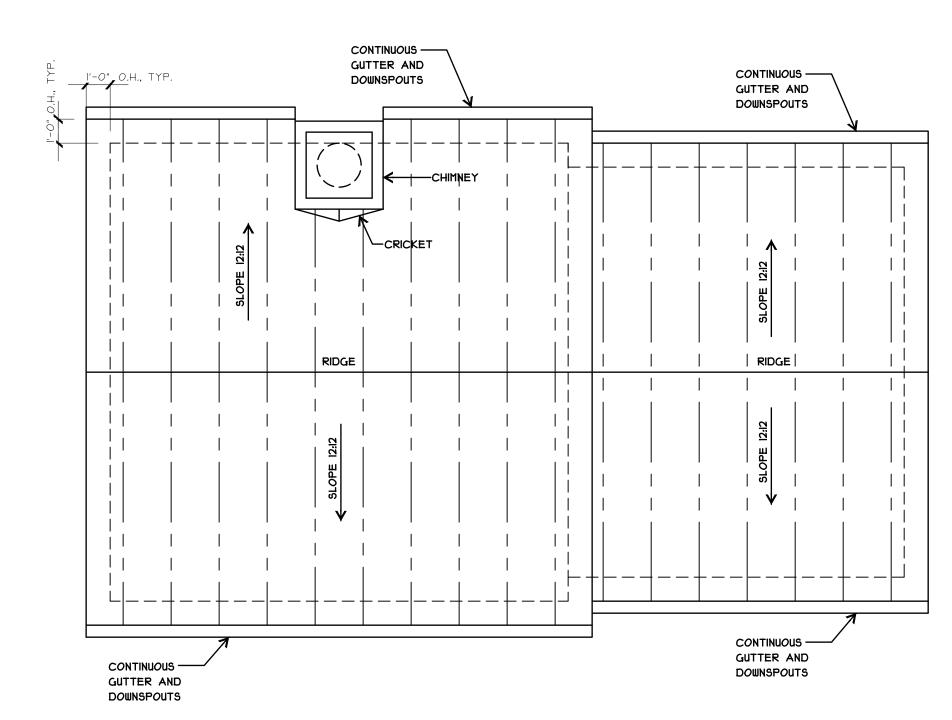
Tex. Loc. Gov. Code, Sec. 211.006 (d) If a proposed change to a regulation or boundary is protested in accordance with this subsection, the proposed change must receive, in order to take effect, the affirmative vote of at least three-fourths of all members of the governing body. The protest must be written and signed by the owners of at least 20 percent of either: (1) the area of the lots or land covered by the proposed change; or (2) the area of the lots or land immediately adjoining the area covered by the proposed change and extending 200 feet from that area.

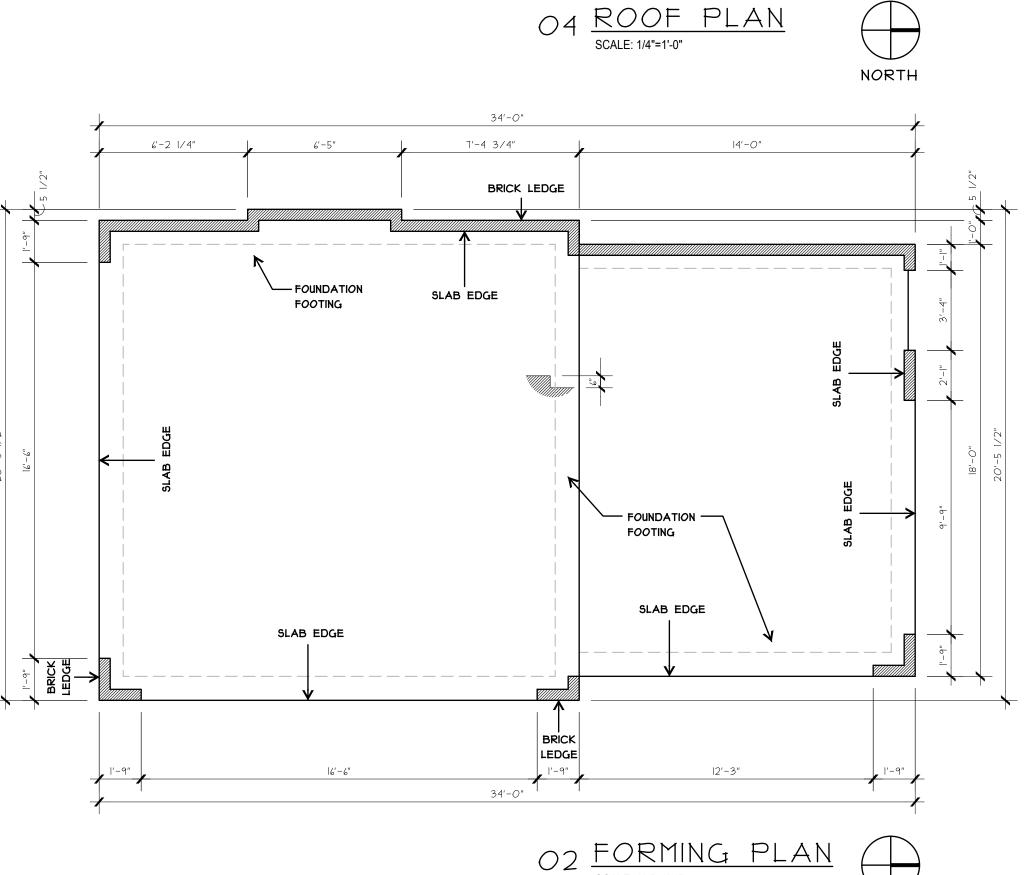
PLEASE SEE LOCATION MAP OF SUBJECT PROPERTY ON THE BACK OF THIS NOTICE

# NEW PERGOLA

1214 E. FORK RD. ROCKWALL, TX 75087







NORTH

### ELECTRICAL NOTES:

1.) CONSULT LOCAL UTILITY & LOCAL CODES FOR PROPER GROUNDING

2.) RECEPTACLES SHALL BE SPACED ACCORDINGLY SO THAT AT NO POINT ALONG THE FLOOR LINE IS MORE THAN 6'-0" FROM AN OUTLET. NO SPACES FURTHER APART THAN 12" UNLESS NOTED OTHERWISE OR PER ANY SPECIFIC CODES.

3.) ALL RECEPTACLES OUTDOORS SHALL BE PROTECTED BY A GROUND FAULT INTERRUPTION SYSTEM (GFI) AND AS NOTED ON THE DRAWINGS.
4.) SWITCH PLATES TO BE PLACED AT 42" ABOVE FINISH FLOOR TO CENTER OF SWITCH TYPICAL.
5.) ALL LIGHTING FIXTURES LOCATED IN STORAGE AREAS SHALL BE

5.) ALL LIGHTING FIXTURES LOCATED IN STORAGE AREAS SHALL BE LOCATED A MINIMUM OF 18" FROM ALL SHELVING.

### GENERAL NOTES:

I.) COMPLY WITH ALL STATE AND LOCAL

BUILDING CODES, ORDINANCES REGULATIONS
CONCERNING AND PERTAINING TO CONSTRUCTION
2.) CONNECT ALL WATER, GAS, ELECTRIC,
ETC.,TO EXISTING UTILITIES IN ACCORDANCE

ETC.,TO EXISTING UTILITIES IN ACCORDANCE WITH LOCAL CITY BUILDING CODES.

3.) PROVIDE TERMITE PROTECTION OVER COMPACTED OR GRANULAR FILL CODE.

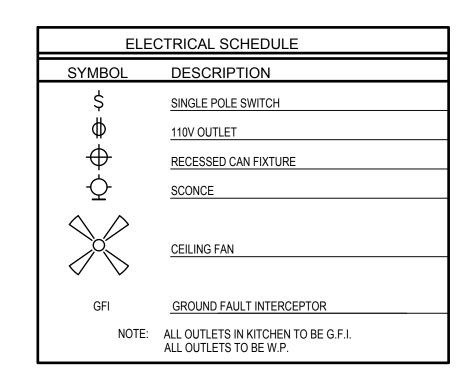
4.)ALL FOOTINGS ARE TO EXTEND 12" BELOW

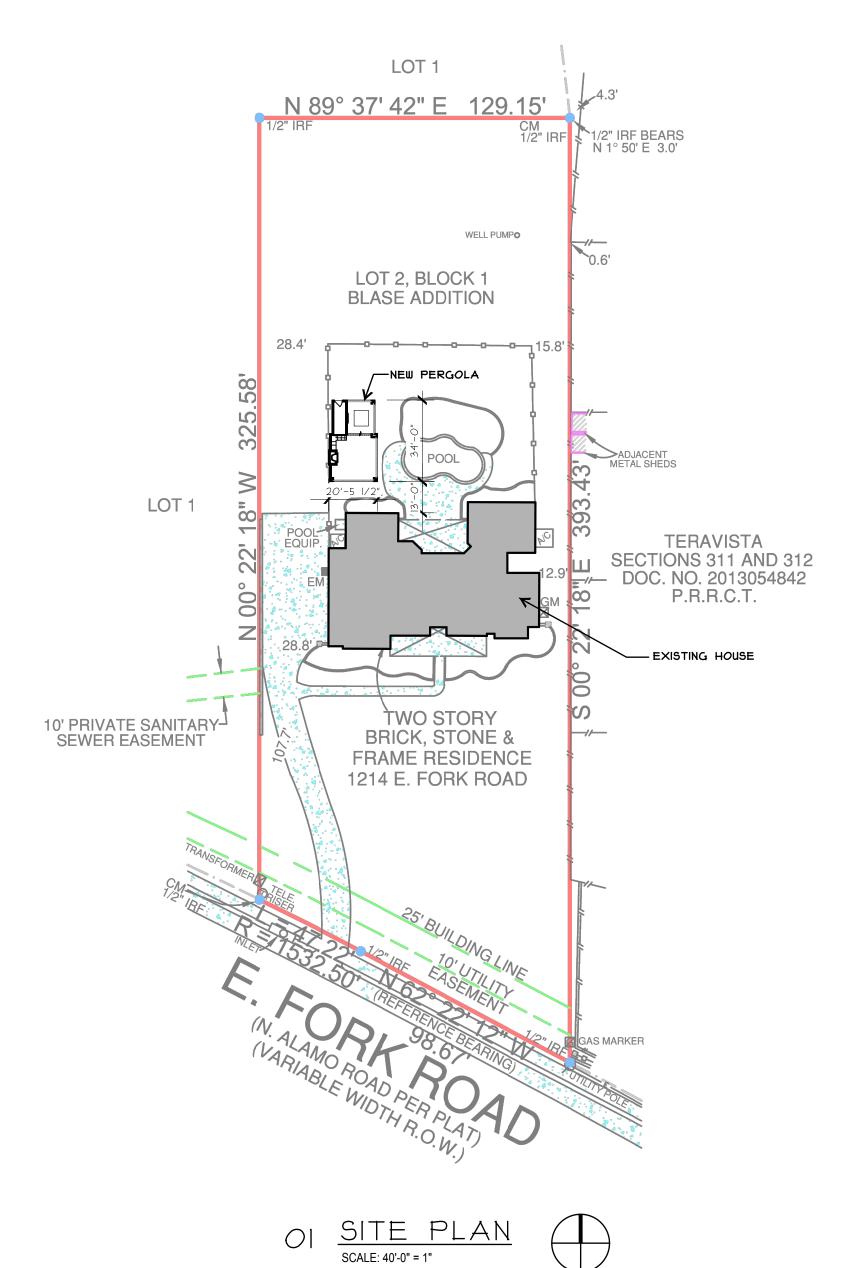
GRADE MINIMUM PER LOCAL CODE.

5.) PROVIDE VENTILATION EQUAL TO 1 SQ. FT.

PER. 150 SQ. FT. OF ATTIC OR PER LOCAL

CODES.






NORTH



A NEW PERGOLA

1214 E FORK ROAD ROCKWALL, TX

ISSUE LOG					
DATE ISSUE	DESCRIPTION				
03/12/25	FOR PERMIT				



### ISSUED FOR:

PRELIMINARY NOT FOR CONSTRUCTION
BIDDING / PERMIT

REVISION / ADDENDUM
FOR CONSTRUCTION



CONTRACTOR: MATT BENEDETTO
HIGHVIEW HOMES, LLC
mattbenedetto@hotmail.com
214-454-8033

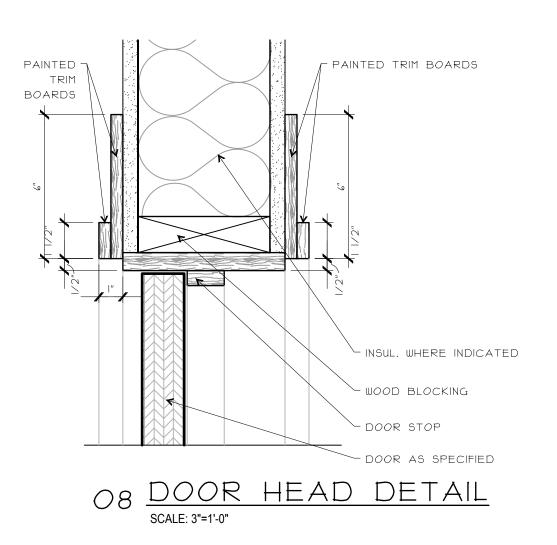
DESIGNER: PATRA PHILIPS
FANNINGPHILIPS DESIGN
patra@fanningphilips.com
214-284-8734

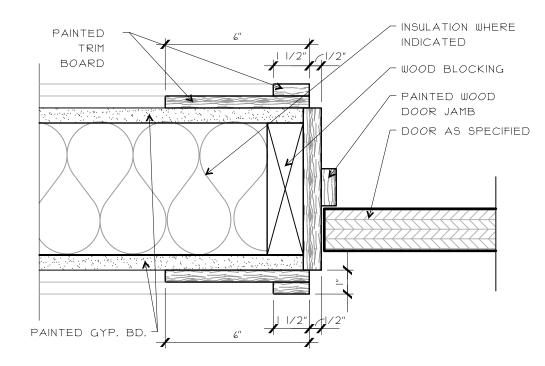
ARCH. PROJ. #: SCALE:
21890 REF. DRAWING

SHEET NO.

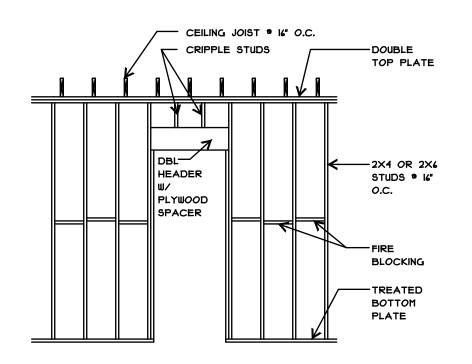
Δ1 0

NOTES, PLANS

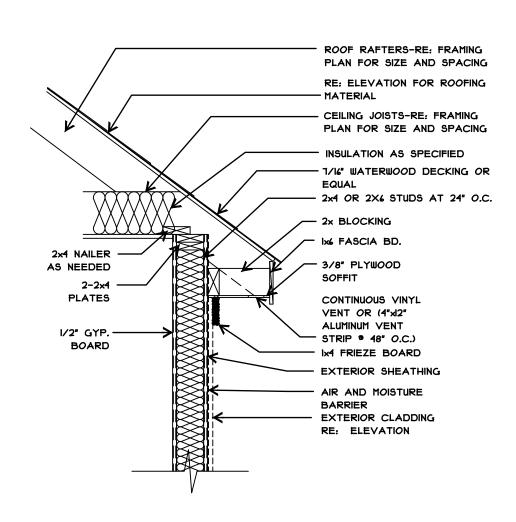




# OT DOOR JAMB DETAIL

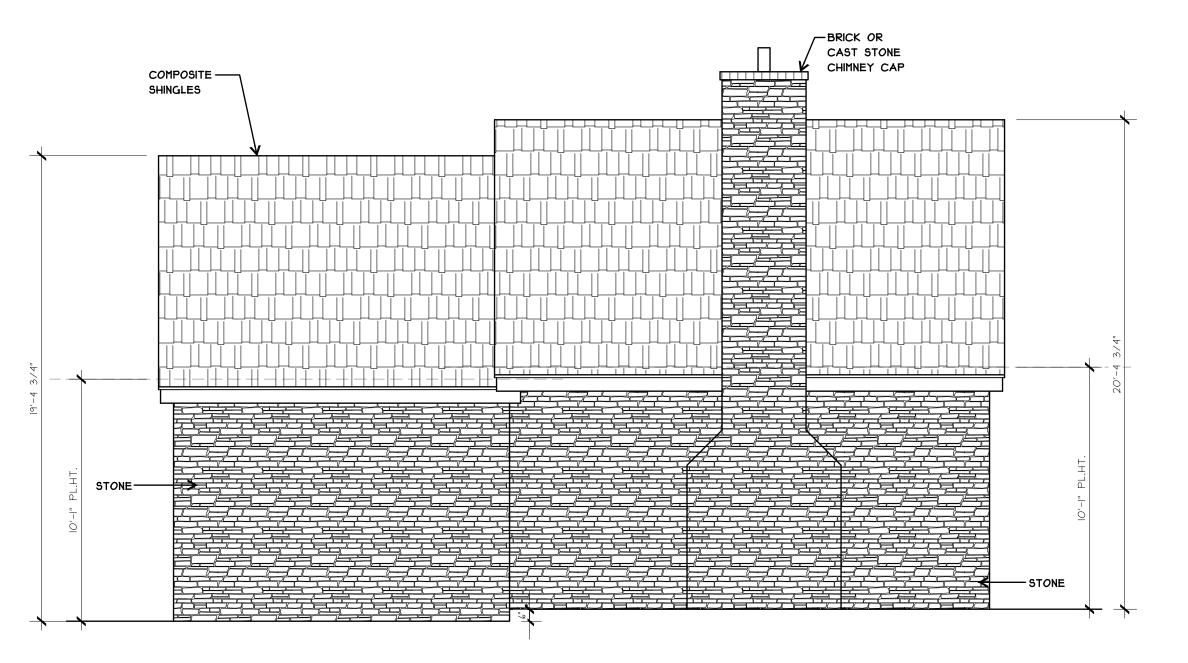


TYP. DOOR 06 FRAMING DIAGRAM
SCALE: 1/4"=1'-0"



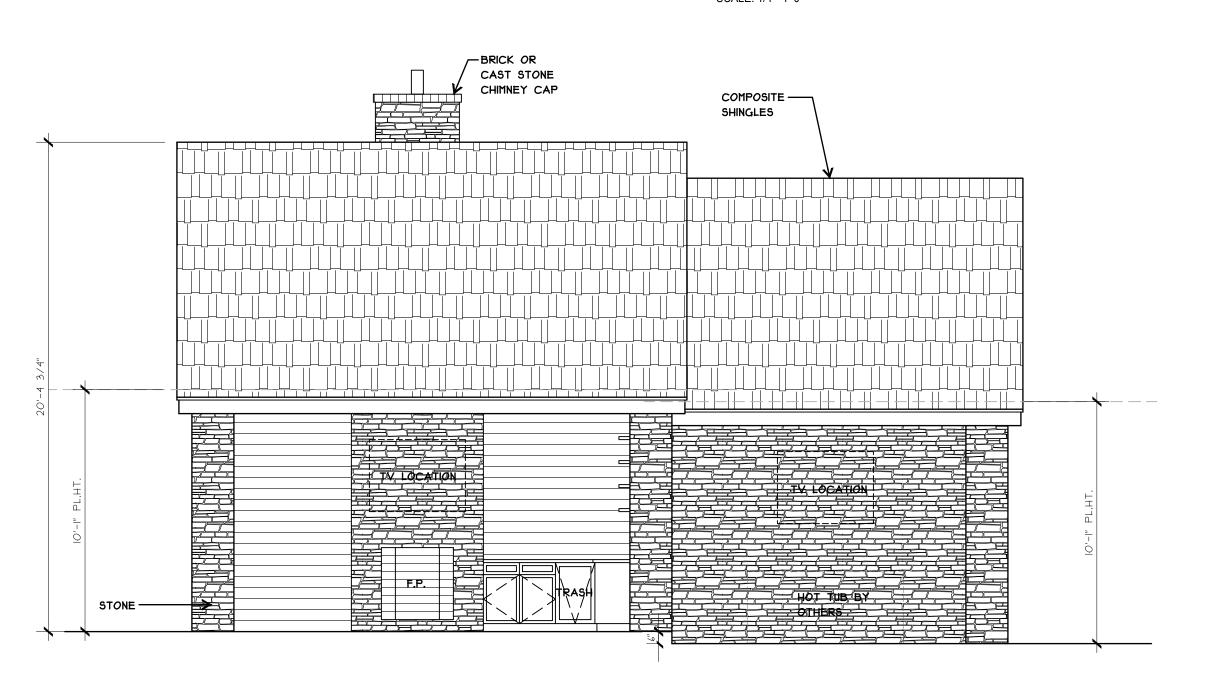
O5 TYP, SOFFIT DETAIL
SCALE: 1/4"=1'-0"

TYPICAL DETAILS



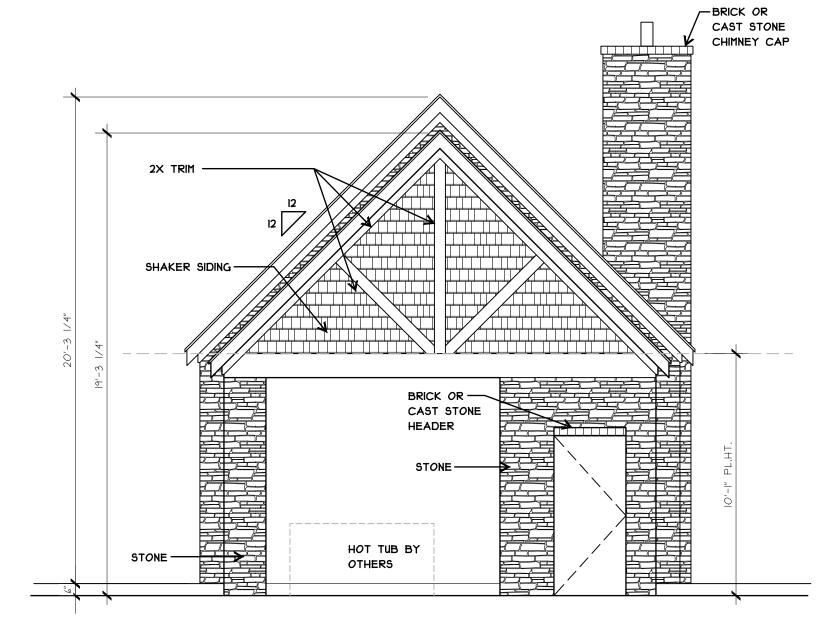


O2 EAST ELEVATION
SCALE: 1/4"=1'-0"



-BRICK OR CAST STONE -SHAKER SIDING OTHERS

O3 SOUTH ELEVATION
SCALE: 1/4"=1'-0"




NORTH ELEVATION
SCALE: 1/4"=1'-0"



A NEW PERGOLA

1214 E FORK ROAD ROCKWALL, TX

ı	ISSUE LOG						
	DATE ISSUE	DESCRIPTION					
ı	03/12/25	FOR PERMIT					
ı							
ı							
ı							
ı							
ı							
ı							
١							



ISSUED FOR: PRELIMINARY NOT FOR CONSTRUCTION BIDDING / PERMIT

REVISION / ADDENDUM FOR CONSTRUCTION



HIGHVIEW HOMES, LLC mattbenedetto@hotmail.com 214-454-8033

PATRA PHILIPS FANNINGPHILIPS DESIGN patra@fanningphilips.com 214-284-8734

ARCH. PROJ. #: SCALE: REF. DRAWING SHEET NO.

A2.0

DETAILS, ELEVATIONS

#### CITY OF ROCKWALL

#### ORDINANCE NO. 25-XX

#### SPECIFIC USE PERMIT NO. <u>S-3XX</u>

AN ORDINANCE OF THE CITY COUNCIL OF THE CITY OF ROCKWALL. TEXAS. **AMENDING** THE UNIFIED DEVELOPMENT CODE (UDC) [ORDINANCE NO. 20-02] OF THE CITY OF ROCKWALL, ROCKWALL COUNTY, TEXAS, AS PREVIOUSLY AMENDED, SO AS TO GRANT A SPECIFIC USE PERMIT (SUP) FOR AN ACCESSORY STRUCTURE ON A 1.06-ACRE PARCEL OF LAND IDENTIFIED AS LOT 2 OF THE BLASE ADDITION, CITY OF ROCKWALL, ROCKWALL COUNTY, TEXAS; AND MORE SPECIFICALLY DEPICTED AND DESCRIBED IN EXHIBIT 'A' OF THIS ORDINANCE; PROVIDING FOR SPECIAL CONDITIONS: PROVIDING FOR A PENALTY OF FINE NOT TO EXCEED THE SUM OF TWO THOUSAND DOLLARS (\$2,000.00) FOR EACH OFFENSE; PROVIDING FOR A SEVERABILITY CLAUSE; PROVIDING FOR A REPEALER CLAUSE; PROVIDING FOR AN EFFECTIVE DATE.

WHEREAS, the City has received a request from Justin Jeffus for the approval of a <u>Specific Use Permit (SUP)</u> for an Accessory Structure on a 1.06-acre parcel of land identified as Lot 2 of the Blase Addition, City of Rockwall, Rockwall County, Texas, zoned Single-Family 10 (SF-10) District, addressed as 1214 East Fork Lane, and being more specifically depicted and described in Exhibit 'A' of this ordinance, which herein after shall be referred to as the Subject Property and incorporated by reference herein; and

**WHEREAS**, the Planning and Zoning Commission of the City of Rockwall and the governing body of the City of Rockwall, in compliance with the laws of the State of Texas and the ordinances of the City of Rockwall, have given the requisite notices by publication and otherwise, and have held public hearings and afforded a full and fair hearing to all property owners generally, and to all persons interested in and situated in the affected area and in the vicinity thereof, the governing body in the exercise of its legislative discretion has concluded that the Unified Development Code (UDC) [Ordinance No. 20-02] of the City of Rockwall should be amended as follows:

NOW, THEREFORE, BE IT ORDAINED by the City Council of the City of Rockwall, Texas;

**SECTION 1.** That the Unified Development Code (UDC) [*Ordinance No. 20-02*] of the City of Rockwall, as heretofore amended, be and the same is hereby amended so as to grant a Specific Use Permit (SUP) for an *Accessory Structure* as stipulated by Subsection 01.02, *Land Use Schedule*, of Article 04, *Permissible Uses*, of the Unified Development Code (UDC) [*Ordinance No. 20-02*] on the *Subject Property*; and,

**SECTION 2.** That the Specific Use Permit (SUP) shall be subject to the requirements set forth in Subsection 03.01, *General Residential Standards*; Section 03.07, *Single-Family 10 (SF-10) District*, and Subsection 07.04, *Accessory Structure Development Standards*, of Article 05, *District Development Standards*, of the Unified Development Code (UDC) [*Ordinance No. 20-02*], and with the following conditions:

#### 2.1. OPERATIONAL CONDITIONS

The following conditions pertain to the construction of an *Accessory Structure* on the *Subject Property* and conformance to these conditions are required for continued operations:

- (1) The development of the *Accessory Structure* shall generally conform to the <u>Site Plan</u> as depicted in *Exhibit 'B'* of the Specific Use Permit (SUP) ordinance; and,
- (2) The Accessory Structure shall generally conform to the <u>Building Elevations</u> as depicted in Exhibit 'C' of the Specific Use Permit (SUP) ordinance; and,
- (3) The Accessory Structure shall not exceed a maximum height of 20-feet, 41/4-inches.
- (4) The Accessory Structure shall not exceed a maximum size of 655 SF; and,
- (5) The *Accessory Structure* shall not be sold or conveyed separately from the single-family home without meeting the requirements of the zoning district and subdivision ordinance.
- (6) No other Accessory Structures shall be permitted on the subject property.

#### 2.2. COMPLIANCE

Approval of this ordinance in accordance with Subsection 02.02, *Specific Use Permits (SUP)* of Article 11, *Development Applications and Review Procedures*, of the Unified Development Code (UDC) will require the *Subject Property* to comply with the following:

(1) Upon obtaining a *Building Permit*, should the contractor operating under the guidelines of this ordinance fail to meet the minimum operational requirements set forth herein and outlined in the Unified Development Code (UDC), the City may (*after proper notice*) initiate proceedings to revoke the Specific Use Permit (SUP) in accordance with Subsection 02.02(F), *Revocation*, of Article 11, *Development Applications and Revision Procedures*, of the Unified Development Code (UDC) [*Ordinance No. 20-02*].

**SECTION 3.** That the official zoning map of the City be corrected to reflect the changes in zoning described herein.

**SECTION 4.** That all ordinances of the City of Rockwall in conflict with the provisions of this ordinance be, and the same are hereby repealed to the extent of that conflict.

**SECTION 5.** Any person, firm, or corporation violating any of the provisions of this ordinance shall be deemed guilty of a misdemeanor and upon conviction shall be punished by a penalty of fine not to exceed the sum of *TWO THOUSAND DOLLARS* (\$2,000.00) for each offence and each and every day such offense shall continue shall be deemed to constitute a separate offense.

**SECTION 6.** If any section or provision of this ordinance or the application of that section or provision to any person, firm, corporation, situation or circumstance is for any reason judged invalid, the adjudication shall not affect any other section or provision of this ordinance or the application of any other section or provision to any other person, firm, corporation, situation or circumstance, and the City Council declares that it would have adopted the valid portions and applications of the ordinance without the invalid parts and to this end the provisions of this ordinance shall remain in full force and effect.

**SECTION 7.** That this ordinance shall take effect immediately from and after its passage.

# PASSED AND APPROVED BY THE CITY COUNCIL OF THE CITY OF ROCKWALL, TEXAS, THIS THE $2^{\rm ND}$ DAY OF JUNE, 2025.

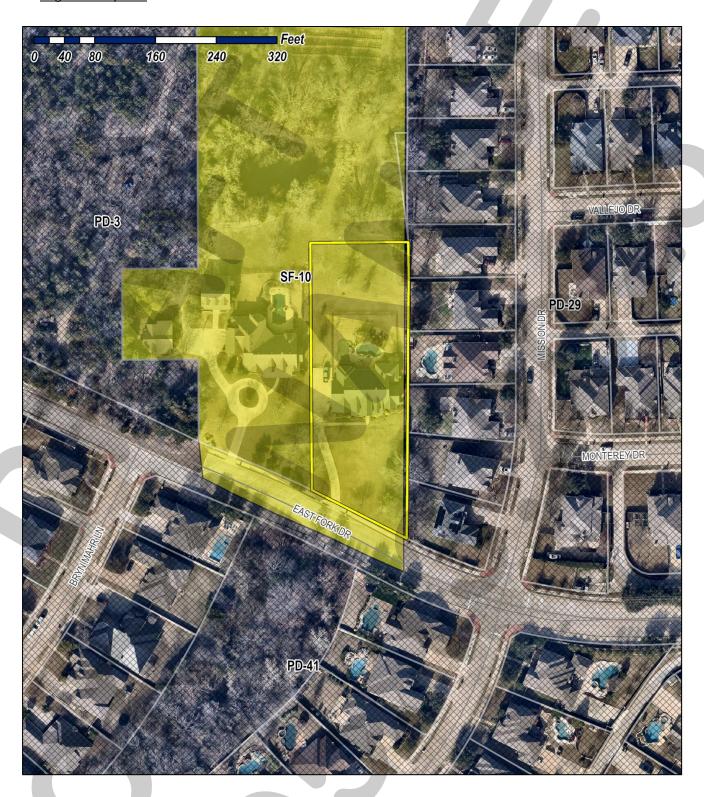
ATTEST:	Tim McCallum, Mayor
ATTEST:	
Kristy Teague, City Secretary	
APPROVED AS TO FORM:	
Frank J. Garza, City Attorney	
1 <sup>st</sup> Reading: <i>May 19, 2025</i>	

Z2025-020: SUP for 1214 East Fork Lane Ordinance No. 25-XX; SUP # S-3XX

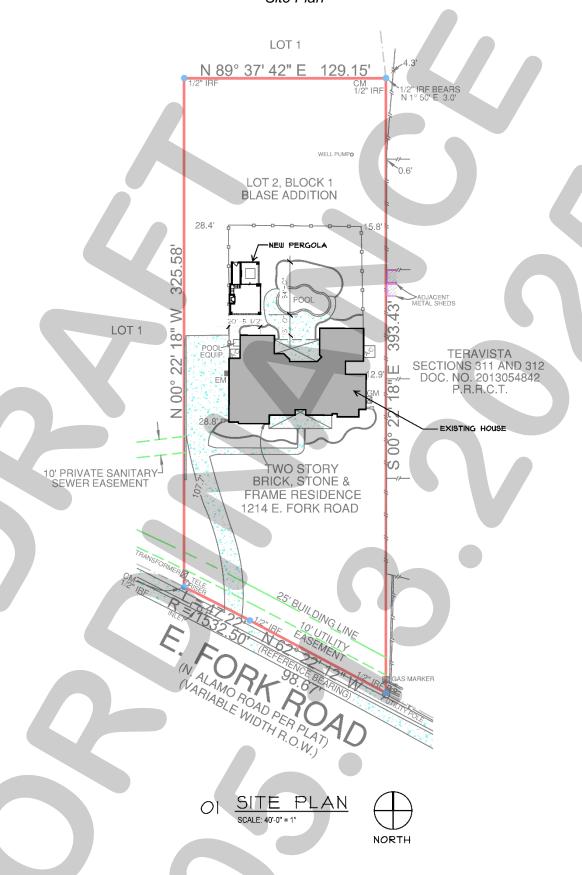
2<sup>nd</sup> Reading: *June* 2, 2025

#### Exhibit 'A' Legal Description

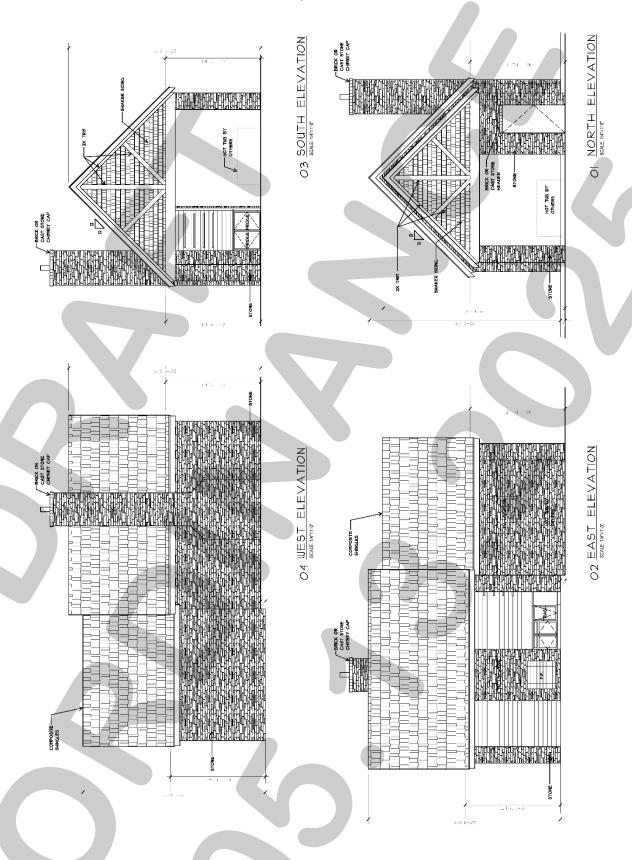
<u>Address:</u> 1214 East Fork Lane <u>Legal Description:</u> Lot 2 of the Blase Addition




#### Exhibit 'B' Site Plan



## **Exhibit 'C':**Building Elevations





**TO:** Planning and Zoning Commission

**DATE:** May 13, 2025

APPLICANT: Joseph Bickham; Trinity River Development, LLC

CASE NUMBER: Z2025-021; Zoning Change (AG to C)

#### **SUMMARY**

Hold a public hearing to discuss and consider a request by Joseph Bickham of the Trinity River Development, LLC on behalf of Aaron Albright of BYJ Holdings for the approval of a <u>Zoning Change</u> from an Agricultural (AG) District to a Commercial (C) District for a 1.650-acre portion of a larger 31.393-acre tract of land identified as Tract 3 of the N. Butler Survey, Abstract No. 20, City of Rockwall, Rockwall County, Texas, zoned Agricultural (AG) District, situated within the SH-205 By-Pass Overlay (SH-205 BY-OV) District, generally located north of the intersection of John King Boulevard and Airport Road, and take any action necessary.

#### **BACKGROUND**

The subject property was annexed by the City Council on September 7, 1971 by *Ordinance No. 71-09* [Case No. A1971-001]. At the time of annexation, the subject property was zoned Agricultural (AG) District. The subject property has remained vacant and zoned Agricultural (AG) District since annexation.

#### **PURPOSE**

On April 17, 2025, the applicant -- Joseph Bickman of the Trinity River Development, LLC -- submitted an application requesting to change the zoning of the subject property from an Agricultural (AG) District to a Commercial (C) District to facilitate the future construction of a Retail Store with Gasoline Sales.

#### ADJACENT LAND USES AND ACCESS

The subject property is generally located north of the intersection of Airport Road and John King Boulevard. The land uses adjacent to the subject property are as follows:

North:

Directly north of the subject property is the remainder of a vacant 31.393-acre tract of land (*i.e. Tract 3 of the N. Butler Survey, Abstract No. 20*) of which the subject property is currently a portion of. This property is zoned Agricultural (AG) District. Directly north of this tract of land are two (2) vacant tracts of land (*i.e. a 7.133-acre tract of land identified as Tract 1-01 and a 1.607-acre tract of land identified as Tract 1-4 of the N. Butler Survey, Abstract No. 20*) that are zoned Agricultural (AG) District.

South:

Directly south of the subject property is a vacant 1.803-acre tract of land (*i.e. Tract 4-06 of the N. Butler Survey, Abstract No. 20*) that is zoned Commercial (C) District. This is the tract of land that the applicant is proposing to combine with the subject property for the future construction of a *Retail Store with Gasoline Sales*. South of this tract of land is Airport Road, which is identified as a M4U (*i.e. major collector, four [4] lane, undivided roadway*) on the City's Master Thoroughfare Plan contained in the OURHometown Vision 2040 Comprehensive Plan. Beyond this thoroughfare is the City's Service Center, which is situated on a ten (10) acre parcel of land (*i.e. Lot 1 of the Rockwall Service Center Addition*) that is zoned Light Industrial (LI) District.

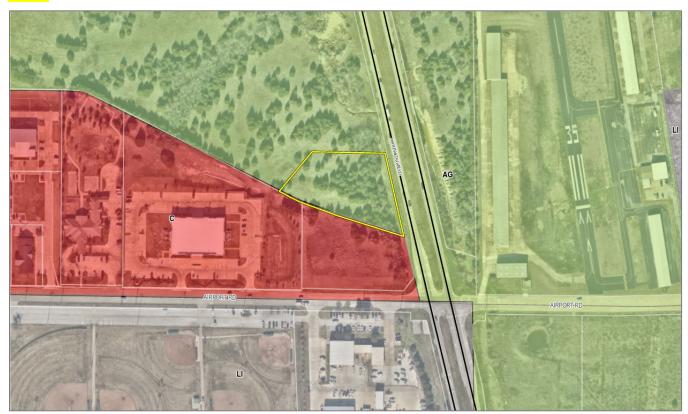
<u>East</u>: Directly east of the subject property is John King Boulevard, which is identified as a P6D (*i.e. principal arterial, six* [6] lane, divided roadway) on the City's Master Thoroughfare Plan contained in the OURHometown Vision 2040

Comprehensive Plan. Beyond this is the remainder of a vacant 31.393-acre tract of land (*i.e. Tract 3 of the N. Butler Survey, Abstract No. 20*) of which the subject property is currently a portion of. This property is zoned Agricultural (AG) District.

West:

Directly west of the subject property is the remainder of a vacant 31.393-acre tract of land (*i.e. Tract 3 of the N. Butler Survey, Abstract No. 20*) of which the subject property is currently a portion of. Beyond this is a six (6) acre parcel of land (*i.e. Lot 1, Block A, Cornerstone Community Church Addition*) that is zoned Commercial (C) District. Currently situated on this parcel of land (*i.e. Lot 4, Block A, Columbia Park Addition*) that is zoned Commercial (C) District. Currently situated on this property is the Lakes Regional MHMR Center.

MAP 1: LOCATION MAP
YELLOW: SUBJECT PROPERTY



#### **CONFORMANCE TO THE CITY'S CODES**

According to Subsection 04.05, Commercial (C) District, of Article 05, District Development Standards, of the Unified Development Code (UDC), "(t)he Commercial (C) District is the proper zoning classification for most types of commercial development (e.g. larger shopping centers at major intersections, commercial strips along arterial roadways, etc.). The land uses specified for the Commercial (C) District include most types of office and retail activity with some special provisions for wholesale land uses." In addition, the Commercial (C) District is a general business zone, and is intended to service most commercial land uses with the exception of land uses that include outside storage. In this case, the applicant has stated that the subject property is being rezoned to facilitate the future construction of a Retail Store with Gasoline Sales, and is intended to be combined with the property directly south of the subject property and which is currently zoned Commercial (C) District. According to Article 05, District Development Standards, of the Unified Development Code (UDC), the following is a summary of the density and dimensional requirements of the Commercial (C) District:

TABLE 1: COMMERCIAL (C) DISTRICT STANDARDS

MINIMUM LOT AREA	10,000 SF
MINIMUM LOT WIDTH	60'
MINIMUM LOT DEPTH	100'

MINIMUM FRONT YARD SETBACK (1) & (2)	15'
MINIMUM SIDE YARD SETBACK (3)	10'
MINIMUM REAR YARD SETBACK (3)	10'
MINIMUM BETWEEN BUILDINGS (3)	20'
MAXIMUM BUILDING HEIGHT (4)	60'
MAXIMUM LOT COVERAGE	60.00%
MINIMUM LANDSCAPING	20.00%

#### **GENERAL NOTES:**

- 1: FROM FUTURE RIGHT-OF-WAY AS SHOWN ON THE ADOPTED MASTER THOROUGHFARE PLAN OR AS ACTUALLY EXISTS, WHICHEVER IS GREATER.
- 2: PARKING SHOULD NOT BE LOCATED BETWEEN THE FRONT FACADE AND THE PROPERTY LINE.
- 3: THE SETBACK CAN BE REDUCED TO ZERO (0) FEET WITH A FIRE RATED WALL.
- 4: BUILDING HEIGHT MAY BE INCREASED UP TO 240-FEET IF APPROVED THROUGH A SPECIFIC USE PERMIT (SUP) BY THE PLANNING AND ZONING COMMISSION AND CITY COUNCIL.

If this zoning change is approved and when the subject property is developed, the development will be required to conform to all the requirements of the Unified Development Code (UDC), the International Building Code (IBC), the Rockwall Municipal Code of Ordinances, and any other applicable local, state or federal requirements.

#### CONFORMANCE WITH OURHOMETOWN VISION 2040 COMPREHENSIVE PLAN

According to the Future Land Use Plan contained in the OURHometown Vision 2040 Comprehensive Plan, the subject property is located within the <u>Central District</u> and is designated for <u>Medium Density Residential</u> land uses. This plan goes on to state that "(t)he <u>Medium Density Residential</u> land use category consists of residential subdivisions that are greater than two and one-half (2½) units per gross acre, but not higher than three (3) units per gross acre ..." In this case, the proposed zoning change would require that the City Council change this land use category to the <u>Commercial/Retail</u> designation, which is defined as a "...land use category [that] is characterized by single to multi-tenant commercial retail centers along major arterials at key intersections. These areas are typically considered to be convenience shopping centers and service adjacent residential subdivisions." The <u>District Strategies</u> for the <u>Central District</u> go on to define <u>Commercial/Retail Centers</u> as "(t)he commercial/retail centers in this district are intended to support existing and proposed residential developments, and should be compatible in scale with adjacent residential structures (i.e. more characteristic of neighborhood/convenience centers); however, areas adjacent to John King Boulevard should be capable of accommodating mid to large-scale commercial users." Since this request is for a zoning change that is not consistent with the Future Land Use Plan contained in the OURHometown Vision 2040 Comprehensive Plan, it is a discretionary decision for the City Council pending a recommendation from the Planning and Zoning Commission.

#### **INFRASTRUCTURE**

Based on the proposed request, the Engineering Department will provide additional comments at the time of site plan if the zoning change is approved; however, a *Flood Study* and/or *Letter of Map Revision (LOMR)* may be required if the development impacts the floodplain area.

#### **STAFF ANALYSIS**

A Retail Store with Gasoline Sales is a permitted by-right land use in the Commercial (C) District, and the applicant has stated that this will be the intended land use for the 1.803-acre tract of land south of the subject property. This property is already zoned Commercial (C) District (see Map 1). The applicant has also stated that if the zoning change is approved, the additional land will be combined with this tract and used to better situate the land use on the subject property. In addition, the larger tract of land will allow the proposed land use additional access along John King Boulevard. Staff should note that regardless of approval, the applicant will be required to establish a residential adjacency buffer with either a masonry wall and canopy trees on 20-foot centers or a 20-foot landscape buffer with three (3) tiered screening and a berm adjacent to the vacant tract of land currently zoned Agricultural (AG) District and which is designated for Medium Density Residential land uses on the Future Land Use Plan contained in the OURHometown Vision 2040 Comprehensive Plan (i.e. the 31.393-acre tract of land north and west of the subject property and of which the subject property is currently a part of). The additional land area should help the Retail Store with Gasoline Sales provide a better transition to any future development of the adjacent tract of land, which will most

likely be for residential land uses in the future; however, since this zoning change will require the City Council to amend the Future Land Use Plan from <u>Medium Density Residential</u> land uses to <u>Commercial/Retail</u> land uses, it does remain a discretionary decision for the City Council pending a recommendation from the Planning and Zoning Commission.

#### **NOTIFICATIONS**

On April 22, 2025, staff mailed eight (8) notices to property owners and occupants within 500-feet of the subject property. There are no Homeowner's Associations (HOAs) or Neighborhood Organizations within 1,500-feet of the subject property participating in the Neighborhood Notification Program. Additionally, staff posted a sign on the subject property, and advertised the public hearings in the Rockwall Herald Banner as required by the Unified Development Code (UDC). At the time this report was drafted, staff had received one (1) notice from one (1) property owner inside the 500-foot notification area in favor of the applicant's request.

#### **CONDITIONS OF APPROVAL**

If the Planning and Zoning Commission chooses to recommend approval of the applicant's request to rezone the subject property from an Agricultural (AG) District to a Commercial (C) District, then staff would propose the following conditions of approval:

- (1) By approving this zoning change, the City Council will effectively be approving changes to the Comprehensive Plan and Future Land Use Map. Specifically, this will change the designation of the subject property from a <u>Medium Density</u> Residential designation to a Commercial/Retail designation; and,
- (2) Any construction resulting from the approval of this <u>Zoning Change</u> shall conform to the requirements set forth by the Unified Development Code (UDC), the International Building Code (IBC), the Rockwall Municipal Code of Ordinances, city adopted engineering and fire codes and with all other applicable regulatory requirements administered and/or enforced by the state and federal government.



### **DEVELOPMENT APPLICATION**

City of Rockwall Planning and Zoning Department 385 S. Goliad Street Rockwall, Texas 75087

STAFF	USE	ONLY	
-------	-----	------	--

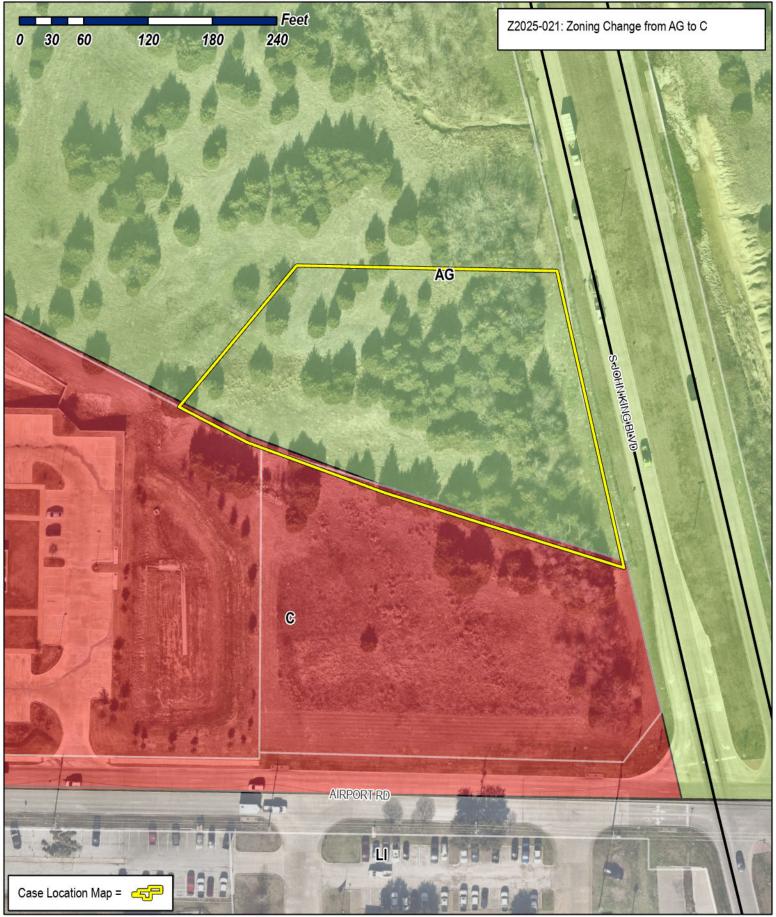
PLANNING & ZONING CASE NO.

<u>NOTE:</u> THE APPLICATION IS NOT CONSIDERED ACCEPTED BY THE CITY UNTIL THE PLANNING DIRECTOR AND CITY ENGINEER HAVE SIGNED BELOW.

DIRECTOR OF PLANNING:

CITY ENGINEER:

PLEASE CHECK THE APPROPRIATE BOX BELOW TO INDICATE THE TYPE O	F DEVELOPMENT REQUEST [SELECT ONLY ONE BOX]:
PLATTING APPLICATION FEES:  ☐ MASTER PLAT (\$100.00 + \$15.00 ACRE) ¹ ☐ PRELIMINARY PLAT (\$200.00 + \$15.00 ACRE) ¹ ☐ FINAL PLAT (\$300.00 + \$20.00 ACRE) ¹ ☐ REPLAT (\$300.00 + \$20.00 ACRE) ¹ ☐ AMENDING OR MINOR PLAT (\$150.00) ☐ PLAT REINSTATEMENT REQUEST (\$100.00)  SITE PLAN APPLICATION FEES: ☐ SITE PLAN (\$250.00 + \$20.00 ACRE) ¹ ☐ AMENDED SITE PLAN/ELEVATIONS/LANDSCAPING PLAN (\$100.00)	ZONING APPLICATION FEES:  ZONING CHANGE (\$200.00 + \$15.00 ACRE) 1 \$ 230 \$ \$ \$ \$ \$ \$ \$ \$ \$ \$ \$ \$ \$ \$ \$ \$ \$ \$ \$
PROPERTY INFORMATION [PLEASE PRINT]	
ADDRESS	
SUBDIVISION	LOT BLOCK
GENERAL LOCATION NORTH-WEST COLNER OF JOHN KI,	
CURRENT ZONING AGRICULTURAL	
7,4,500.7 1570	CURRENT USE RAW LAND
PROPOSED ZONING COMMERCIAL	PROPOSED USE ("ONVEMENCE STORE, RESTAURANT CARWASH
ACREAGE 1.650 LOTS [CURRENT]	LOTS [PROPOSED]
SITE PLANS AND PLATS: BY CHECKING THIS BOX YOU ACKNOWLEDGE THE REGARD TO ITS APPROVAL PROCESS, AND FAILURE TO ADDRESS ANY OF SESULT IN THE DENIAL OF YOUR CASE.	HAT DUE TO THE PASSAGE OF <u>HB3167</u> THE CITY NO LONGER HAS FLEXIBILITY WITH STAFF'S COMMENTS BY THE DATE PROVIDED ON THE DEVELOPMENT CALENDAR WILL
OWNER/APPLICANT/AGENT INFORMATION [PLEASE PRINT/CHI	ECK THE PRIMARY CONTACT/ORIGINAL SIGNATURES ARE REQUIRED]
DOWNER BTJ Holdings	MAPPLICANT TRINITY RIVER DEVELOPMENT LC
CONTACT PERSON AMON AK-ight	CONTACT PERSON TOSEPH BICKHAM
ADDRESS 100 N Central Expusy	ADDRESS 801 S. RIVERFIGAT BLUD
suite 400	
CITY, STATE & ZIP RICHARDSON TX 75050	CITY, STATE & ZIP DALLAS, TX 75207
PHONE 219 444 4632 E-MAIL acron @ alanig (+ 1410.com	PHONE 469-203-0159
E-MAIL auron @ alanig (+ 1 and.com	E-MAIL JBICKHAMEFVELCITY. COM
NOTARY VERIFICATION [REQUIRED]  EFORE ME, THE UNDERSIGNED AUTHORITY, ON THIS DAY PERSONALLY APPEARED  TATED THE INFORMATION ON THIS APPLICATION TO BE TRUE AND CERTIFIED THE	
TO COVER THE COST OF THIS APPLICATION, HAS	L INFORMATION SUBMITTED HEREIN IS TRUE AND CORRECT; AND THE APPLICATION FEE OF SEEN PAID TO THE CITY OF ROCKWALL ON THIS THE DAY OF SEE THAT THE CITY OF ROCKWALL (I.E. "CITY") IS AUXIONIZED AND PERMITTED TO PROVIDE ALSO AUTHORIZED AND PERMITTED TO REPRODUCE ANY COPPRIGHTED INFORMATION CIATED OR IN RESPONSE TO A REQUEST FOR ROBLES INFORMATION.
IVEN UNDER MY HAND AND SEAL OF OFFICE ON THIS THE 17 DAY OF APO	PIL , 2025
OWNER'S SIGNATURE A	
IOTARY PUBLIC IN AND FOR THE STATE OF TEXAS	MY COMMISSIONS YPRESS 20 03-16-20 03-16-20 03-16-20 03-16-20 03-16-20 03-16-20 03-16-20 03-16-20 03-16-20 03-16-20 03-16-20 03-16-20 03-16-20 03-16-20 03-16-20 03-16-20 03-16-20 03-16-20 03-16-20 03-16-20 03-16-20 03-16-20 03-16-20 03-16-20 03-16-20 03-16-20 03-16-20 03-16-20 03-16-20 03-16-20 03-16-20 03-16-20 03-16-20 03-16-20 03-16-20 03-16-20 03-16-20 03-16-20 03-16-20 03-16-20 03-16-20 03-16-20 03-16-20 03-16-20 03-16-20 03-16-20 03-16-20 03-16-20 03-16-20 03-16-20 03-16-20 03-16-20 03-16-20 03-16-20 03-16-20 03-16-20 03-16-20 03-16-20 03-16-20 03-16-20 03-16-20 03-16-20 03-16-20 03-16-20 03-16-20 03-16-20 03-16-20 03-16-20 03-16-20 03-16-20 03-16-20 03-16-20 03-16-20 03-16-20 03-16-20 03-16-20 03-16-20 03-16-20 03-16-20 03-16-20 03-16-20 03-16-20 03-16-20 03-16-20 03-16-20 03-16-20 03-16-20 03-16-20 03-16-20 03-16-20 03-16-20 03-16-20 03-16-20 03-16-20 03-16-20 03-16-20 03-16-20 03-16-20 03-16-20 03-16-20 03-16-20 03-16-20 03-16-20 03-16-20 03-16-20 03-16-20 03-16-20 03-16-20 03-16-20 03-16-20 03-16-20 03-16-20 03-16-20 03-16-20 03-16-20 03-16-20 03-16-20 03-16-20 03-16-20 03-16-20 03-16-20 03-16-20 03-16-20 03-16-20 03-16-20 03-16-20 03-16-20 03-16-20 03-16-20 03-16-20 03-16-20 03-16-20 03-16-20 03-16-20 03-16-20 03-16-20 03-16-20 03-16-20 03-16-20 03-16-20 03-16-20 03-16-20 03-16-20 03-16-20 03-16-20 03-16-20 03-16-20 03-16-20 03-16-20 03-16-20 03-16-20 03-16-20 03-16-20 03-16-20 03-16-20 03-16-20 03-16-20 03-16-20 03-16-20 03-16-20 03-16-20 03-16-20 03-16-20 03-16-20 03-16-20 03-16-20 03-16-20 03-16-20 03-16-20 03-16-20 03-16-20 03-16-20 03-16-20 03-16-20 03-16-20 03-16-20 03-16-20 03-16-20 03-16-20 03-16-20 03-16-20 03-16-20 03-16-20 03-16-20 03-16-20 03-16-20 03-16-20 03-16-20 03-16-20 03-16-20 03-16-20 03-16-20 03-16-20 03-16-20 03-16-20 03-16-20 03-16-20 03-16-20 03-16-20 03-16-20 03-16-20 03-16-20 03-16-20 03-16-20 03-16-20 03-16-20 03-16-20 03-16-20 03-16-20 03-16-20 03-16-20 03-16-20 03-16-20 03-16-20 03-16-20 03-16-20 03-16-20 03-16-20 03-16-20 03-16-20 03-16-20 03-16-20 03-16-20 03-16-20 03-16
DEVELOPMENT APPLICATION . CITY OF ROCKWALL 385	1 - RUCKWALL TX 75087 . [P] (972) 771 7/494141 1972 771-772





# City of Rockwall Planning & Zoning Department 385 S. Goliad Street Rockwall, Texas 75087

(P): (972) 771-7745 (W): www.rockwall.com

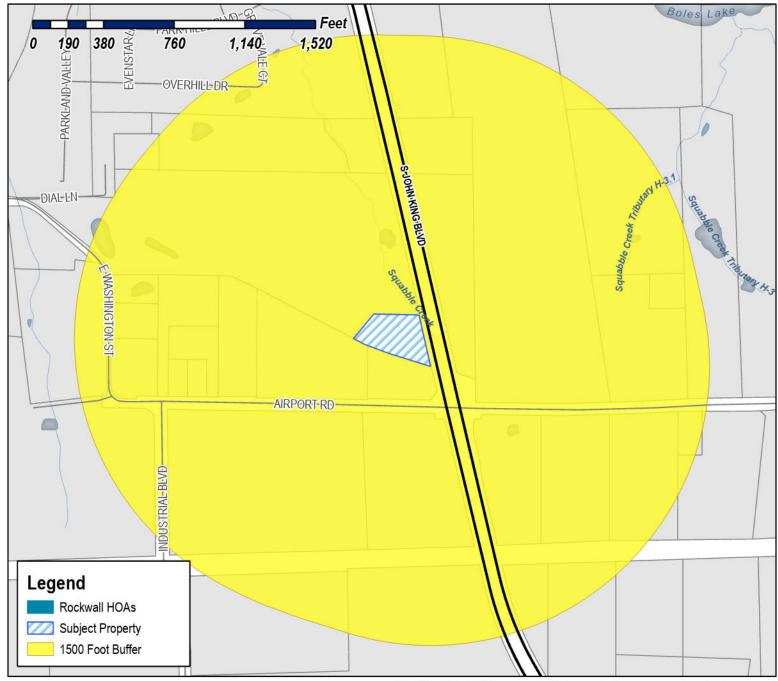
The City of Rockwall GIS maps are continually under development and therefore subject to change without notice. While we endeavor to provide timely and accurate information, we make no guarantees. The City of Rockwall makes no warranty, express or implied, including warranties of merchantability and fitness for a particular purpose. Use of the information is the sole responsibility of the user.





The City of Rockwall GIS maps are continually under development and therefore subject to change without notice. While we endeavor to provide timely and accurate information, we make no guarantees. The City of Rockwall makes no warranty, express or implied, including warranties of merchantability and fitness for a particular purpose. Use of the information is the sole responsibility of the user.





Case Number: Z2025-021

Case Name: Zoning Change from Agricultural

(AG) District to Commercial (C)

District

Case Type: Zoning

**Zoning:** Agricultural (AG) District


Case Address: NW Corner of John King and Airport

Road

Date Saved: 4/21/2025

For Questions on this Case Call (972) 771-7745





The City of Rockwall GIS maps are continually under development and therefore subject to change without notice. While we endeavor to provide timely and accurate information, we make no guarantees. The City of Rockwall makes no warranty, express or implied, including warranties of merchantability and fitness for a particular purpose. Use of the information is the sole responsibility of the user.





Case Number: Z2025-021

Case Name: Zoning Change from Agricultural

(AG) District to Commercial (C)

District

Case Type: Zoning

**Zoning:** Agricultural (AG) District

Case Address: NW Corner of John King and Airport

Road

Date Saved: 4/22/2025

For Questions on this Case Call: (972) 771-7745



BYJ HOLDINGS, LLC 100 N Central Expy Ste 400 Richardson, TX 75080 SARO PARTNERS LLC 1450 T L TOWNSEND ROCKWALL, TX 75032 CORNERSTONE COMMUNITY CHURCH OF ROCKWALL 1565 AIRPORT RD ROCKWALL, TX 75087

CITY OF ROCKWALL 1600 AIRPORT RD ROCKWALL, TX 75087 CITY OF ROCKWALL 1600 AIRPORT RD ROCKWALL, TX 75087 CITY OF ROCKWALL 1701 AIRPORT RD ROCKWALL, TX 75087

ROCKWALL PROPERTY CORPORATION
ATTN BILL BRICKER
2235 RIDGE RD STE 201
ROCKWALL, TX 75087

CORNERSTONE COMMUNITY CHURCH OF ROCKWALL PO BOX 2290 ROCKWALL, TX 75087 Property Owner and/or Resident of the City of Rockwall:

You are hereby notified that the City of Rockwall Planning and Zoning Commission and City Council will consider the following application:

#### Z2025-021: Zoning Change from Agricultural (AG) District to Commercial (C) District

Hold a public hearing to discuss and consider a request by Joseph Bickham of the Trinity River Development, LLC on behalf of Aaron Albright of BYJ Holdings for the approval of a *Zoning Change* from an Agricultural (AG) District to a Commercial (C) District for a 1.650-acre portion of a larger 31.393-acre tract of land identified as Tract 3 of the N. Butler Survey, Abstract No. 20, City of Rockwall, Rockwall County, Texas, zoned Agricultural (AG) District, situated within the SH-205 By-Pass Overlay (SH-205 BY-OV) District, generally located north of the intersection of John King Boulevard and Airport Road, and take any action necessary.

For the purpose of considering the effects of such a request, the Planning and Zoning Commission will hold a public hearing on <u>Tuesday, May 13, 2025 at 6:00 PM</u>, and the City Council will hold a public hearing on <u>Monday, May 19, 2025 2025 at 6:00 PM</u>. These hearings will be held in the City Council Chambers at City Hall, 385 S. Goliad Street.

As an interested property owner, you are invited to attend these meetings. If you prefer to express your thoughts in writing please return the form to:

#### **Henry Lee**

Rockwall Planning and Zoning Dept. 385 S. Goliad Street Rockwall, TX 75087

You may also email your comments to the Planning Department at planning@rockwall.com. If you choose to email the Planning Department please include your name and address for identification purposes.

Your comments must be received by Monday, May 19, 2025 at 4:00 PM to ensure they are included in the information provided to the City Council.

Sincerely,

Ryan Miller, AICP

Director of Planning & Zoning

USE THIS QR CODE TO GO DIRECTLY TO THE WEBSITE



 $\underline{\textit{MORE INFORMATION ON THIS CASE CAN BE FOUND AT}}: https://sites.google.com/site/rockwallplanning/development/development-cases$ 

Case No. Z2025-021: Zoning Change from Agricultural (AG) District to Commercial (C) District

Tex. Loc. Gov. Code, Sec. 211.006 (d) If a proposed change to a regulation or boundary is protested in accordance with this subsection, the proposed change must receive, in order to take effect, the affirmative vote of at least three-fourths of all members of the governing body. The protest must be written and signed by the owners of at least 20 percent of either: (1) the area of the lots or land covered by the proposed change; or (2) the area of the lots or land immediately adjoining the area covered by the proposed change and extending 200 feet from that area.

PLEASE SEE LOCATION MAP OF SUBJECT PROPERTY ON THE BACK OF THIS NOTICE

Property Owner and/or Resident of the City of Rockwall:

You are hereby notified that the City of Rockwall Planning and Zoning Commission and City Council will consider the following application:

Z2025-021: Zoning Change from Agricultural (AG) District to Commercial (C) District

Hold a public hearing to discuss and consider a request by Joseph Bickham of the Trinity River Development, LLC on behalf of Aaron Albright of BYJ Holdings for the approval of a Zoning Change from an Agricultural (AG) District to a Commercial (C) District for a 1.650-acre portion of a larger 31.393-acre tract of land identified as Tract 3 of the N. Butler Survey, Abstract No. 20, City of Rockwall, Rockwall County, Texas, zoned Agricultural (AG) District, situated within the SH-205 By-Pass Overlay (SH-205 BY-OV) District, generally located north of the intersection of John King Boulevard and Airport Road, and take any action necessary.

For the purpose of considering the effects of such a request, the Planning and Zoning Commission will hold a public hearing on <u>Tuesday, May 13, 2025 at 6:00 PM</u>, and the City Council will hold a public hearing on <u>Monday, May 19, 2025 2025 at 6:00 PM</u>. These hearings will be held in the City Council Chambers at City Hall, 385 S. Goliad Street.

As an interested property owner, you are invited to attend these meetings. If you prefer to express your thoughts in writing please return the form to:

Henry Lee

Rockwall Planning and Zoning Dept. 385 S. Goliad Street Rockwall, TX 75087

You may also email your comments to the Planning Department at planning@rockwall.com. If you choose to email the Planning Department please include your name and address for identification purposes.

Your comments must be received by Monday, May 19, 2025 at 4:00 PM to ensure they are included in the information provided to the City Council.

Sincerely,

Ryan Miller, AICP Director of Planning & Zoning USE THIS QR CODE TO GO DIRECTLY TO THE WEBSITE



MORE INFORMATION ON THIS CASE CAN BE FOUND AT: https://sites.google.com/site/rockwallplanning/development/development-cases

- PLEASE RETURN THE BELOW FORM - - - - - -

Case No. Z2025-021: Zoning Change from Agricultural (AG) District to Commercial (C) District

Please place a check mark on the appropriate line below:

am in favor of the request for the reasons listed below.

☐ I am opposed to the request for the reasons listed below.

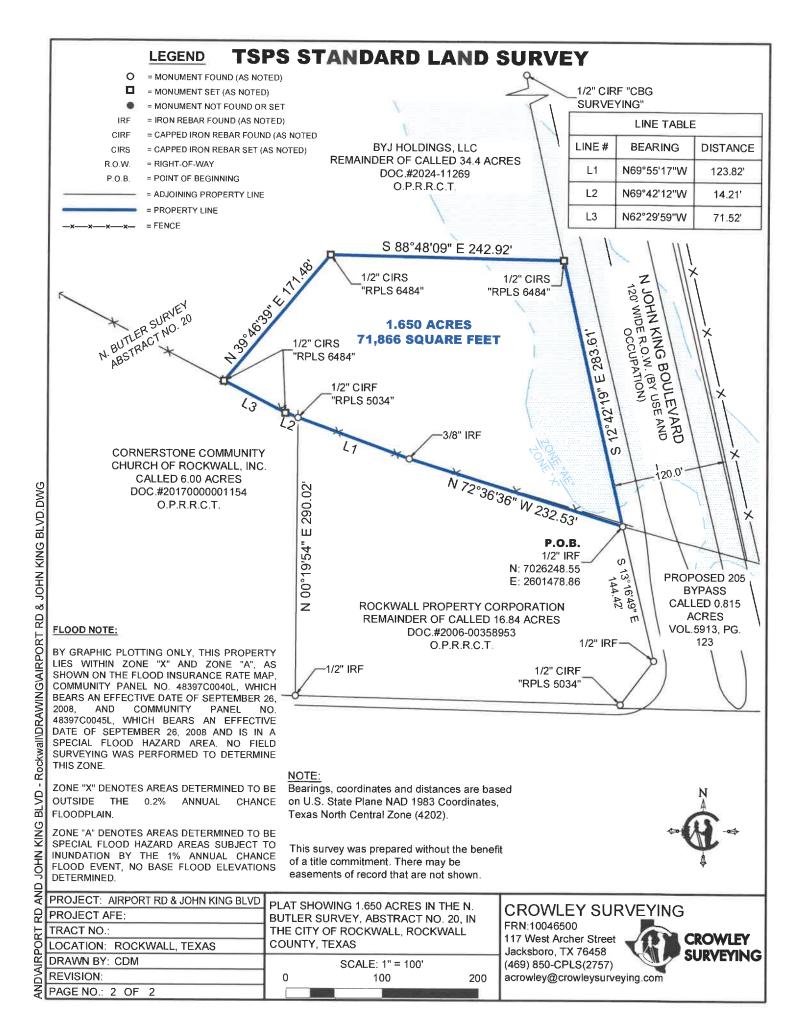
This will allow better access to the corner commercial site and should improve traffic flow with a thru rather than to the intersection Then into the site. All of the west side of Jk should have 250 ft depth commercial, or thereabouts.

Name: CW Bricker billecolventures.com

Address: 2235 Ridge Rd, Rockwall, TX 75087

Tex. Loc. Gov. Code, Sec. 211.006 (d) If a proposed change to a regulation or boundary is protested in accordance with this subsection, the proposed change must receive, in order to take effect, the affirmative vote of at least three-fourths of all members of the governing body. The protest must be written and signed by the owners of at least 20 percent of either: (1) the area of the lots or land covered by the proposed change; or (2) the area of the lots or land immediately adjoining the area covered by the proposed change and extending 200 feet from that area.

PLEASE SEE LOCATION MAP OF SUBJECT PROPERTY ON THE BACK OF THIS NOTICE



#### TSPS STANDARD LAND SURVEY

#### **LEGAL DESCRIPTION OF 1.650 ACRES**

All that certain 1.650 acre tract of land being situated in the N. Butler Survey, Abstract Number 20, in the City of Rockwall, Rockwall County, Texas, and being part of a called 34.4 acre tract of land described in a deed to BYJ Holdings, LLC, recorded in Document Number 2024-11269 of the Official Public Records of said county, and said 1.650 acres being more particularly described by metes and bounds as follows:

**BEGINNING** at a 1/2 inch iron rebar found in the occupied west right-of-way of N John King Boulevard, a 120-foot-wide public right-of-way (by use and occupation), said point being the northwest corner of a called 0.815 acre tract of land described in "Exhibit A" as "Proposed 205 ByPass", recorded in Volume 5913, Page 123 of the Deed Records of said county, and being in the north line of a called 16.84 acre tract of land described in a deed to Rockwall Property Corporation, recorded in Document Number 2006-00358953 of said Official Public Records;

THENCE North 72°36'36" West, with the dividing line of said 34.4 acre tract and said 16.84 acre tract, a distance of 232.53 feet to a 3/8 inch iron rebar found:

**THENCE** North 69°55'17" West, continuing with said dividing line, a distance of 123.82 feet to a 1/2 inch iron rebar with cap stamped "RPLS 5034" found for the northeast corner of a called 6.00 acre tract of land described in a deed to Cornerstone Community Church of Rockwall, Inc., recorded in Document Number 20170000001154 of said Official Public Records;

THENCE North 69°42'12" West, with the dividing line of said 34.4 acre tract and said 6.00 acre tract, a distance of 14.21 feet to a 1/2 inch iron rebar with cap stamped "RPLS 6484" set;

THENCE North 62°29'59" West, continuing with said dividing line, a distance of 71.52 feet to a 1/2 inch iron rebar with cap stamped "RPLS 6484" set:

THENCE North 39°46'39" East, departing said dividing line, a distance of 171.48 feet to a 1/2 inch iron rebar with cap stamped "RPLS 6484" set;

THENCE South 88°48'09" East, a distance of 242.92 feet to a 1/2 inch iron rebar with cap stamped "RPLS 6484" set in the occupied west right-of-way line of said N John King Boulevard;

THENCE South 12°42'19" East, with said west right-of-way line, a distance of 283.61 feet to the **POINT OF BEGINNING**, containing 1.650 acres or 71,866 square feet, more or less.

### STATE OF TEXAS COUNTY OF ROCKWALL

I hereby certify that this survey substantially compiles with the current Texas Society of Professional Surveyors Manual of Practice Requirements for a Category 1A, Condition 3, TSPS Standard Land Survey and was conducted on the ground on March 19, 2025 and is true and correct to the best of my knowledge.

Original signed and stamped in green ink.



PRELIMINARY:
THIS DOCUMENT SHALL NOT BE
RECORDED FOR ANY PURPOSE
AND SHALL NOT BE USED OR
VIEWED OR RELIED UPON AS A
FINAL SURVEY DOCUMENT.

ANTHONY RAY CROWLEY R.P.L.S. NO. 6484 DATE

PROJECT: AIRPORT RD & JOHN KING BLVD
PROJECT AFE:
TRACT NO.:
LOCATION: ROCKWALL, TEXAS
DRAWN BY: CDM
REVISION:

PAGE NO.: 1 OF 2

DESCRIPTION OF 1.650 ACRES IN THE N. BUTLER SURVEY, ABSTRACT NO. 20, IN THE CITY OF ROCKWALL, ROCKWALL COUNTY, TEXAS

**CROWLEY SURVEYING** 

FRN:10046500 117 West Archer Street Jacksboro, TX 76458 (469) 850-CPLS(2757) acrowley@crowleysurveying.com CROWLEY SURVEYING

# Land Use NOT Permitted P Land Use Permitted By-Right P Land Use Permitted with Conditions S Land Use Permitted Specific Use Permit (SUP) X Land Use Prohibited by Overlay District A Land Use Permitted as an Accessory Use

LAND USE SCHEDULE	LAND USE DEFINITION REFERENCE [Reference Article 13, Definitions]	CONDITIONAL USE REFERENCE Reference [Article 04, Permissible Uses]	COMMERCIAL (C) DISTRICT
AGRICULTURAL AND ANIMAL RELATED LAND USES	2.02(A)	2.03(A)	
Agricultural Uses on Unplatted Land	<u>(1)</u>		Р
Animal Boarding/Kennel without Outside Pens	<u>(2)</u>	<u>(2)</u>	Р
Animal Clinic for Small Animals without Outdoor Pens	<u>(3)</u>	<u>(3)</u>	Р
Animal Hospital or Clinic	<u>(4)</u>		S
Community Garden	<u>(11)</u>	<u>(7)</u>	S
Urban Farm	<u>(12)</u>	<u>(8)</u>	S
RESIDENTIAL AND LODGING LAND USES	2.02(B)	2.03(B)	
Caretakers Quarters/Domestic or Security Unit	<u>(3)</u>		Р
Convent, Monastery, or Temple	<u>(4)</u>		Р
Commercial Parking Garage	<u>(6)</u>		А
Limited-Service Hotel	<u>(10)</u>		S
Full-Service Hotel	<u>(11)</u>	<u>(8)</u>	S
Residence Hotel	<u>(12)</u>		S
Motel	(13)		S
Private Sports Court with Standalone or Dedicated Lighting	(22)	<u>(18)</u>	Р
INSTITUTIONAL AND COMMUNITY SERVICE LAND USES	2.02(C)	2.03(C)	
Assisted Living Facility	<u>(1)</u>	<u>(1)</u>	S
Blood Plasma Donor Center	<u>(2)</u>		Р
Cemetery/Mausoleum	(3)		Р
Church/House of Worship	<u>(4)</u>	<u>(2)</u>	S
College, University, or Seminary	<u>(5)</u>		S
Convalescent Care Facility/Nursing Home	<u>(6)</u>		Р
Congregate Care Facility/Elderly Housing	<u>(7)</u>	<u>(3)</u>	S
Daycare with Seven (7) or More Children	<u>(9)</u>	<u>(4)</u>	Р
Emergency Ground Ambulance Services	<u>(10)</u>		Р
Government Facility	<u>(12)</u>		Р
Hospice	<u>(14)</u>		Р
Hospital	<u>(15)</u>		Р
Public Library, Art Gallery or Museum	<u>(16)</u>		Р
Mortuary or Funeral Chapel	<u>(17)</u>		Р
Local Post Office	(18)		Р
Public or Private Primary School	<u>(21)</u>	<u>(7)</u>	Р
Public or Private Secondary School	(22)	<u>(8)</u>	Р
Temporary Education Building for a Public or Private School	(23)	<u>(9)</u>	S
Trade School	(24)		Р
OFFICE AND PROFESSIONAL LAND USES	2.02(D)	2.03(D)	
Financial Institution with Drive-Through	<u>(1)</u>	<u>(1)</u>	Р
Financial Institution without Drive-Through	<u>(1)</u>		Р
Office or Medical Office Building less than 5,000 SF	<u>(2)</u> & <u>(3)</u>		Р

# LEGEND: Land Use NOT Permitted P Land Use Permitted By-Right P Land Use Permitted with Conditions S Land Use Permitted Specific Use Permit (SUP) X Land Use Prohibited by Overlay District A Land Use Permitted as an Accessory Use

Reference April 20   Political Pol	LAND USE SCHEDULE	LAND USE DEFINITION REFERENCE	CONDITIONAL USE REFERENCE	COMMERCIAL (C) DISTRICT
Temporary Carrival, Circus, or Amusement Rede   11	LAND OSL SCHILDOLL		Reference [Article 04, Permissible Uses]	OOMINIERONE (O) DIGTRIOT
Temporary Carnival, Circus, or Amusement Ride         (1)         (1)         P           Indoor Commercial Amusement/Recreation         (2)         (2)         P           Outdoor Commercial Amusement/Recreation         (3)         (3)         S           Public or Private Community or Roreation Club as an Accessory Use         (4)         P           Physical Country Club         (5)         S           Golf Driving Range         (6)         S           Important Fundrianing Events by Non-Profit         (7)         (4)         P           Indoor Gun Club with Steet or Target Range         (6)         (5)         P           Heath Club or Gym         (9)         P         P           Private Club, Lodge or Fraterial Organization         (10)         (6)         P           Public Park or Playground         (11)         S         P           Tennic Scourts (i.e. Not Accessory to a Public or Private County Club)         (14)         S         P           Theater         (15)         P         P           Tennic Scourts (i.e. Not Accessory to a Public or Private County Club)         (14)         S         P           Theater         (15)         P         P           Tennic Scourts (i.e. Not Accessory to a Public or Private County Club)<	Office or Medical Office Building 5,000 SF or Greater	<u>(2)</u> & <u>(3)</u>		Р
Indoor Commercial Amusement/Recreation   22   22   P	RECREATION, ENTERTAINMENT AND AMUSEMENT LAND USES	2.02(E)	2.03(E)	
Outdoor Commercial Amusement/Recreation         (3)         (3)         (3)         S           Public or Phicate Community or Recreation Club as an Accassory Use         (4)         P         P           Private Country Club         (5)         S         S           Goff Driving Range         (6)         S         S           Temporary Fundrasing Events by Non-Profit         (7)         (4)         P           Indoor Club with Skeet or Target Range         (8)         (5)         P           Health Club or Gym         (9)         G         P           Phyrate Club, Lodge or Fraternal Organization         (10)         (6)         P           Phyrate Club, Lodge or Fraternal Organization         (10)         (6)         P           Phyrate Club, Lodge or Fraternal Organization         (10)         (6)         P           Phyrate Club, Lodge or Fraternal Organization         (10)         (6)         P           Phyrate Club, Lodge or Fraternal Organization         (10)         (6)         P           Phyrate Club, Lodge or Fraternal Organization         (10)         (6)         P           Phyrate Club, Lodge or Fraternal Organization         (10)         (6)         S           Phyrate Club, Lodge or Fraternal Organization         (10)	Temporary Carnival, Circus, or Amusement Ride	<u>(1)</u>	<u>(1)</u>	Р
Public or Private Community or Recreation Club as an Accessory Use	Indoor Commercial Amusement/Recreation	<u>(2)</u>	<u>(2)</u>	Р
Private Country Club	Outdoor Commercial Amusement/Recreation	(3)	<u>(3)</u>	S
Golf Driving Range   Gol	Public or Private Community or Recreation Club as an Accessory Use	<u>(4)</u>		Р
Temporary Fundraising Events by Non-Profit         (?)         (4)         P           Indoor Gun Club with Skeet or Target Range         (8)         (5)         P           Health Cub or Gym         (9)         P           Private Cub, Lodge or Fratemal Organization         (10)         (6)         P           Private Sports Avena, Stadium, andor Track         (11)         S         S           Public Park or Playground         (12)         P         P           Tennis Courts (i.e. Not Accessory to a Public or Private Country Citub)         (14)         S         S           Theater         (15)         P         P         P           RETAIL AND PERSONAL SERVICES LAND USES         202(F)         2.03(F)         P           Alcoholic Beverage Package Sales         (11)         (1)         P           Alcoholic Beverage Store         (2)         (2)         (2)         S           Antique/Collectible Store         (3)         P         P           Astrologer, Hyprotist, or Psychic         (4)         P         P           Banque Facility/Event Hall         (5)         (3)         S           Brew Pub         (7)         P         P           Business School         (3)         S	Private Country Club	<u>(5)</u>		S
Indoor Gun Club with Skeet or Target Range   (6)   (5)   P     Health Club or Gym   (9)   P     Private Club, Lodge or Fratemal Organization   (10)   (6)   P     Private Sports Arena, Stadium, and/or Track   (11)   S     Private Sports Arena, Stadium, and/or Track   (11)   S     Peniblic Park or Playground   (12)   P     Tennis Courts (i.e. Not Accessory to a Public or Private County Club)   (14)   S     Theater   (15)   P     RETAIL AND PERSONAL SERVICES LAND USES   2,02(F)   2,03(F)     Alcoholic Beverage Package Sales   (1)   (1)   (1)   P     Alcoholic Beverage Shore   (2)   (2)   S     Antique/Collectible Store   (3)   P     Astrologer, Hypnoist, or Psychic   (4)   P     Banquet Facility/Event Hall   (5)   P     Portable Beverage Service Facility   (6)   (3)   S     Brew Pub   (7)   P     Business School   (8)   P     Calering Service   (9)   P     Calering Service   (11)   P     Calering Service   (11)   P     Craff Micro Brewery, Distillery and/or Winery   (12)   (6)   S     Incidental Display   (13)   (6)   P     Craft Micro Brewery, Distillery and/or Winery   (12)   (6)   S     General Personal Service   (16)   (8)   P     General Personal Service   (16)   (8)   P     General Resonal Service   (16)   (9)   P     Hair Salon and/or Manicurist   (18)   P     Laundromat With Dropotififickup Services   (19)   P     Massage Therapist   (21)   P     Massage Therapist   (21)   P     Massage Therapist   (21)   P     Private Museum or Art Gallery   (22)   P	Golf Driving Range	<u>(6)</u>		S
Health Club or Cym   (9)	Temporary Fundraising Events by Non-Profit	<u>(7)</u>	<u>(4)</u>	Р
Private Club, Lodge or Fraternal Organization         (10)         (6)         P           Private Sports Arena, Stadium, and/or Track         (11)         S           Public Park or Playground         (12)         P           Tennis Courts (i.e. Not Accessory to a Public or Private Country Club)         (14)         S           Tennis Courts (i.e. Not Accessory to a Public or Private Country Club)         (15)         P           RETAIL AND FERSONAL SERVICES LAND USES         2.02(F)         2.03(F)           Alcoholic Beverage Package Sales         (1)         (1)         (1)           Alcoholic Beverage Store         (2)         (2)         (2)         S           Antique/Collectible Store         (3)         P         P           Antique/FallityfEvent Hall         (5)         P         P           Banquet FacilityfEvent Hall         (5)         P         P           Pottable Beverage Service Facility         (6)         (3)         S           Brew Pub         (7)         P         P           Business School         (8)         P         P           Catering Service         (9)         P         P           Temporary Christmas Tree Sales Lot and/or Similar Uses         (10)         (4)         P	Indoor Gun Club with Skeet or Target Range	(8)	<u>(5)</u>	Р
Private Sports Arena, Stadium, and/or Track         (11)         S           Public Park or Playground         (12)         P           Tennis Courts (i.e. Not Accessory to a Public or Private Country Club)         (14)         S           Theater         (15)         P           RETAIL AND PERSONAL SERVICES LAND USES         2.02(F)         2.03(F)           Alcoholic Beverage Package Sales         (11)         (1)         P           Alcoholic Beverage Store         (2)         (2)         (2)         S           Antique/Collectible Store         (3)         P         P           Astrologer, Hypnotist, or Psychic         (4)         P         P           Banquet Facility/Event Hall         (5)         P         P           Portable Beverage Service Facility         (6)         (3)         S         P           Brew Pub         (7)         P         P           Business School         (8)         P         P           Catering Service         (9)         P         P           Temporary Christmas Tree Seles Lot and/or Similar Uses         (10)         (4)         P         P           Captic Center         (11)         P         P         P         P	Health Club or Gym	(9)		Р
Public Park or Playground         (12)         P           Tennis Courts (i.e. Not Accessory to a Public or Private Country Club)         (14)         S           Theater         (15)         P           RETAL AND PERSONAL SERVICES LAND USES         2.02(F)         2.03(F)           Alcoholic Beverage Package Sales         (1)         (1)         P           Alcoholic Beverage Store         (2)         (2)         S           Antique/Collectible Store         (3)         P           Antique/Collectible Store         (4)         P           Banquet Facility/Event Hall         (5)         P           Banquet Facility/Event Hall         (6)         (3)         S           Brew Pub         (7)         P           Business School         (8)         P           Catering Service         (9)         P           Temporary Christmas Tree Sales Lot and/or Similar Uses         (10)         (4)         P           Catering Service         (9)         P         P           CraftMicro Brewary, Distillery and/or Winery         (12)         (5)         S           Incidental Display         (13)         (6)         P           Food Trucks/Trailers         (14)         (7)         P<	Private Club, Lodge or Fraternal Organization	<u>(10)</u>	<u>(6)</u>	Р
Tennis Courts (i.e. Not Accessory to a Public or Private Country Club)  Theater  (15)  PRETAIL AND PERSONAL SERVICES LAND USES  2.02(F)  Alcoholic Beverage Package Sales  (1)  Alcoholic Beverage Package Sales  (1)  Alcoholic Beverage Store  (2)  (2)  (3)  PAstrologer, Hypnotist, or Psychic  Banquet Facility/Event Hall  (5)  Portable Beverage Service Facility  (6)  (3)  Serw Pub  Brew Pub  (7)  Public Business School  (8)  Catering Service  (9)  Catering Service  (10)  (4)  Percorporary Christmas Tree Sales Lot and/or Similar Uses  (10)  (4)  Percorporary Christmas Tree Sales Lot and/or Similar Uses  (10)  (4)  Percorporary Christmas Tree Sales Lot and/or Similar Uses  (10)  (4)  Percorporary Christmas Tree Sales Lot and/or Similar Uses  (10)  (4)  Percorporary Christmas Tree Sales Lot and/or Similar Uses  (10)  (4)  Percorporary Christmas Tree Sales Lot and/or Similar Uses  (10)  (4)  Percorporary Christmas Tree Sales Lot and/or Similar Uses  (10)  (4)  Percorporary Christmas Tree Sales Lot and/or Similar Uses  (10)  (4)  Percorporary Christmas Tree Sales Lot and/or Similar Uses  (10)  (4)  Percorporary Christmas Tree Sales Lot and/or Similar Uses  (10)  (4)  Percorporary Christmas Tree Sales Lot and/or Similar Uses  (10)  (4)  Percorporary Christmas Tree Sales Lot and/or Similar Uses  (10)  (4)  Percorporary Christmas Tree Sales Lot and/or Similar Uses  (10)  (4)  Percorporary Christmas Tree Sales Lot and/or Similar Uses  (10)  (4)  Percorporary Christmas Tree Sales Lot and/or Similar Uses  (10)  (11)  Percorporary Christmas Tree Sales Lot and/or Similar Uses  (10)  (11)  Percorporary Christmas Tree Sales Lot and/or Similar Uses  (10)  (20)  Percorporary Christmas Ch	Private Sports Arena, Stadium, and/or Track	(11)		S
Theater	Public Park or Playground	<u>(12)</u>		Р
RETAIL AND PERSONAL SERVICES LAND USES         2.02(F)         2.03(F)           Alcoholic Beverage Package Sales         (1)         (1)         P           Alcoholic Beverage Store         (2)         (2)         S           Antique/Collectible Store         (3)         P           Astrologer, Hypnotist, or Psychic         (4)         P           Banquel Facility/Event Hall         (5)         P           Portable Beverage Service Facility         (6)         (3)         S           Frew Pub         (7)         P         P           Business School         (8)         P         P           Catering Service         (9)         P         P           Temporary Christmas Tree Sales Lot and/or Similar Uses         (10)         (4)         P           Copy Center         (11)         P         P           Craft/Micro Brewery, Distillery and/or Winery         (12)         (5)         S           Incidental Display         (13)         (6)         P           Food Trucks/Trailers         (14)         (7)         P           Garden Supply/Plant Nursery         (15)         (8)         P           General Retail Store         (17)         P         P	Tennis Courts (i.e. Not Accessory to a Public or Private Country Club)	(14)		S
RETAIL AND PERSONAL SERVICES LAND USES         2.02(F)         2.03(F)           Alcoholic Beverage Package Sales         (1)         (1)         P           Alcoholic Beverage Store         (2)         (2)         S           Antique/Collectble Store         (3)         P         P           Astrologer, Hypnolist, or Psychic         (4)         P         P           Banquet Facility/Event Hall         (5)         P         P           Portable Beverage Service Facility         (6)         (3)         S           Brew Pub         (7)         P         P           Business School         (8)         P         P           Catering Service         (9)         P         P           Temporary Christmas Tree Sales Lot and/or Similar Uses         (10)         (4)         P           Copy Center         (11)         P         P           Captifulicro Brewery, Distillery and/or Winery         (12)         (5)         S           Incidental Display         (13)         (6)         P           Food Trucks/Trailers         (14)         (7)         P           Garden Supply/Plant Nursery         (15)         (8)         P           General Retail Store         (17)	Theater	(15)		Р
Alcoholic Beverage Package Sales         (1)         (1)         P           Alcoholic Beverage Store         (2)         (2)         S           Antique/Collectible Store         (3)         P         P           Astrologer, Hypnotist, or Psychic         (4)         P         P           Banquet Facility/Event Hall         (5)         P         P           Portable Beverage Service Facility         (6)         (3)         S           Brew Pub         (7)         P         P           Business School         (8)         P         P           Catering Service         (9)         P         P           Temporary Christmas Tree Sales Lot and/or Similar Uses         (10)         (4)         P         P           Copy Center         (11)         P         P         P         P         P         P         P         P         P         P         P         P         P         P         P         P         P         P         P         P         P         P         P         P         P         P         P         P         P         P         P         P         P         P         P         P         P         P	RETAIL AND PERSONAL SERVICES LAND USES		2.03(F)	
Alcoholic Beverage Store         (2)         (2)         S           Antique/Collectible Store         (3)         P           Astrologer, Hypnotist, or Psychic         (4)         P           Banquet Facility/Event Hall         (5)         P           Portable Beverage Service Facility         (6)         (3)         S           Brew Pub         (7)         P         P           Business School         (8)         P         P           Catering Service         (9)         P         P           Temporary Christmas Tree Sales Lot and/or Similar Uses         (10)         (4)         P         P           Copy Center         (11)         P         P         P           Copy Center         (11)         P         P           Craft/Micro Brewey, Distillery and/or Winery         (12)         (5)         S           Incidental Display         (13)         (6)         P           Food Trucks/Trailers         (14)         (7)         P           Garden Supply/Plant Nursery         (15)         P           General Personal Service         (16)         (8)         P           General Retail Store         (17)         P           Hair Salon and	Alcoholic Beverage Package Sales	1	(1)	Р
Astrologer, Hypnotist, or Psychic         (4)         P           Banquet Facility/Event Hall         (5)         P           Portable Beverage Service Facility         (6)         (3)         S           Brew Pub         (7)         P           Business School         (8)         P           Catering Service         (9)         P           Temporary Christmas Tree Sales Lot and/or Similar Uses         (10)         (4)         P           Copy Center         (11)         P           Craft/Micro Brewery, Distillery and/or Winery         (12)         (5)         S           Incidental Display         (13)         (6)         P           Food Trucks/Trailers         (14)         (7)         P           Garden Supply/Plant Nursery         (15)         P           General Personal Service         (16)         (8)         P           General Retail Store         (17)         P           Hair Salon and/or Manicurist         (18)         P           Laundromat with Dropoff/Pickup Services         (19)         P           Self Service Laundromat         (20)         P           Massage Therapist         (21)         P	Alcoholic Beverage Store	(2)	(2)	S
Banquet Facility/Event Hall   (5)   (5)   (3)   (5)   (5)   (3)   (5)   (5)   (5)   (5)   (5)   (5)   (5)   (5)   (5)   (5)   (5)   (5)   (5)   (5)   (5)   (5)   (5)   (5)   (5)   (5)   (5)   (5)   (5)   (5)   (5)   (5)   (5)   (5)   (5)   (5)   (5)   (5)   (5)   (5)   (5)   (5)   (5)   (5)   (5)   (5)   (5)   (5)   (5)   (5)   (5)   (5)   (5)   (5)   (5)   (5)   (5)   (5)   (5)   (5)   (5)   (5)   (5)   (5)   (5)   (5)   (5)   (5)   (5)   (5)   (5)   (5)   (5)   (5)   (5)   (5)   (5)   (5)   (5)   (5)   (5)   (5)   (5)   (5)   (5)   (5)   (5)   (5)   (5)   (5)   (5)   (5)   (5)   (5)   (5)   (5)   (5)   (5)   (5)   (5)   (5)   (5)   (5)   (5)   (5)   (5)   (5)   (5)   (5)   (5)   (5)   (5)   (5)   (5)   (5)   (5)   (5)   (5)   (5)   (5)   (5)   (5)   (5)   (5)   (5)   (5)   (5)   (5)   (5)   (5)   (5)   (5)   (5)   (5)   (5)   (5)   (5)   (5)   (5)   (5)   (5)   (5)   (5)   (5)   (5)   (5)   (5)   (5)   (5)   (5)   (5)   (5)   (5)   (5)   (5)   (5)   (5)   (5)   (5)   (5)   (5)   (5)   (5)   (5)   (5)   (5)   (5)   (5)   (5)   (5)   (5)   (5)   (5)   (5)   (5)   (5)   (5)   (5)   (5)   (5)   (5)   (5)   (5)   (5)   (5)   (5)   (5)   (5)   (5)   (5)   (5)   (5)   (5)   (5)   (5)   (5)   (5)   (5)   (5)   (5)   (5)   (5)   (5)   (5)   (5)   (5)   (5)   (5)   (5)   (5)   (5)   (5)   (5)   (5)   (5)   (5)   (5)   (5)   (5)   (5)   (5)   (5)   (5)   (5)   (5)   (5)   (5)   (5)   (5)   (5)   (5)   (5)   (5)   (5)   (5)   (5)   (5)   (5)   (5)   (5)   (5)   (5)   (5)   (5)   (5)   (5)   (5)   (5)   (5)   (5)   (5)   (5)   (5)   (5)   (5)   (5)   (5)   (5)   (5)   (5)   (5)   (5)   (5)   (5)   (5)   (5)   (5)   (5)   (5)   (5)   (5)   (5)   (5)   (5)   (5)   (5)   (5)   (5)   (5)   (5)   (5)   (5)   (5)   (5)   (5)   (5)   (5)   (5)   (5)   (5)   (5)   (5)   (5)   (5)   (5)   (5)   (5)   (5)   (5)   (5)   (5)   (5)   (5)   (5)   (5)   (5)   (5)   (5)   (5)   (5)   (5)   (5)   (5)   (5)   (5)   (5)   (5)   (5)   (5)   (5)   (5)   (5)   (5)   (5)   (5)   (5)   (5)   (5)   (5)   (5)   (5)   (5)   (5)   (5)   (5)   (5)	Antique/Collectible Store	(3)		Р
Portable Beverage Service Facility   (6)	Astrologer, Hypnotist, or Psychic	<u>(4)</u>		Р
Brew Pub   (7)	Banquet Facility/Event Hall	<u>(5)</u>		Р
Business School   (8)	Portable Beverage Service Facility	<u>(6)</u>	<u>(3)</u>	S
Catering Service         (9)         P           Temporary Christmas Tree Sales Lot and/or Similar Uses         (10)         (4)         P           Copy Center         (11)         P           Craft/Micro Brewery, Distillery and/or Winery         (12)         (5)         S           Incidental Display         (13)         (6)         P           Food Trucks/Trailers         (14)         (7)         P           Garden Supply/Plant Nursery         (15)         P           General Personal Service         (16)         (8)         P           General Retail Store         (17)         P           Hair Salon and/or Manicurist         (18)         P           Laundromat with Dropoff/Pickup Services         (19)         P           Self Service Laundromat         (20)         P           Massage Therapist         (21)         P           Private Museum or Art Gallery         (22)         P	Brew Pub	(7)		Р
Temporary Christmas Tree Sales Lot and/or Similar Uses         (10)         (4)         P           Copy Center         (11)         P           Craft/Micro Brewery, Distillery and/or Winery         (12)         (5)         S           Incidental Display         (13)         (6)         P           Food Trucks/Trailers         (14)         (7)         P           Garden Supply/Plant Nursery         (15)         P           General Personal Service         (16)         (8)         P           General Retail Store         (17)         P           Hair Salon and/or Manicurist         (18)         P           Laundromat with Dropoff/Pickup Services         (19)         P           Self Service Laundromat         (20)         P           Massage Therapist         (21)         P           Private Museum or Art Gallery         (22)         P	Business School	(8)		Р
Copy Center         (11)         P           Craft/Micro Brewery, Distillery and/or Winery         (12)         (5)         S           Incidental Display         (13)         (6)         P           Food Trucks/Trailers         (14)         (7)         P           Garden Supply/Plant Nursery         (15)         P           General Personal Service         (16)         (8)         P           General Retail Store         (17)         P           Hair Salon and/or Manicurist         (18)         P           Laundromat with Dropoff/Pickup Services         (19)         P           Self Service Laundromat         (20)         P           Massage Therapist         (21)         P           Private Museum or Art Gallery         (22)         P	Catering Service	<u>(9)</u>		Р
Craft/Micro Brewery, Distillery and/or Winery         (12)         (5)         S           Incidental Display         (13)         (6)         P           Food Trucks/Trailers         (14)         (7)         P           Garden Supply/Plant Nursery         (15)         P           General Personal Service         (16)         (8)         P           General Retail Store         (17)         P           Hair Salon and/or Manicurist         (18)         P           Laundromat with Dropoff/Pickup Services         (19)         P           Self Service Laundromat         (20)         P           Massage Therapist         (21)         P           Private Museum or Art Gallery         (22)         P	Temporary Christmas Tree Sales Lot and/or Similar Uses	<u>(10)</u>	<u>(4)</u>	Р
Incidental Display	Copy Center	<u>(11)</u>		Р
Food Trucks/Trailers         (14)         (7)         P           Garden Supply/Plant Nursery         (15)         P           General Personal Service         (16)         (8)         P           General Retail Store         (17)         P           Hair Salon and/or Manicurist         (18)         P           Laundromat with Dropoff/Pickup Services         (19)         P           Self Service Laundromat         (20)         P           Massage Therapist         (21)         P           Private Museum or Art Gallery         (22)         P	Craft/Micro Brewery, Distillery and/or Winery	(12)	<u>(5)</u>	S
Garden Supply/Plant Nursery         (15)         P           General Personal Service         (16)         (8)         P           General Retail Store         (17)         P           Hair Salon and/or Manicurist         (18)         P           Laundromat with Dropoff/Pickup Services         (19)         P           Self Service Laundromat         (20)         P           Massage Therapist         (21)         P           Private Museum or Art Gallery         (22)         P	Incidental Display	(13)	<u>(6)</u>	Р
General Personal Service         (16)         (8)         P           General Retail Store         (17)         P           Hair Salon and/or Manicurist         (18)         P           Laundromat with Dropoff/Pickup Services         (19)         P           Self Service Laundromat         (20)         P           Massage Therapist         (21)         P           Private Museum or Art Gallery         (22)         P	Food Trucks/Trailers	(14)	<u>(7)</u>	Р
General Retail Store         (17)         P           Hair Salon and/or Manicurist         (18)         P           Laundromat with Dropoff/Pickup Services         (19)         P           Self Service Laundromat         (20)         P           Massage Therapist         (21)         P           Private Museum or Art Gallery         (22)         P	Garden Supply/Plant Nursery	<u>(15)</u>		Р
Hair Salon and/or Manicurist         (18)         P           Laundromat with Dropoff/Pickup Services         (19)         P           Self Service Laundromat         (20)         P           Massage Therapist         (21)         P           Private Museum or Art Gallery         (22)         P	General Personal Service	(16)	<u>(8)</u>	Р
Laundromat with Dropoff/Pickup Services  (19)  Self Service Laundromat  (20)  Massage Therapist  (21)  Private Museum or Art Gallery  (22)  P	General Retail Store	(17)		Р
Self Service Laundromat         (20)         P           Massage Therapist         (21)         P           Private Museum or Art Gallery         (22)         P	Hair Salon and/or Manicurist	(18)		Р
Massage Therapist         (21)         P           Private Museum or Art Gallery         (22)         P	Laundromat with Dropoff/Pickup Services	(19)		Р
Private Museum or Art Gallery (22)	Self Service Laundromat	(20)		Р
_	Massage Therapist	(21)		Р
Night Club, Discotheque, or Dance Hall (23)	Private Museum or Art Gallery	(22)		Р
	Night Club, Discotheque, or Dance Hall	(23)		Р

# Land Use NOT Permitted P Land Use Permitted By-Right P Land Use Permitted with Conditions S Land Use Permitted Specific Use Permit (SUP) X Land Use Prohibited by Overlay District A Land Use Permitted as an Accessory Use

A Land Use Permitted as an Accessory Use	LAND HOE BEEN ITION	OONDITIONAL HOE	
LAND USE SCHEDULE	LAND USE DEFINITION REFERENCE [Reference Article 13, Definitions]	CONDITIONAL USE REFERENCE Reference [Article 04, Permissible Uses]	COMMERCIAL (C) DISTRICT
Pawn Shop	(24)		S
Permanent Cosmetics	<u>(25)</u>	<u>(9)</u>	A
Pet Shop	<u>(26)</u>		Р
Temporary Real Estate Sales Office	(27)		Р
Rental Store without Outside Storage and/or Display	<u>(28)</u>	<u>(10)</u>	Р
Restaurant with less than 2,000 SF with Drive-Through or Drive-In	(29)	<u>(11)</u>	S
Restaurant with less than 2,000 SF without Drive-Through or Drive-In	<u>(30)</u>		Р
Restaurant with 2,000 SF or more with Drive-Through or Drive-In	(29)	(12)	Р
Restaurant with 2,000 SF or more without Drive-Through or Drive-In	(30)		Р
Retail Store with Gasoline Sales that has Two (2) or less Dispensers (i.e. a Maximum of Four [4] Vehicles)	<u>(31)</u>	(13)	Р
Retail Store with Gasoline Sales that has more than Two (2) Dispensers	(32)	<u>(13)</u>	Р
Secondhand Dealer	<u>(33)</u>		Р
Art, Photography, or Music Studio	<u>(33)</u>		Р
Tailor, Clothing, and/or Apparel Shop	<u>(34)</u>		Р
COMMERCIAL AND BUSINESS SERVICES LAND USES	2.02(G)	2.03(G)	
Bail Bond Service	<u>(1)</u>		S
Building and Landscape Material with Limited Outside Storage	<u>(2)</u>	<u>(2)</u>	Р
Building Maintenance, Service, and Sales without Outside Storage	<u>(3)</u>		Р
Electrical, Watch, Clock, Jewelry and/or Similar Repair	<u>(6)</u>		Р
Furniture Upholstery/Refinishing and Resale	<u>(8)</u>	<u>(4)</u>	S
Heavy Machinery and Equipment Rental, Sales, and Service	<u>(10)</u>	<u>(5)</u>	S
Locksmith	<u>(11)</u>		Р
Research and Technology or Light Assembly	<u>(15)</u>		S
Shoe and Boot Repair and Sales	<u>(16)</u>		Р
Temporary On-Site Construction Office	<u>(18)</u>	<u>(6)</u>	Р
AUTO AND MARINE RELATED LAND USES	2.02(H)	2.03(H)	
Minor Auto Repair Garage	<u>(2)</u>	<u>(2)</u>	S
Automobile Rental	<u>(3)</u>		S
New or Used Boat and Trailer Dealership	<u>(4)</u>	<u>(3)</u>	S
Full Service Car Wash and Auto Detail	<u>(5)</u>	<u>(4)</u>	Р
Self Service Car Wash	<u>(5)</u>	<u>(4)</u>	Р
New and/or Used Indoor Motor Vehicle Dealership/Showroom	<u>(6)</u>	<u>(5)</u>	S
New Motor Vehicle Dealership-for Cars and Light Trucks	<u>(7)</u>	<u>(6)</u>	S
Used Motor Vehicle Dealership for Cars and Light Trucks)	<u>(7)</u>	<u>(7)</u>	A
Commercial Parking	<u>(8)</u>		Р
Non-Commercial Parking Lot	<u>(9)</u>		Р
Recreational Vehicle (RV) Sales and Service	<u>(10)</u>		S
Service Station	<u>(11)</u>	<u>(8)</u>	Р
INDUSTRIAL AND MANUFACTURING LAND USES	2.02(I)	2.03(I)	

# LEGEND: Land Use NOT Permitted P Land Use Permitted By-Right P Land Use Permitted with Conditions S Land Use Permitted Specific Use Permit (SUP) X Land Use Prohibited by Overlay District A Land Use Permitted as an Accessory Use

LAND USE SCHEDULE	LAND USE DEFINITION REFERENCE [Reference Article 13, Definitions]	CONDITIONAL USE REFERENCE Reference [Article 04, Permissible Uses]	COMMERCIAL (C) DISTRICT
Temporary Asphalt or Concrete Batch Plant	<u>(2)</u>	<u>(2)</u>	Р
Mining and Extraction of Sand, Gravel, Oil and/or Other Materials	<u>(12)</u>	<u>(5)</u>	S
WHOLESALE, DISTRIBUTION AND STORAGE LAND USES	2.02(J)	2.03(J)	
Mini-Warehouse	<u>(4)</u>	<u>(1)</u>	S
Wholesale Showroom Facility	(8)		S
UTILITIES, COMMUNICATIONS AND TRANSPORTATION LAND USES	2.02(K)	2.03(K)	
Antenna for an Amateur Radio	<u>(3)</u>	<u>(2)</u>	А
Antenna Dish	<u>(4)</u>	<u>(3)</u>	А
Freestanding Commercial Antenna (i.e. Monopole or a Similar Structure)	<u>(5)</u>	<u>(4)</u>	Р
Mounted or Attached Commercial Antenna	<u>(6)</u>	<u>(5)</u>	Р
Commercial Drone Delivery Hub	(8)	(6)	S
Helipad	<u>(9)</u>		S
Utilities (Non-Municipally Owned or Controlled), Including Sanitary Landfill, Water Treatment, and Supply, and Wastewater Treatment	<u>(10)</u>		S
Municipally Owned or Controlled Facilities, Utilities and Uses (Includes Utilities with a Franchise Utility Agreement with the City of Rockwall)	<u>(11)</u>		Р
Private Streets	(12)		S
Radio Broadcasting	<u>(13)</u>		Р
Railroad Yard or Shop	<u>(14)</u>		S
Recording Studio	<u>(15)</u>		Р
Satellite Dish	<u>(16)</u>		А
Solar Energy Collector Panels and Systems	<u>(17)</u>	<u>(7)</u>	А
Transit Passenger Facility	<u>(18)</u>		S
TV Broadcasting and Other Communication Service	(20)		S
Utilities Holding a Franchise from the City of Rockwall	(21)		S
Utility Installation Other than Listed	(22)		S
Utility/Transmission Lines	(23)		S

#### 01 CENTRAL DISTRICT

#### DISTRICT DESCRIPTION

The Central District is composed of a wide range of land uses that vary from single-family to industrial. The district's residential areas consist of suburban residential (e.g. Park Place), estate and rural residential (e.g. Rolling Meadows Subdivision), and higher density residential developments (e.g. Evergreen Senior Living). The Central District also incorporates a high volume of industrial land uses adjacent to the Union Pacific/Dallas Garland and Northeastern Rail Road line that bisects the district—and City—in an east/west direction. The Ralph Hall Municipal Airport and several other large public/school facilities are also located within the boundaries of this district.

02.20%

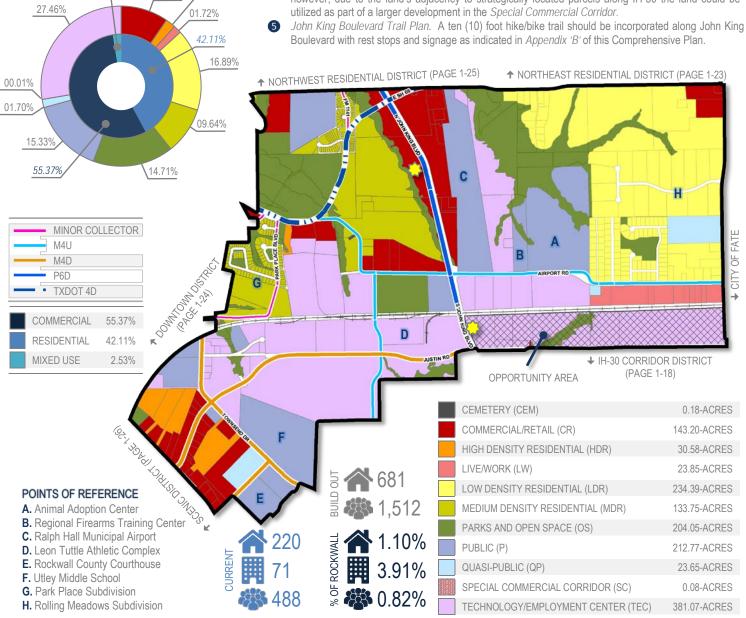
10.32%



#### DISTRICT STRATEGIES

The Central District still has some key vacant and underutilized tracts of land that are anticipated to shape the area moving forward. Taking these areas into consideration the following are the strategies for this district:

- Live/Work. The live/work designation in this district is intended to provide flexibility for land owners, adjacent to the railroad tracks, to transition their properties -- when appropriate -- to low intensity office/retail land uses that are similar in scale and scope to the adjacent residential properties.
- 2 Suburban Residential. While many of the larger tracts in this area are not large enough to support a master planned community (which is characteristic of Northern Estates and Northwest Residential Districts), any new Suburban Residential developments should include a mix of larger to mid-sized lots. Lots in these developments should not be smaller than existing Suburban Residential lots in this district, but should be comparable in size to newer developments (i.e. Ridgecrest Subdivision). In addition, newer subdivisions adjacent to existing larger lot subdivisions should provide a transition (e.g. larger lots or a large landscape buffer) adjacent to the existing subdivision.
- 3 Commercial/Retail Centers. The commercial/retail centers in this district are intended to support existing and proposed residential developments, and should be compatible in scale with adjacent residential structures (i.e. are more characteristic of neighborhood/convenience centers); however, areas adjacent to John King Boulevard should be capable of accommodating mid to large-scale commercial users. All commercial developments should incorporate appropriate screening (e.g. berms, landscaping and large buffers) to transition uses.
- 4 Industrial/Special Commercial Corridor Opportunity Area. The area south of the railroad tracks that is indicated by a crosshatched pattern represents an opportunity area in the City of Rockwall. Due to its adjacency to the railroad tracks, the land is naturally suitable for Technology/Industrial land uses; however, due to the land's adjacency to strategically located parcels along IH-30 the land could be utilized as part of a larger development in the Special Commercial Corridor.



#### 01.02 COMMERCIAL • • •









#### COMMERCIAL/RETAIL (CR)

The Commercial/Retail land use category is characterized by single to multi-tenant commercial retail centers along major arterials at key intersections. These areas are typically considered to be convenience shopping centers and service adjacent residential subdivisions. Zoning in conformance with the Commercial/Retail land uses category can be incorporated into a Planned Development (PD) District as part of a larger mix-use master planned community, and may vary in size depending on the adjacent service area. In certain cases where commercial land uses are eminent, it may be appropriate to incorporate zoning in conformance to the Commercial land use category on all four (4) corners of an intersection; however, this is not necessary in all cases. These areas should be designed with the pedestrian in mind, and provide connections between the commercial land use and the adjacent residential subdivision.

#### DESIGNATION CHARACTERISTICS

- Primary Land Uses: Commercial Retail Buildings, Restaurants/Brew Pubs, Multi-Tenant Commercial Centers, Neighborhood Centers and Convenience Centers
- Secondary Land Uses: Office/Financial Institutions, Parks, Open Space, and Institutional/Civic Land Uses
- Zoning Districts: Neighborhood Services (NS) District, General Retail (GR) District, Commercial (C) District and certain mixed-use Planned Development (PD) Districts

#### EXISTING LAND USE EXAMPLES

- Shops at Stone Creek
- 2 Corner of the Intersection of N. Lakeshore Drive and N. Goliad Street [SH-205]
- Walmart Neighborhood Market Shopping Center



#### COMMERCIAL/INDUSTRIAL (CI)

The Commercial/Industrial land use category typically is characterized by smaller business and industrial land uses that are focused around assembly, manufacturing and fabrication. This designation may also accommodate land uses that require outside storage. These areas are also appropriate for small business and business incubator arrangements. Land uses under this designation should be heavily screened by landscaping and should be separated from other land uses using large buffers and roadways. These areas are not appropriate adjacent to residential land use designations and should be separated from these areas using transitional land uses.

#### DESIGNATION CHARACTERISTICS

- Primary Land Uses: Small Scale Manufacturing, Assembly, and Fabrication Businesses, Business Incubators, Contractors Shops, and Heavy Equipment/Truck Rental Businesses
- Secondary Land Uses: Warehouse and Outside Storage
- 3 Zoning Districts: Heavy Commercial (HC) District and Heavy Industrial (HI) District

#### EXISTING LAND USE EXAMPLES

- Areas Adjacent to National Drive
- Areas Adjacent to Sids Road



#### **BUSINESS CENTERS (BC)**

The Business Center land use designation is intended to provide areas with a variety of employment options. While focusing on employment land uses, these areas may also incorporate limited supporting land uses (e.g. restaurants and commercial-retail) that complement the primary land uses. These areas should be designed with public amenities and greenspaces, increased landscaping, and unique design features that will help create a sense of place.

#### **DESIGNATION CHARACTERISTICS**

- Primary Land Uses: Professional Offices, Corporate Offices, General Offices, Institutional Land Uses, Research and Design/Development Businesses, and Technology/Data Centers.
- Secondary Land Uses: Supporting Restaurants and Commercial-Retail Land Uses, Hotels, Parks, Open Space and Civic Uses
- 3 Zoning Districts: Commercial (C) District, Light Industrial (LI) District, and Planned Development (PD) Districts

#### EXISTING LAND USE EXAMPLES

1 Trend Tower

















#### **CITY OF ROCKWALL**

#### ORDINANCE NO. 25-XX

AN ORDINANCE OF THE CITY COUNCIL OF THE CITY OF ROCKWALL. TEXAS. **AMENDING** THE UNIFIED DEVELOPMENT CODE [ORDINANCE NO. 20-02] OF THE CITY OF ROCKWALL, AS HERETOFORE AMENDED, SO AS TO APPROVE A CHANGE IN ZONING FROM AN AGRICULTURAL (AG) DISTRICT TO A COMMERCIAL (C) DISTRICT FOR A 1.650-ACRE PORTION OF A LARGER 31.393-ACRE TRACT OF LAND IDENTIFIED AS TRACT 3 OF THE N. BUTLER SURVEY, ABSTRACT NO. 20, CITY OF ROCKWALL, ROCKWALL COUNTY, TEXAS, AND BEING MORE SPECIFICALLY DESCRIBED AND DEPICTED IN EXHIBIT 'A' AND EXHIBIT 'B' THIS **ORDINANCE:** PROVIDING FOR **SPECIAL** CONDITIONS; PROVIDING FOR A PENALTY OF FINE NOT TO **EXCEED THE SUM OF TWO THOUSAND DOLLARS (\$2,000.00)** FOR EACH OFFENSE; PROVIDING FOR A SEVERABILITY CLAUSE: PROVIDING FOR REPEALER CLAUSE: Α PROVIDING FOR AN EFFECTIVE DATE.

WHEREAS, the City has received a request from Joseph Bickham of the Trinity River Development, LLC on behalf of Aaron Albright of BYJ Holdings for the approval of a <u>Zoning Change</u> from an Agricultural (AG) District to a Commercial (C) District for a 1.650-acre portion of a larger 31.393-acre identified as Tract 3 of the N. Butler Survey, Abstract No. 20, City of Rockwall, Rockwall County, Texas, zoned Agricultural (AG) District, situated within the SH-205 By-Pass Overlay (SH-205 BY-OV) District, and more fully described and depicted in *Exhibit 'A'* and *Exhibit 'B'* of this ordinance, which hereinafter shall be referred to as the *Subject Property* and incorporated by reference herein; and

WHEREAS, the Planning and Zoning Commission of the City of Rockwall and the governing body of the City of Rockwall, in compliance with the laws of the State of Texas and the ordinances of the City of Rockwall, have given the requisite notices by publication and otherwise, and have held public hearings and afforded a full and fair hearing to all property owners generally, and to all persons interested in and situated in the affected area and in the vicinity thereof, the governing body in the exercise of its legislative discretion has concluded that the Unified Development Code (UDC) [Ordinance No. 20-02] of the City of Rockwall should be amended as follows:

NOW, THEREFORE, BE IT ORDAINED by the City Council of the City of Rockwall, Texas;

**SECTION 1.** That the Unified Development Code (UDC) [Ordinance No. 20-02] of the City of Rockwall, Texas, as heretofore amended, be and the same are hereby amended by amending the zoning map of the City of Rockwall so as to change the zoning of the Subject Property from an Agricultural (AG) District to a Commercial (C) District;

**SECTION 2.** That the *Subject Property* shall be used only in the manner and for the purposes provided for a *Commercial (C) District* as stipulated in Subsection 01.01, *Use of Land and Buildings*, of Article 04, *Permissible Uses*; and, Subsection 04.01, *General Commercial District Standards*, Subsection 04.05, *Commercial (C) District*, and Subsection 06.02, *General Overlay District Standards*, of Article 05, *District Development Standards*, of the Unified Development Code [*Ordinance No. 20-02*] of the City of Rockwall as heretofore amended, as amended herein by granting of this zoning change, and as maybe amended in the future:

**SECTION 3.** That the official zoning map of the City be corrected to reflect the changes in the zoning described herein;

**SECTION 4.** That all ordinances of the City of Rockwall in conflict with the provisions of this ordinance be, and the same are hereby repealed to the extent of that conflict.

**SECTION 5.** Any person, firm, or corporation violating any of the provisions of this ordinance shall be deemed guilty of a misdemeanor and upon conviction shall be punished by a penalty of fine not to exceed the sum of *TWO THOUSAND DOLLARS* (\$2,000.00) for each offence and each and every day such offense shall continue shall be deemed to constitute a separate offense.

**SECTION 6.** If any section or provision of this ordinance or the application of that section or provision to any person, firm, corporation, situation or circumstance is for any reason judged invalid, the adjudication shall not affect any other section or provision of this ordinance or the application of any other section or provision to any other person, firm, corporation, situation or circumstance, and the City Council declares that it would have adopted the valid portions and applications of the ordinance without the invalid parts and to this end the provisions of this ordinance shall remain in full force and effect.

**SECTION 7.** That this ordinance shall take effect immediately from and after its passage.

PASSED AND APPROVED BY THE CITY COUNCIL OF THE CITY OF ROCKWALL, TEXAS, THIS THE 2<sup>nd</sup> DAY OF JUNE, 2025.

	Trace Johannesen, Mayor
ATTEST:	
Kristy Teague, City Secretary	
APPROVED AS TO FORM:	
Frank J. Garza, City Attorney	
1st Reading: May 19, 2025	

2<sup>nd</sup> Reading: <u>June 2, 2025</u>

## Exhibit 'A' Legal Description

All that certain 1.650-acre tract of land being situated in the N. Butler Survey, Abstract Number 20, in the City of Rockwall, Rockwall County, Texas, and being part of a called 34.4-acre tract of land described in a deed to BYJ Holdings, LLC, recorded in Document Number 2024-11269 of the Official Public Records of said county, and said 1.650 acres being more particularly described by metes and bounds as follows:

**BEGINNING** at a 1/2 inch iron rebar found in the occupied west right-of-way of N John King Boulevard, a 120-foot-wide public right-of-way (by use and occupation), said point being the northwest corner of a called 0.815 acre tract of land described in "Exhibit A" as "Proposed 205 By-pass", recorded in Volume 5913, Page 123 of the Deed Records of said county, and being in the north line of a called 16.84 acre tract of land described in a deed to Rockwall Property Corporation, recorded in Document Number 2006-00358953 of said Official Public Records;

**THENCE** North 72°36'36" West, with the dividing line of said 34.4-acre tract and said 16.84-acre tract, a distance of 232.53 feet to a 3/8-inch iron rebar found;

**THENCE** North 69°55'17" West, continuing with said dividing line, a distance of 123.82 feet to a 1/2-inch iron rebar with cap stamped "RPLS 5034" found for the northeast corner of a called 6.00-acre tract of land described in a deed to Cornerstone Community Church of Rockwall, Inc., recorded in Document Number 20170000001154 of said Official Public Records;

**THENCE** North 69°42'12" West, with the dividing line of said 34.4-acre tract and said 6.00-acre tract, a distance of 14.21 feet to a 1/2-inch iron rebar with cap stamped "RPLS 6484" set;

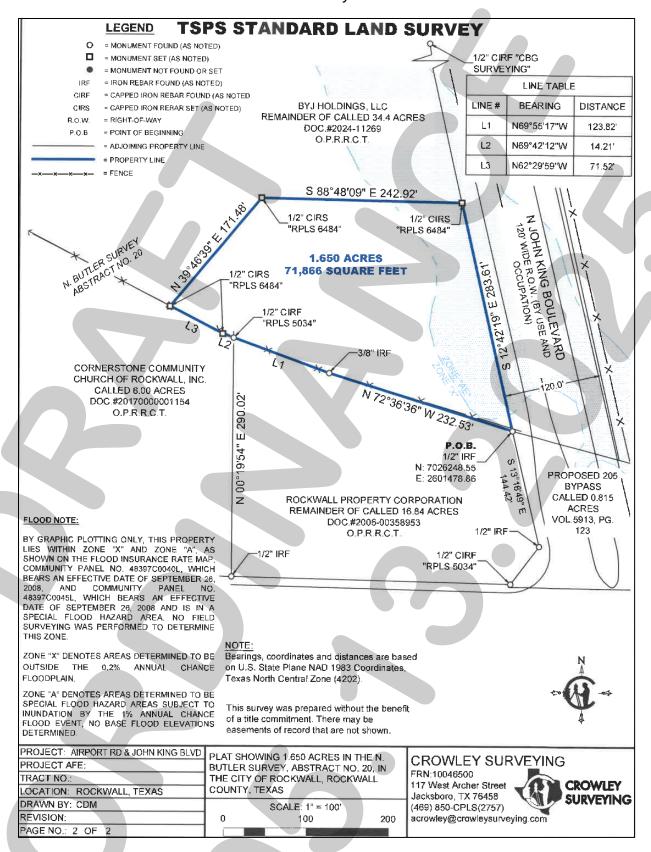
**THENCE** North 62°29'59" West, continuing with said dividing line, a distance of 71.52 feet to a 1/2-inch iron rebar with cap stamped "RPLS 6484" set;


**THENCE** North 39°46'39" East, departing said dividing line, a distance of 171.48 feet to a 1/2-inch iron rebar with cap stamped "RPLS 6484" set;

**THENCE** South 88°48'09" East, a distance of 242.92 feet to a 1/2-inch iron rebar with cap stamped "RPLS 6484" set in the occupied west right-of-way line of said N John King Boulevard

**THENCE** South 12°42'19" East, with said west right-of-way line, a distance of 283.61 feet to the **POINT OF BEGINNING**, containing 1.650 acres or 71,866 square feet, more or less

## Exhibit 'B' Survey





TO: Planning and Zoning Commission

DATE: May 13, 2025
APPLICANT: Jerret R. Smith

CASE NUMBER: Z2025-022; Specific Use Permit (SUP) for a Residential Infill at 704 S. Alamo Road

#### **SUMMARY**

Hold a public hearing to discuss and consider a request by Jerret R. Smith for the approval of a <u>Specific Use Permit (SUP)</u> for Residential Infill in an Established Subdivision on a 0.1960-acre parcel of land identified as Lot 2, Block A, Highridge Addition, City of Rockwall, Rockwall County, Texas, zoned Single-Family 10 (SF-10) District, and addressed as 704 S. Alamo Road, and take any action necessary.

#### **BACKGROUND**

The subject property was annexed into the City of Rockwall on June 20, 1959 by *Ordinance No. 59-02* [Case No. A1959-002]. According to the January 3, 1972 Historic Zoning Maps, the subject property was zoned Single-Family 2 (SF-2) District. Sometime between January 3, 1972 and May 16, 1983, the subject property was rezoned to Single-Family 10 (SF-10) District, and has remained zoned Single-Family 10 (SF-10) District since this change. The subject property has remained vacant since its annexation. On December 10, 2024, the Planning and Zoning Commission approved a motion to recommend approval of the Specific Use Permit (SUP) by a vote of 6-0; however, on December 16, 2024, the City Council approved a motion to deny the Specific Use Permit (SUP) by a vote of 6-0. The stated reason for the denial was due to the applicant not being present at the meeting. On March 25, 2025, the Planning and Zoning Commission approved a motion by a vote of 7-0, permitting the applicant to resubmit the original request prior to the standard one (1) year waiting period.

#### **PURPOSE**

The applicant -- Jerret R. Smith -- is requesting the approval of a <u>Specific Use Permit (SUP)</u> for the purpose of constructing a single-family home on the subject property in accordance with Subsection 02.03(B)(11), Residential Infill in or Adjacent to an Established Subdivision, of Article 04, Permissible Uses, of the Unified Development Code (UDC).

#### ADJACENT LAND USES AND ACCESS

The subject property is addressed as 704 S. Alamo Road. The land uses adjacent to the subject property are as follows:

North:

Directly north of the subject property is a vacant parcel of land (i.e. Lot 1, Block A, Highridge Estates Addition) zoned Single-Family 10 (SF-10) District. Beyond this is W. Boydstun Avenue, which is identified as a Minor Collector on the City's Master Thoroughfare Plan contained in the OURHometown Vision 2040 Comprehensive Plan. North of this is First Baptist Church of Rockwall (i.e. Lot 1, Block A, First Baptist Church Addition Phase 3) which is situated on a 9.43-acre tract of land and is zoned both Single-Family 10 (SF-10) District and General Retail (GR) District.

South:

Directly south of the subject property are six (6) parcels of land (*i.e.* 706, 710, 804, 806, 808, & 810 S. Alamo Road) developed with single-family homes that are within the Highridge Estates Subdivision. Beyond this is the Spong Subdivision, which consists of five (5) lots developed with single-family homes. All of these parcels are zoned Single-Family 10 (SF-10) District. South of this is Glenn Avenue, which is identified as a R2U (*i.e.* residential, two [2] lane, undivided roadway) on the City's Master Thoroughfare Plan contained in the OURHometown Vision 2040 Comprehensive Plan.

<u>East</u>:

Directly east of the subject property is S. Alamo Road, which is identified as a R2U (*i.e. residential, two* [2] lane, undivided roadway) on the City's Master Thoroughfare Plan contained in the OURHometown Vision 2040 Comprehensive Plan. East of this is the Amachris Subdivision, which consists of seven (7) lots developed with single-family homes and is zoned Planned Development District 12 (PD-12). Beyond this is a 1.9192-acre parcel of land (*i.e. Lot 2, Block 1, Goliad Place Addition*), which consists of the First Baptist Church Student Ministry and is zoned General Retail (GR) District.

West:

Directly west of the subject property are six (6) parcels of land (*i.e.* 703, 705, 707, 711, 713, & 715 Forest Trace) developed with single-family homes and one (1) vacant parcel of land (*i.e.* 709 Forest Trace). Beyond this is Forest Trace, which is identified as a R2U (*i.e.* residential, two [2] lane, undivided roadway) on the City's Master Thoroughfare Plan contained in the OURHometown Vision 2040 Comprehensive Plan. West of this is the remainder of the Highridge Estates Subdivision, which consists of 99 lots and is zoned Single-Family District 10 (SF-10) District.

#### CHARACTERISTICS OF THE REQUEST AND CONFORMANCE TO THE CITY'S CODES

Article 13, *Definitions*, of the Unified Development Code (UDC) defines *Residential Infill in or Adjacent to an Established Subdivision* as "(t)he new development of a single-family home or duplex on an existing vacant or undeveloped parcel of land or the redevelopment of a developed parcel of land for a new single-family home or duplex within an established subdivision that is mostly or entirely built-out." An *established subdivision* is further defined in Subsection 02.03(B) (11) of Article 04, *Permissible Uses*, of the UDC as "...a subdivision that consists of five (5) or more lots, that is 90.00% developed, and that has been in existence for more than ten (10) years." In this case, the subject property is situated within the Highridge Subdivision, which is 98.00% developed, consists of 97 residential lots, and has been in existence since June 1, 1972. The *Permissible Use Charts* contained in Article 04, *Permissible Uses*, of the UDC, requires a Specific Use Permit (SUP) for *Residential Infill in or Adjacent to an Established Subdivision* in all single-family zoning districts, the Two-Family (2F) District, the Downtown (DT) District, and the Residential-Office (RO) District. This property, being within an established subdivision, requires a Specific Use Permit (SUP).

In addition, Subsection 02.03(B)(11) of Article 04, *Permissible Uses*, of the UDC states that, "...the Planning and Zoning Commission and City Council shall consider the proposed size, location, and architecture of the home compared to the existing housing ... [and] (a)ll housing proposed under this section [i.e. Residential Infill in or Adjacent to an Established Subdivision] shall be constructed to be architecturally and visually similar or complimentary to the existing housing ..." The following is a summary of observations concerning the housing along Forest Trace and S. Alamo Road compared to the house proposed by the applicant:

Housing Design and Characteristics	Existing Housing on S. Alamo Road and in Close Proximity to the Subject Property	Proposed Housing
Building Height	One (1) and Two (2) Story	Two (2) Story
Building Orientation	The homes along S. Alamo face onto S. Alamo Road.	The front elevation of the home will face S. Alamo Road.
Year Built	1978- 2015	N/A
Building SF on Property	2,126 SF – 4,957 SF	5,059 SF
Building Architecture	Single Family Homes and Four (4) Vacant Lots	Comparable Architecture to the surrounding Single-Family Homes
Building Setbacks:		,
Front	20-Feet	25-Feet
Side	6-Feet	6-Feet
Rear	10-Feet	X>10-Feet
<b>Building Materials</b>	Brick, Siding, Stone and Stucco	Board and Batten Siding
Paint and Color	Brown, Red, White, Orange	N/A
Roofs	Composite Shingles	Board and Batten
Driveways/Garages	Driveways all front the same street the single-family home faces. Homes consist of rear entry garages or no garages.	The proposed home will incorporate a j-swing garage.

Staff should note that the proposed single-family home meets all of the density and dimensional requirements for the Single Family 10 (SF-10) District as stipulated by the Unified Development Code (UDC). For the purpose of comparing the proposed home to the existing single-family housing located adjacent to or in the vicinity of the subject property, staff has provided photos of the properties along S. Alamo Road and Forest Trace and also provided the proposed building elevations in the attached packet. The approval of this request is a discretionary decision for the City Council pending a recommendation from the Planning and Zoning Commission and a finding that the proposed house will not have a negative impact on the existing subdivision.

#### **NOTIFICATIONS**

On April 18, 2025, staff mailed 66 notices to property owners and occupants within 500-feet of the subject property. Staff also notified the Stonebridge Meadows, Bent Creek Condos, and Highridge Estates Homeowners Associations (HOAs), which are the only HOAs within 1,500-feet of the subject property participating in the Neighborhood Notification Program. Additionally, staff posted a sign on the subject property, and advertised the public hearings in the Rockwall Herald Banner as required by the Unified Development Code (UDC). At the time this report was drafted, staff had not received any notices back regarding the applicant's request.

#### **CONDITIONS OF APPROVAL**

If the Planning and Zoning Commission chooses to recommend approval of the applicant's request for a <u>Specific Use Permit</u> (<u>SUP</u>) for <u>Residential Infill in an Established Subdivision</u>, then staff would propose the following conditions of approval:

- (1) The applicant shall be responsible for maintaining compliance with the operational conditions contained in the <u>Specific</u> <u>Use Permit (SUP)</u> ordinance and which are detailed as follows:
  - (a) Development of the Subject Property shall generally conform to the Residential Plot Plan as depicted in Exhibit 'B' of the draft ordinance.
  - (b) Construction of a single-family home on the *Subject Property* shall generally conform to the *Building Elevations* depicted in *Exhibit 'C'* of the draft ordinance; and,
  - (c) Once construction of the single-family home has been completed, inspected, and accepted by the City, the Specific Use Permit (SUP) shall expire, and no further action by the property owner shall be required.
- (2) Any construction resulting from the approval of this <u>Specific Use Permit (SUP)</u> shall conform to the requirements set forth by the Unified Development Code (UDC), the International Building Code (IBC), the Rockwall Municipal Code of Ordinances, city adopted engineering and fire codes and with all other applicable regulatory requirements administered and/or enforced by the state and federal government.



### **DEVELOPMENT APPLICATION**

City of Rockwan
Planning and Zoning Department
385 S. Goliad Street
Rockwall, Texas 75087

	PLANNING & ZONING CASE NO.
	NOTE: THE LICATION IS NOT CONSIDERED ACCEPTED BY THE CITY UNTIL THE PLANNING DIRECTOR AND CITY ENGINEER HAVE SIGNED BELOW.
	DIRECTOR OF PLANNING:
ľ	CITY ENGINEER:

	,		Unite	TOUTELIT.				
PLEASE CHECK THE	APPROPRIATE BOX BELOW TO II	NDICATE THE TYPE O	F DEVELOPMENT REQ	UEST [SELECT ON	ILY ONE BOX	]:		
PLATTING APPLICATION FEES:  ☐ MASTER PLAT (\$100.00 + \$15.00 ACRE) 1  ☐ PRELIMINARY PLAT (\$200.00 + \$15.00 ACRE) 1  ☐ FINAL PLAT (\$300.00 + \$20.00 ACRE) 1  ☐ REPLAT (\$300.00 + \$20.00 ACRE) 1  ☐ AMENDING OR MINOR PLAT (\$150.00)  ☐ PLAT REINSTATEMENT REQUEST (\$100.00)  SITE PLAN APPLICATION FEES:  ☐ SITE PLAN (\$250.00 + \$20.00 ACRE) 1			☐ ZONING CHAN  ☐ SPECIFIC USE ☐ PD DEVELOP!  OTHER APPLICA ☐ TREE REMOV. ☐ VARIANCE RE  NOTES: 1: IN DETERMINING THE	ZONING APPLICATION FEES:  ☐ ZONING CHANGE (\$200.00 + \$15.00 ACRE) 1  ☐ SPECIFIC USE PERMIT (\$200.00 + \$15.00 ACRE) 1 8 2  ☐ PD DEVELOPMENT PLANS (\$200.00 + \$15.00 ACRE) 1  OTHER APPLICATION FEES: ☐ TREE REMOVAL (\$75.00) ☐ VARIANCE REQUEST/SPECIAL EXCEPTIONS (\$100.00) 2  NOTES: 1: IN DETERMINING THE FEE, PLEASE USE THE EXACT ACREAGE WHEN MULTIPLYING BY THE PER ACRE AMOUNT. FOR REQUESTS ON LESS THAN ONE ACRE, ROUND UP TO ONE (1) ACRE.				
AMENDED SITE PLAN/ELEVATIONS/LANDSCAPING PLAN (\$100.00)			2: A \$1,000.00 FEE WI	₹: A \$1,000.00 FEE WILL BE ADDED TO THE APPLICATION FEE FOR ANY REQUEST THAT INVOLVES CONSTRUCTION WITHOUT OR NOT IN COMPLIANCE TO AN APPROVED BUILDING				
PROPERTY INF	ORMATION [PLEASE PRINT]							
ADDRES	10 1 0 1 100	no						
SUBDIVISIO	A STATE OF THE STA	8st		LOT	2	BLOCK	A	
GENERAL LOCATION								
ZONING SITE F	PLAN AND PLATTING INFO	ORMATION (PLEAS	F PRINT1					
CURRENT ZONIN			CURRENT USE					
PROPOSED ZONIN	\$11.4 100 200 31 11 12 2 2 2 2 2 2 2 2 2 2 2 2 2 2 2		PROPOSED USE					
ACREAC	40 10	LOTS [CURRENT]		LOTS [F	PROPOSED]			
REGARD TO ITS	ND PLATS: BY CHECKING THIS BOX S APPROVAL PROCESS, AND FAILURE DENIAL OF YOUR CASE.							
OWNER/APPLIC	CANT/AGENT INFORMATION	ON [PLEASE PRINT/CH	ECK THE PRIMARY CONT.	ACT/ORIGINAL SIGN	IATURES ARE	REQUIRED]		
☐ OWNER	Jerret Sn	nith	☐ APPLICANT					
CONTACT PERSON	VCVV CT DIN		CONTACT PERSON					
ADDRESS	9091 Fm 2	128	ADDRESS					
CITY, STATE & ZIP	Tenell TY -	15141	CITY, STATE & ZIP					
PHONE	469-409-1	2515	PHONE					
E-MAIL	JSCG ROCKWALL		E-MAIL					
BEFORE ME, THE UND	ICATION [REQUIRED] ERSIGNED AUTHORITY, ON THIS DAY I ITION ON THIS APPLICATION TO BE TR	PERSONALLY APPEAREI	Jerret 8	moth	[OWNER]	THE UNDERS	SIGNED, WHO	
\$		OF THIS APPLICATION, HA HIS APPLICATION, I AGRE E PUBLIC. THE CITY IS	S BEEN PAID TO THE CITY OF TE THAT THE CITY OF ROC ALSO AUTHORIZED AND	OF ROCKWALL ON TH KWALL (I.E. "CITY") IS PERMITTED TO REP	IIS THE S AUTHORIZED .	AND PERMITTE	DAY OF ED TO PROVIDE INFORMATION	
GIVEN UNDER MY HAND AND SEAL OF OFFICE ON THIS THE 12 DAY OF COMM. Expires 08-28-2028						of Texas 28-2028		
	OWNER'S SIGNATURE	July		The or	Militia Note	ary ID 12910	)5582	
NOTARY PUBLIC IN AN	ID FOR THE STATE OF TEXAS	mous su	UNL.	MY COMMIS	SION EXPIRES	8.2	9.28	





# City of Rockwall Planning & Zoning Department 385 S. Goliad Street

Rockwall, Texas 75087 (P): (972) 771-7745 (W): www.rockwall.com

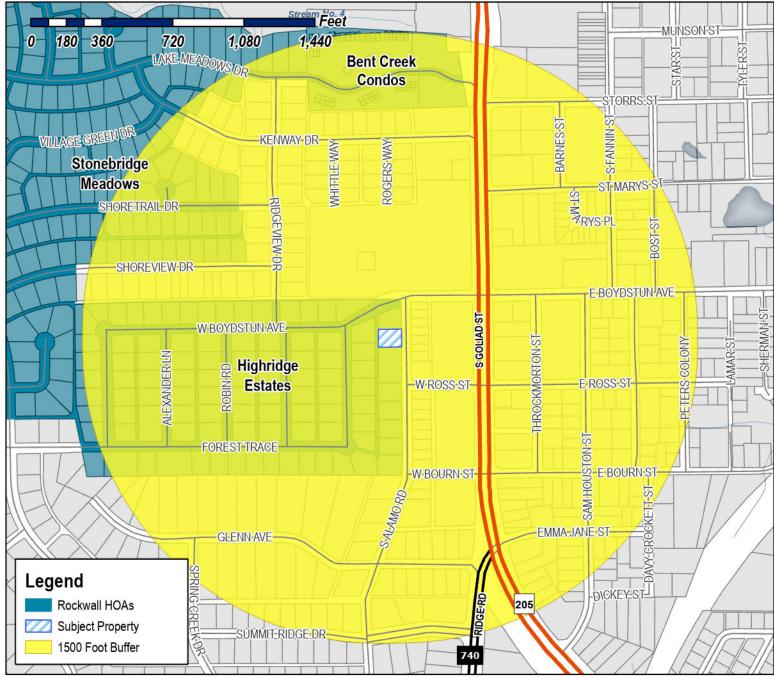
The City of Rockwall GIS maps are continually under development and therefore subject to change without notice. While we endeavor to provide timely and accurate information, we make no guarantees. The City of Rockwall makes no warranty, express or implied, including warranties of merchantability and fitness for a particular purpose. Use of the information is the sole responsibility of the user.





The City of Rockwall GIS maps are continually under development and therefore subject to change without notice. While we endeavor to provide timely and accurate information, we make no guarantees. The City of Rockwall makes no warranty, express or implied, including warranties of merchantability and fitness for a particular purpose. Use of the information is the sole responsibility of the user.





**Case Number**: Z2025-022

Case Name: SUP For Residential Infill

Case Type: Zoning

**Zoning**: Single-Family 10 (SF-10) District

Case Address: 704 S. Alamo Road

Date Saved: 4/17/2025

For Questions on this Case Call (972) 771-7745



From: Zavala, Melanie

Cc: Miller, Ryan; Lee, Henry; Ross, Bethany; Guevara, Angelica

Subject: Neighborhood Notification Program [Z2025-022]

Date: Wednesday, April 23, 2025 3:19:35 PM

Attachments: Public Notice (04.21.2025).pdf

HOA Map (04.17.2025).pdf

#### HOA/Neighborhood Association Representative:

Per your participation in the Neighborhood Notification Program, you are receiving this notice to inform your organization that a zoning case has been filed with the City of Rockwall that is located within 1,500-feet of the boundaries of your neighborhood. As the contact listed for your organization, you are encouraged to share this information with the residents of your subdivision. Please find the attached map detailing the property requesting to be rezoned in relation to your subdivision boundaries. Additionally, below is the summary of the zoning case that will be published in the Rockwall Herald Banner on Friday, April 25, 2025. The Planning and Zoning Commission will hold a public hearing on Tuesday, May 13, 2025 at 6:00 PM, and the City Council will hold a public hearing on Monday, May 19, 2025 at 6:00 PM. Both hearings will take place at 6:00 PM at City Hall, 385 S. Goliad, Rockwall, TX 75087.

All interested parties are encouraged to submit public comments via email to <a href="Planning@rockwall.com">Planning@rockwall.com</a> at least 30 minutes in advance of the meeting. Please include your name, address, and the case number your comments are referring to. These comments will be read into the record during each of the public hearings. Additional information on all current development cases can be found on the City's website: <a href="https://sites.google.com/site/rockwallplanning/development/development-cases.">https://sites.google.com/site/rockwallplanning/development/development-cases.</a>

Z2025-022: SUP for a Residential Infill

Hold a public hearing to discuss and consider a request by Jerret R. Smith for the approval of a <u>Specific Use Permit (SUP)</u> for Residential Infill in an Established Subdivision on a 0.1960-acre parcel of land identified as Lot 2, Block A, Highridge Addition, City of Rockwall, Rockwall County, Texas, zoned Single-Family 10 (SF-10) District, and addressed as 704 S. Alamo Road, and take any action necessary.

Thank you,

Melanie Zavala

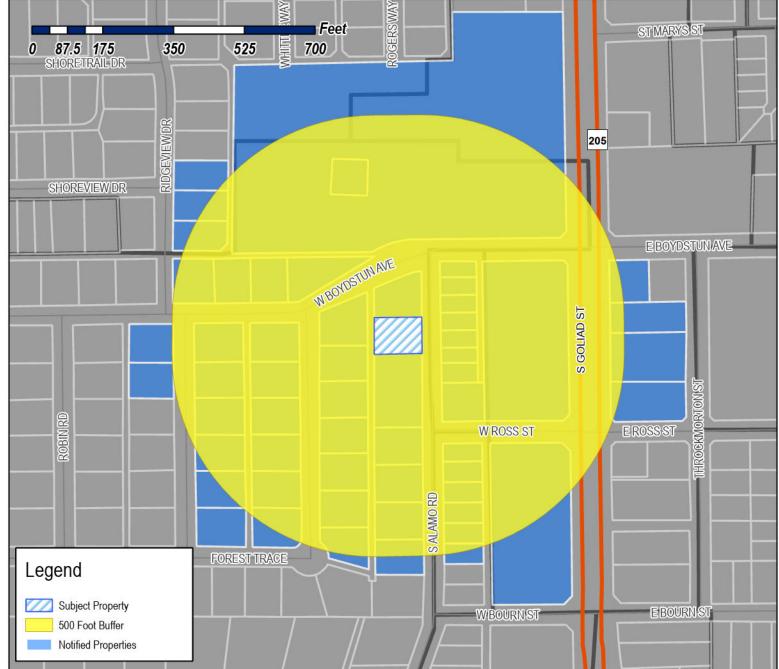
Planning & Zoning Coordinator | Planning Dept. | City of Rockwall 385 S. Goliad Street | Rockwall, TX 75087 | Planning & Zoning Rockwall

972-771-7745 Ext. 6568



The City of Rockwall GIS maps are continually under development and therefore subject to change without notice. While we endeavor to provide timely and accurate information, we make no guarantees. The City of Rockwall makes no warranty, express or implied, including warranties of merchantability and fitness for a particular purpose. Use of the information is the sole responsibility of the user.





Case Number: Z2025-022

Case Name: SUP For Residential Infill

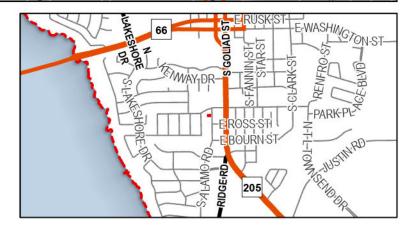
Case Type: Zoning

**Zoning:** Single-Family 10 (SF-10) District

Case Address: 704 S. Alamo Road

Date Saved: 4/17/2025

For Questions on this Case Call: (972) 771-7745



Property Owner and/or Resident of the City of Rockwall:

You are hereby notified that the City of Rockwall Planning and Zoning Commission and City Council will consider the following application:

#### Z2025-022: Specific Use Permit (SUP) for a Residential Infill at 704 S. Alamo Road

Hold a public hearing to discuss and consider a request by Jerret R. Smith for the approval of a Specific Use Permit (SUP) for Residential Infill in an Established Subdivision on a 0.1960-acre parcel of land identified as Lot 2, Block A, Highridge Addition, City of Rockwall, Rockwall County, Texas, zoned Single-Family 10 (SF-10) District, and addressed as 704 S. Alamo Road, and take any action necessary.

For the purpose of considering the effects of such a request, the Planning and Zoning Commission will hold a public hearing on Tuesday, May 13, 2025 at 6:00 PM, and the City Council will hold a public hearing on Monday, May 19, 2025 2025 at 6:00 PM. These hearings will be held in the City Council Chambers at City Hall, 385 S. Goliad Street.

As an interested property owner, you are invited to attend these meetings. If you prefer to express your thoughts in writing please return the form to:

#### Angelica Guevara

Rockwall Planning and Zoning Dept. 385 S. Goliad Street Rockwall, TX 75087

You may also email your comments to the Planning Department at planning@rockwall.com. If you choose to email the Planning Department please include your name and address for identification purposes.

Your comments must be received by Monday, May 19, 2025 at 4:00 PM to ensure they are included in the information provided to the City Council.

Sincerely,

Ryan Miller, AICP

Director of Planning & Zoning





	MORE INFORMATION ON THIS CASE CAN BE FOUND AT: https://sites.google.com/site/rockwaiiplanning/development/development-cases
1	PLEASE RETURN THE BELOW FORM — • — • — • — • — • — • — • — • — • —
Case No. Z	2025-022: Specific Use Permit (SUP) for a Residential Infill at 704 S. Alamo Road
Please pla	ce a check mark on the appropriate line below:
☐ I am in t	favor of the request for the reasons listed below.
☐ I am op	posed to the request for the reasons listed below.
Name:	
Address:	

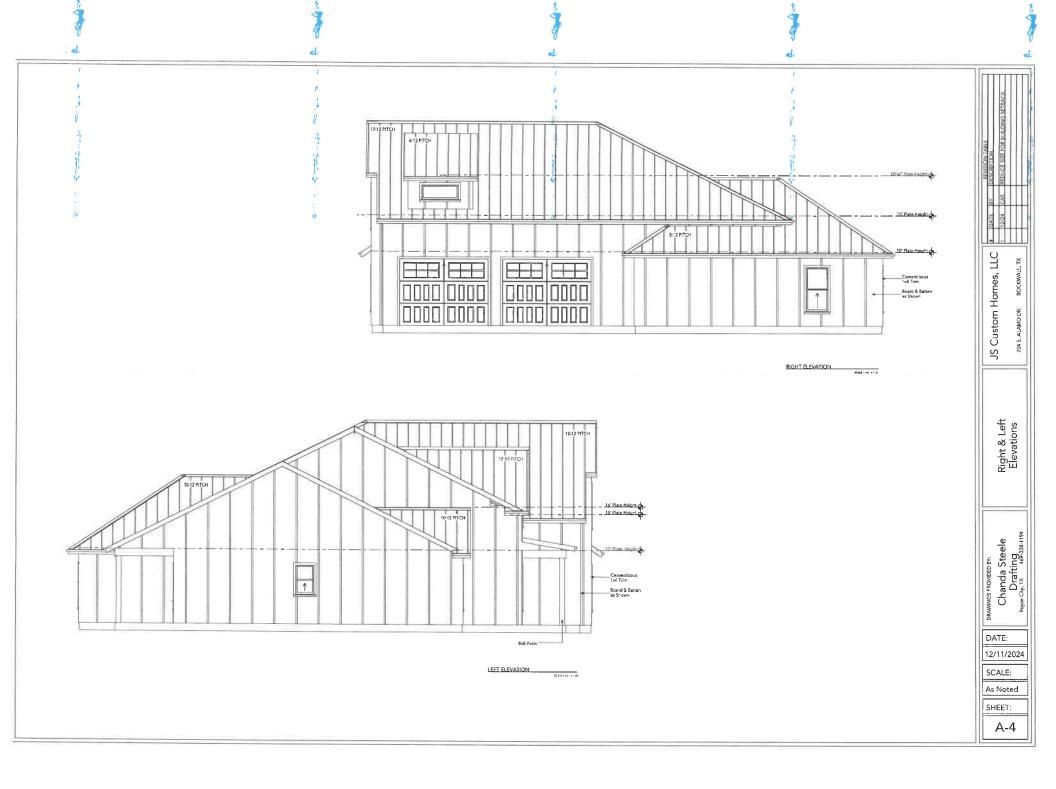
Tex. Loc. Gov. Code, Sec. 211.006 (d) If a proposed change to a regulation or boundary is protested in accordance with this subsection, the proposed change must receive, in order to take effect, the affirmative vote of at least three-fourths of all members of the governing body. The protest must be written and signed by the owners of at least 20 percent of either: (1) the area of the lots or land covered by the proposed change; or (2) the area of the lots or land immediately adjoining the area covered by the proposed change and extending 200 feet from that area.

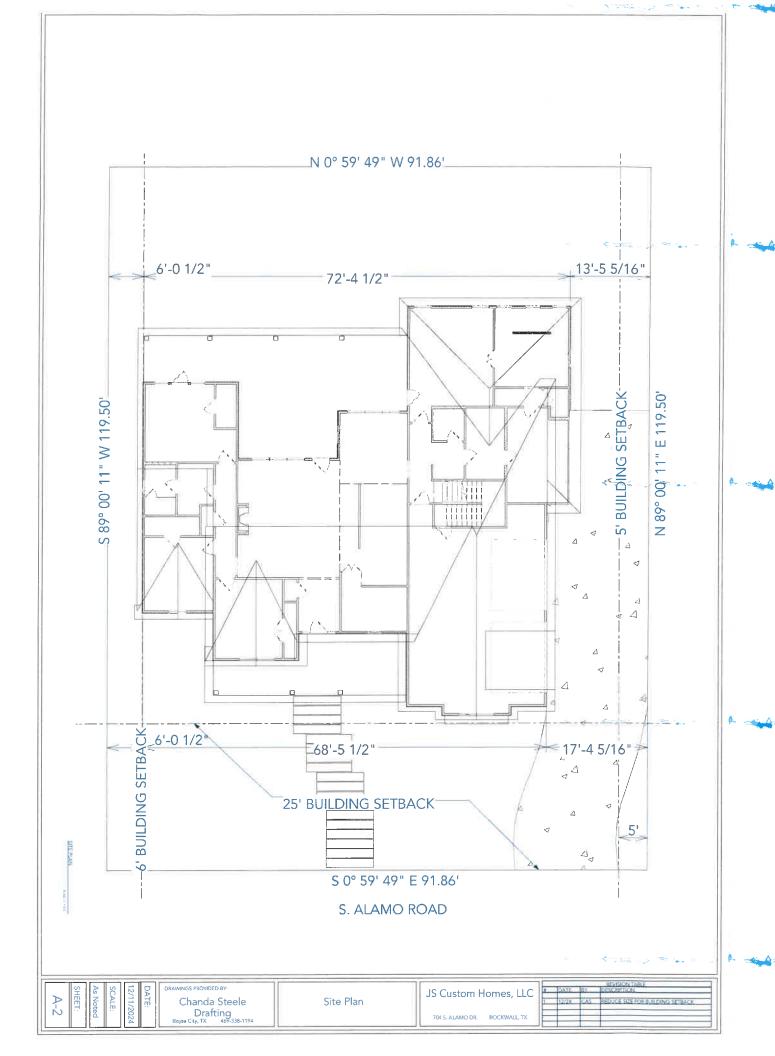
PLEASE SEE LOCATION MAP OF SUBJECT PROPERTY ON THE BACK OF THIS NOTICE

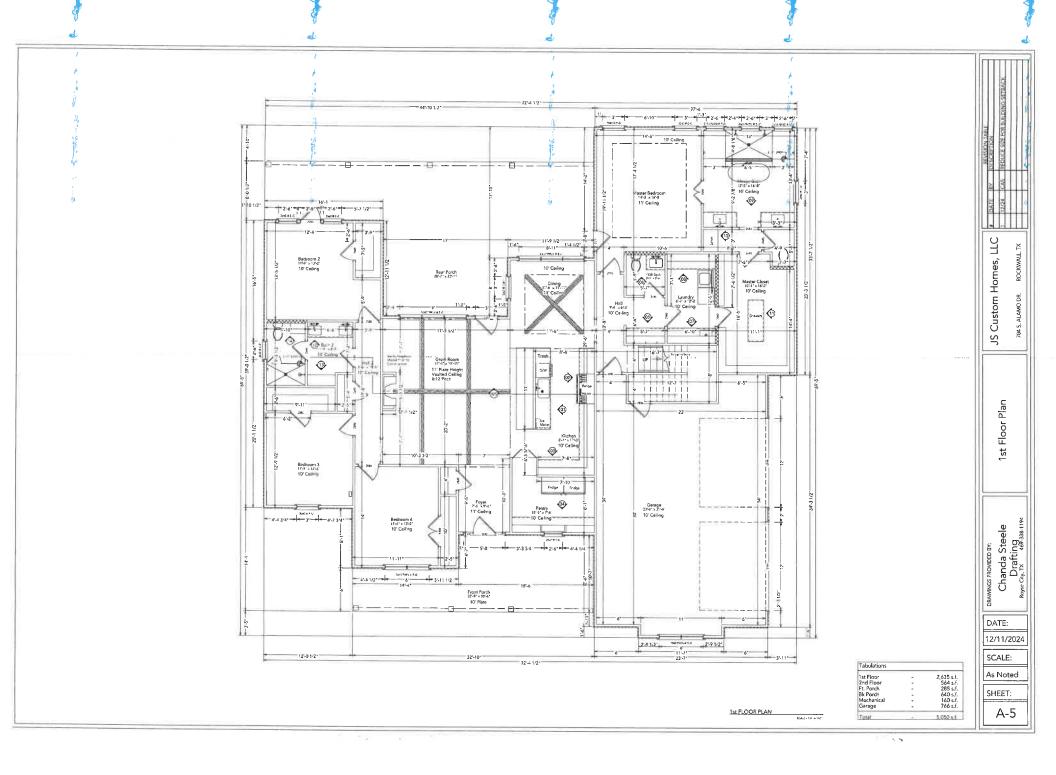


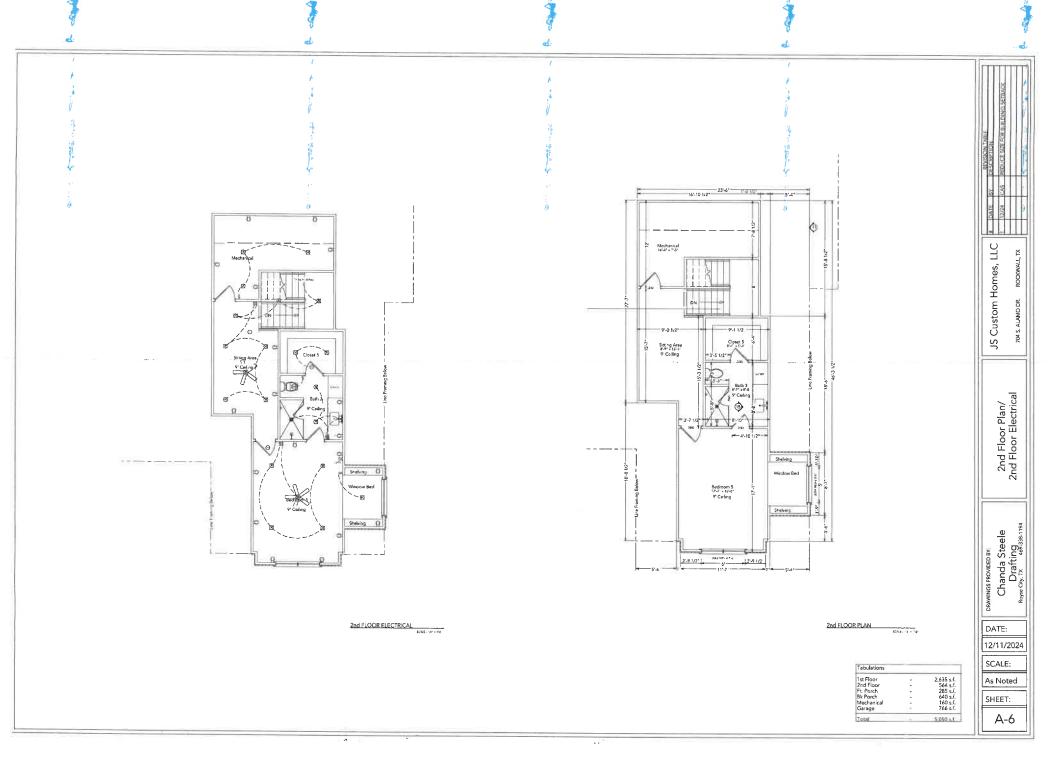
ROCKWALL, TX

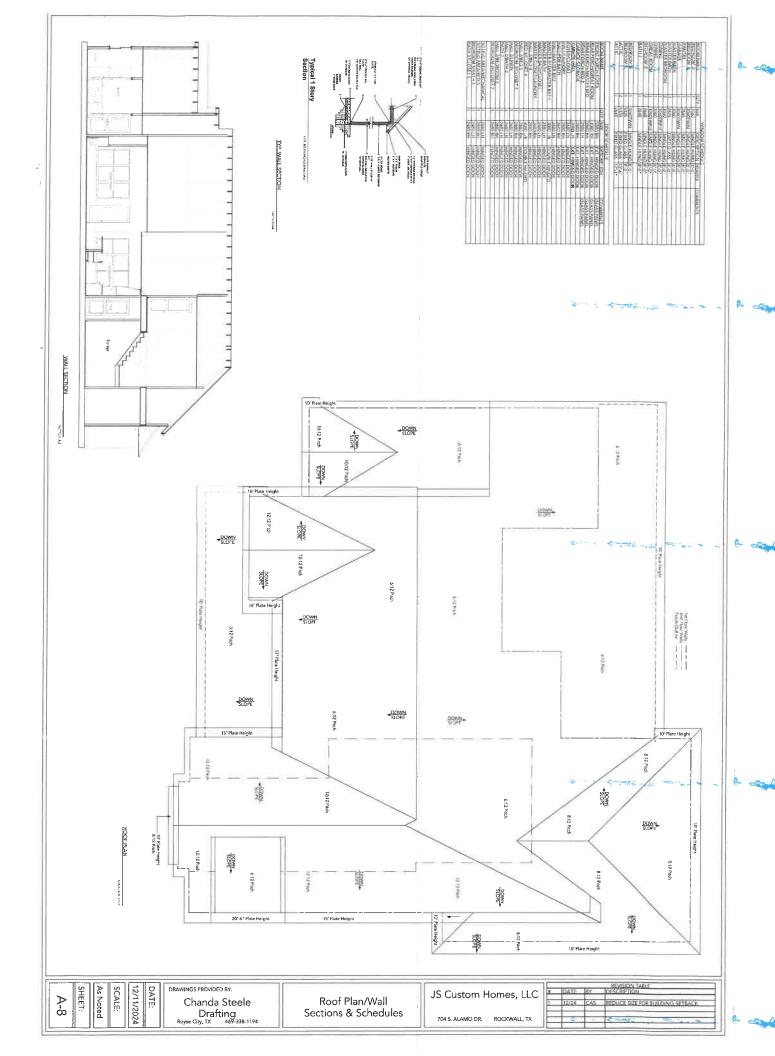
SHEET: A-3













HOUSING ANALYSIS FOR CASE NO. **Z2025-022** 

#### PLANNING AND ZONING DEPARTMENT

385 S. GOLIAD STREET • ROCKWALL, TX 75087

PHONE: (972) 771-7745 • EMAIL: PLANNING@ROCKWALL.COM


#### ADJACENT HOUSING ATTRIBUTES

HOUSING TYPE	YEAR BUILT	HOUSE SF	ACCESSORYBUILDING	EXTERIOR MATERIALS
701 S. Alamo Road Single-Family Home		2,467	N/A	Brick
Vacant	N/A	N/A	N/A	N/A
Single-Family Home	1983	2,467	N/A	Brick
Vacant	N/A	N/A	N/A	N/A
Single-Family Home	1983	2,224	N/A	Brick
Single-Family Home	1981	4,374	N/A	Brick and Siding
Single-Family Home	1982	2,126	N/A	Brick and Siding
Single-Family Home	1981	4,957	N/A	Brick and Stucco
Vacant	N/A	N/A	N/A	N/A
Single-Family Home	2007	3,745	N/A	Brick
Single-Family Home	2015	3,814	N/A	Brick
Single-Family Home	1978	4,730	N/A	Brick
Single-Family Home	2003	4,085	N/A	Brick and Stone
Single-Family Home	1976	3,346	90	Brick, Stone, & Siding
Vacant	N/A	N/A	N/A	N/A
Single-Family Home	1985	3,540	N/A	Brick
	Single-Family Home Vacant Single-Family Home Vacant Single-Family Home Single-Family Home Single-Family Home Vacant Single-Family Home Vacant Single-Family Home Single-Family Home Single-Family Home Single-Family Home Single-Family Home Single-Family Home Vacant	Single-Family Home 1983  Vacant N/A  Single-Family Home 1983  Vacant N/A  Single-Family Home 1983  Single-Family Home 1981  Single-Family Home 1982  Single-Family Home 1981  Vacant N/A  Single-Family Home 2007  Single-Family Home 2015  Single-Family Home 1978  Single-Family Home 2003  Single-Family Home 1976  Vacant N/A	Single-Family Home         1983         2,467           Vacant         N/A         N/A           Single-Family Home         1983         2,467           Vacant         N/A         N/A           Single-Family Home         1983         2,224           Single-Family Home         1981         4,374           Single-Family Home         1982         2,126           Single-Family Home         1981         4,957           Vacant         N/A         N/A           Single-Family Home         2007         3,745           Single-Family Home         2015         3,814           Single-Family Home         1978         4,730           Single-Family Home         2003         4,085           Single-Family Home         1976         3,346           Vacant         N/A         N/A	Single-Family Home         1983         2,467         N/A           Vacant         N/A         N/A         N/A           Single-Family Home         1983         2,467         N/A           Vacant         N/A         N/A         N/A           Single-Family Home         1983         2,224         N/A           Single-Family Home         1981         4,374         N/A           Single-Family Home         1982         2,126         N/A           Single-Family Home         1981         4,957         N/A           Vacant         N/A         N/A         N/A           Single-Family Home         2007         3,745         N/A           Single-Family Home         2015         3,814         N/A           Single-Family Home         1978         4,730         N/A           Single-Family Home         2003         4,085         N/A           Single-Family Home         1976         3,346         90           Vacant         N/A         N/A         N/A

AVERAGES: 1989 3,583 90



HOUSING ANALYSIS FOR CASE NO. Z2025-022




701 S. Alamo Road



702 S. Alamo Road



HOUSING ANALYSIS FOR CASE NO. Z2025-022



703 S. Alamo Road



704 S. Alamo



HOUSING ANALYSIS FOR CASE NO. Z2025-022



705 S. Alamo Road



706 S. Alamo Road



HOUSING ANALYSIS FOR CASE NO. Z2025-022




707 S. Alamo Road



710 S. Alamo Road



HOUSING ANALYSIS FOR CASE NO. Z2025-022



804 S. Alamo Road



806 S. Alamo Road



HOUSING ANALYSIS FOR CASE NO. Z2025-022



808 S. Alamo Road



703 Forest Trace



HOUSING ANALYSIS FOR CASE NO. Z2025-022



705 Forest Trace



707 Forest Trace



HOUSING ANALYSIS FOR CASE NO. <u>Z2025-022</u>



709 Forest Trace



711 Forest Trace

### ORDINANCE NO. 25-XX

### SPECIFIC USE PERMIT NO. <u>S-3XX</u>

AN ORDINANCE OF THE CITY COUNCIL OF THE CITY OF ROCKWALL, TEXAS. **AMENDING** THE UNIFIED DEVELOPMENT CODE (UDC) [ORDINANCE NO. 20-02] OF THE CITY OF ROCKWALL, ROCKWALL COUNTY, TEXAS, AS PREVIOUSLY AMENDED, SO AS TO GRANT A SPECIFIC USE PERMIT (SUP) FOR RESIDENTIAL INFILL IN AN ESTABLISHED SUBDIVISION TO ALLOW FOR THE CONSTRUCTION OF A SINGLE-FAMILY HOME ON A 0.1960-ACRE PARCEL OF LAND. IDENTIFIED AS LOT 2, BLOCK A, HIGHRIDGE ADDITION, CITY OF ROCKWALL, ROCKWALL COUNTY, TEXAS; AND MORE SPECIFICALLY DESCRIBED AND DEPICTED IN EXHIBIT 'A' OF THIS ORDINANCE; PROVIDING FOR SPECIAL CONDITIONS; PROVIDING FOR A PENALTY OF FINE NOT TO EXCEED THE SUM OF TWO THOUSAND DOLLARS (\$2,000.00) FOR EACH OFFENSE; PROVIDING FOR A SEVERABILITY CLAUSE: PROVIDING FOR A REPEALER CLAUSE; PROVIDING FOR AN EFFECTIVE DATE.

**WHEREAS**, the City has received a request by Jerret R.Smith for the approval of a <u>Specific Use Permit (SUP)</u> for Residential Infill in an Established Subdivision for the purpose of constructing a single-family home on a 0.1960-acre parcel of land identified as Lot 2, Block A, Highridge Addition, City of Rockwall, Rockwall County, Texas, zoned Single-Family 10 (SF-10) District, addressed as 704 S. Alamo Road, and being more specifically described and depicted in *Exhibit 'A'* of this ordinance, which herein after shall be referred to as the *Subject Property* and incorporated by reference herein; and

WHEREAS, the Planning and Zoning Commission of the City of Rockwall and the governing body of the City of Rockwall, in compliance with the laws of the State of Texas and the ordinances of the City of Rockwall, have given the requisite notices by publication and otherwise, and have held public hearings and afforded a full and fair hearing to all property owners generally, and to all persons interested in and situated in the affected area and in the vicinity thereof, the governing body in the exercise of its legislative discretion has concluded that and the Unified Development Code (UDC) [Ordinance No. 20-02] of the City of Rockwall should be amended as follows:

NOW, THEREFORE, BE IT ORDAINED by the City Council of the City of Rockwall, Texas;

**SECTION 1.** That the Unified Development Code (UDC) [Ordinance No. 20-02] of the City of Rockwall, as heretofore amended, be and the same is hereby amended so as to grant a Specific Use Permit (SUP) for Residential Infill in an Established Subdivision to allow for the construction of a single-family home in an established subdivision in accordance with Article 04, Permissible Uses, of the Unified Development Code (UDC) [Ordinance No. 20-02] on the Subject Property; and,

**SECTION 2.** That the Specific Use Permit (SUP) shall be subject to the requirements set forth in Subsection 03.01, *General Residential District Standards*, and Subsection 03.07, *Single-Family 10 (SF-10) District*, of Article 05, *District Development Standards*, of the Unified Development

Code (UDC) [Ordinance No. 20-02] -- as heretofore amended and may be amended in the future -- and with the following conditions:

#### 2.1 OPERATIONAL CONDITIONS

The following conditions pertain to the construction of a single-family home on the *Subject Property* and conformance to these operational conditions are required:

- 1) The development of the *Subject Property* shall generally conform to the <u>Residential Plot Plan</u> as depicted in *Exhibit 'B'* of this ordinance.
- 2) The construction of a single-family home on the *Subject Property* shall generally conform to the *Building Elevations* depicted in *Exhibit 'C'* of this ordinance;
- 3) Once construction of the single-family home has been completed, inspected, and accepted by the City of Rockwall, this Specific Use Permit (SUP) shall expire, and no further action by the property owner shall be required.

#### 2.2 COMPLIANCE

Approval of this ordinance in accordance with Subsection 02.02, *Specific Use Permits (SUP)* of Article 11, *Development Applications and Review Procedures*, of the Unified Development Code (UDC) will require the *Subject Property* to comply with the following:

1) Upon obtaining a *Building Permit*, should the contractor operating under the guidelines of this ordinance fail to meet the minimum operational requirements set forth herein and outlined in the Unified Development Code (UDC), the City may (*after proper notice*) initiate proceedings to revoke the Specific Use Permit (SUP) in accordance with Subsection 02.02(F), *Revocation*, of Article 11, *Development Applications and Revision Procedures*, of the Unified Development Code (UDC) [*Ordinance No. 20-02*].

**SECTION 3.** That the official zoning map of the City be corrected to reflect the changes in zoning described herein.

**SECTION 4.** That all ordinances of the City of Rockwall in conflict with the provisions of this ordinance be, and the same are hereby repealed to the extent of that conflict.

**SECTION 5.** Any person, firm, or corporation violating any of the provisions of this ordinance shall be deemed guilty of a misdemeanor and upon conviction shall be punished by a penalty of fine not to exceed the sum of *TWO THOUSAND DOLLARS* (\$2,000.00) for each offence and each and every day such offense shall continue shall be deemed to constitute a separate offense.

**SECTION 6.** If any section or provision of this ordinance or the application of that section or provision to any person, firm, corporation, situation or circumstance is for any reason judged invalid, the adjudication shall not affect any other section or provision of this ordinance or the application of any other section or provision to any other person, firm, corporation, situation or circumstance, and the City Council declares that it would have adopted the valid portions and applications of the ordinance without the invalid parts and to this end the provisions of this ordinance shall remain in full force and effect.

**SECTION 7.** That this ordinance shall take effect immediately from and after its passage.

# PASSED AND APPROVED BY THE CITY COUNCIL OF THE CITY OF ROCKWALL, TEXAS, THIS THE $2^{\rm ND}$ DAY OF JUNE, 2025.

	Tim McCallum, Mayor
ATTEST:	
Kristy Teague, City Secretary	
APPROVED AS TO FORM:	
Frank J. Garza, City Attorney	

1<sup>st</sup> Reading: *May 19, 2025* 

2<sup>nd</sup> Reading: *June 2, 2025* 

# Exhibit 'A': Location Map

Address: 704 S. Alamo Road

Legal Description: Lot 2, Block A, Highridge Addition



**Exhibit 'B':**Residential Plot Plan

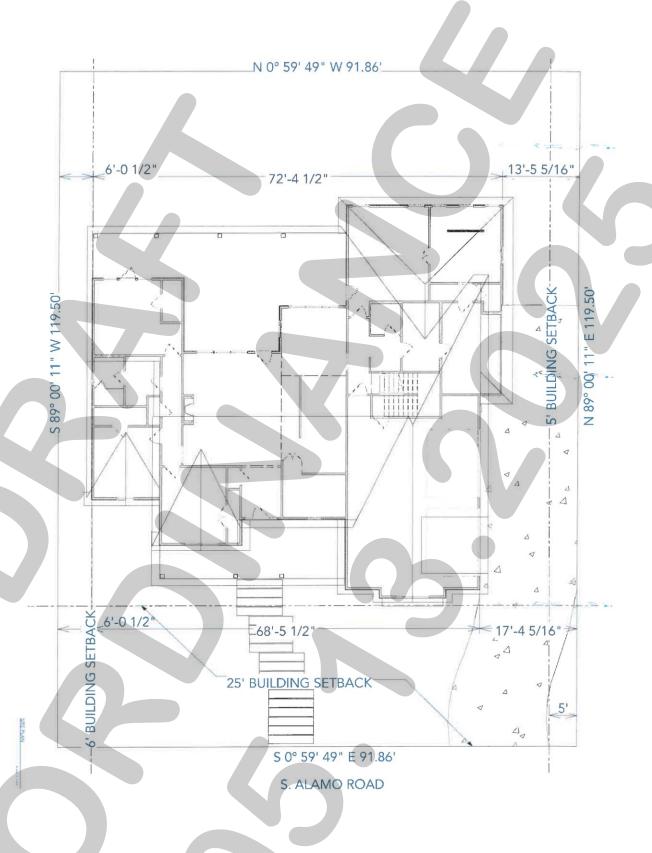




Exhibit 'C':
Building Elevations



Exhibit 'C':
Building Elevations





**TO:** Planning and Zoning Commission

**DATE:** May 13, 2025

APPLICANT: Drew Donosky; Claymoore Engineering

CASE NUMBER: SP2025-011; Site Plan for 2301 SH-276

NOTE: Updates from the April 29, 2025 P&Z Work Session Meeting shown in RED.

#### SUMMARY

Discuss and consider a request by Drew Donosky of Claymoore Engineering for the approval of a <u>Site Plan</u> for the expansion of an existing *Mini-Warehouse Facility* on a 5.00-acre tract of land identified as Tract 2-6 of the J. A. Ramsey Survey, Abstract No. 186, City of Rockwall, Rockwall County, Texas, zoned Planned Development District 46 (PD-46) [*Ordinance No. 25-12*] for Commercial (C) District land uses, situated within the SH-276 Overlay (SH-276 OV) District, addressed as 2301 SH-276, and take any action necessary.

#### **BACKGROUND**

According to the Rockwall County Appraisal District (RCAD) the existing *Mini-Warehouse Facility* was constructed in 1997, prior to the date of annexation. The subject property was annexed by the City Council on July 21, 1997 by *Ordinance No.* 97-14 [Case No. A1997-001]. At the time of annexation, the subject property was zoned Agricultural (AG) District. On March 1, 1999, the City Council approved a zoning change [Ordinance No. 99-05] from Agricultural (AG) District to Planned Development District 46 (PD-46) for Commercial (C) District land uses, with *Mini-Warehouse* being permitted *by-right* on the subject property. Following this zoning change, the Planned Development District 46 (PD-46) zoning ordinance was amended twice [Ordinance No. 21-32 & 25-12]; however, these amendments did not change the requirements for the subject property.

#### **PURPOSE**

On March 14, 2025, the applicant -- *Drew Donosky of Claymoore Engineering* -- submitted an application requesting the approval of a <u>Site Plan</u> for the purpose of allowing the expansion of an existing *Mini-Warehouse Facility* on the subject property.

#### ADJACENT LAND USES AND ACCESS

The subject property is addressed as 2301 SH-276. The land uses adjacent to the subject property are as follows:

North:

Directly north of the subject property is Springer Road, which is identified as a M4D (*i.e. major collector, four [4] lane, undivided roadway*) on the Master Thoroughfare Plan contained in the OURHometown Vision 2040 Comprehensive Plan. Following this is a 12.00-acre parcel of land (*i.e. Lot 3, Block B, Rockwall Technology Park Phase 2 Addition*) developed with a light-industrial facility, zoned Light Industrial (LI) District. Beyond this is Discovery Boulevard, which is identified as a M4D (*i.e. major collector, four [4] lane, undivided roadway*) on the Master Thoroughfare Plan contained in the OURHometown Vision 2040 Comprehensive Plan.

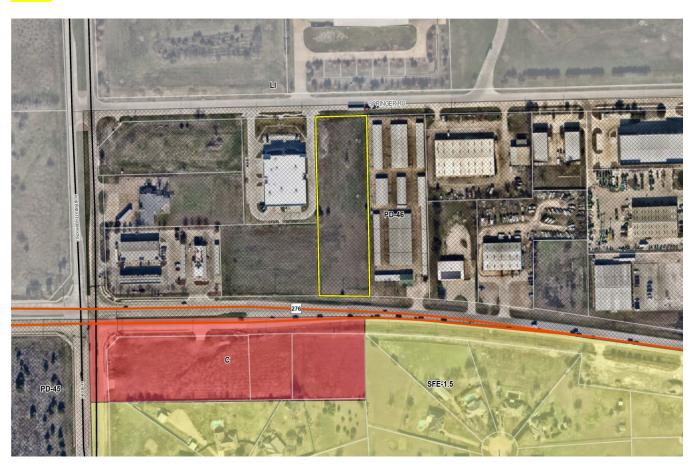
South:

Directly south of the subject property is SH-276, which is identified as a P6D (*i.e. principal, six [6] lane, divided roadway*) on the Master Thoroughfare Plan contained in the OURHometown Vision 2040 Comprehensive Plan. Following this is the Sterling Farms Subdivision, which consists of 48 lots on 77.74-acres. This subdivision was established on April 28, 1997 and is zoned Single-Family Estate 1.5 (SFE-1.5) District.

<u>East</u>: Directly east of the subject property are several properties that make up the remainder of Planned Development 46 (PD-46). These properties are developed with primarily light industrial uses (*i.e. Warehouse*, Heavy Equipment Rental, Mini-Warehouse), which were established before the time of annexation. Following this is a vacant 56.5033-acre parcel of land (*i.e. Lot 1, Block C, Rockwall Technology Park Phase V Addition*) zoned Light Industrial (LI) District.

<u>West</u>: Directly west of the subject property are five (5) tracts of land (i.e. Lots 1-2, Block A, Interstate Classic Cars Addition; Lot 1, Block A, Pannell Addition; Lot 2, Block A, Subway Gateway Health Food Store Addition; Tract 2 of the J. A. Ramsey Survey, Abstract No. 186) zoned Planned Development District 46 (PD-46) for Commercial (C) District land uses. Following this is Corporate Crossing [FM-549], which is identified as a A4D (i.e. arterial, four [4] lane, divided roadway) on the Master Thoroughfare Plan contained in the OURHometown Vision 2040 Comprehensive Plan.

MAP 1: LOCATION MAP
YELLOW: SUBJECT PROPERTY



#### **DENSITY AND DIMENSIONAL REQUIREMENTS**

According to Exhibit 'C', PD Development Standards, of Planned Development District 46 (PD-46) [Ordinance No. 25-12], a Mini-Warehouse Facility is permitted by-right on the subject property, which is identified as Tract 5 within the ordinance. The submitted site plan, landscape plan, photometric plan, and building elevations generally conform to the technical requirements contained within Planned Development District 46 (PD-46) and the Unified Development Code (UDC) for a property located within a Commercial (C) District with the exception of the items noted in the Variances and Exceptions Requested by the Applicant section of this case memo. A summary of the density and dimensional requirements for the subject property are as follows:

Ordinance Provisions	Zoning District Standards	Conformance to the Standards
Minimum Lot Area	10,000 SF	X=4.98-Acres; In Conformance

Ordinance Provisions	Zoning District Standards	Conformance to the Standards
Minimum Lot Frontage	60-Feet	X=360.70-feet; In Conformance
Minimum Lot Depth	100-Feet	X=583.97-feet; In Conformance
Minimum Front Yard Setback	15-Feet	X>15-feet; In Conformance
Minimum Rear Yard Setback	10-Feet	X>10-feet; In Conformance
Minimum Side Yard Setback	10-Feet	X>10-feet; In Conformance
Maximum Building Height	60-Feet	X=20.5-feet; In Conformance
Max Building/Lot Coverage	60.00%	X=42.91%; In Conformance
Minimum Number of Parking Spaces	11 Required Spaces	X=13; In Conformance
Minimum Landscaping Percentage	20.00%	X=15.4%; Exception Requested
Maximum Impervious Coverage	85-90%	X=84.6%; In Conformance

#### TREESCAPE PLAN

The treescape plan provided by the applicant indicates that the development will result in the removal of one (1) protected tree totaling four (4) caliper inches. Based on the landscape plan provided by the applicant, the development is proposing to plant 130 caliper inches of trees or 22 canopy trees on-site, which will satisfy the tree mitigation requirements of the Unified Development Code (UDC).

#### **CONFORMANCE WITH THE CITY'S CODES**

The existing *Mini-Warehouse Facility* was constructed in 1997 before the subject property was annexed into the City of Rockwall. Given the age of the existing facility and that it was constructed outside of the city limits, many aspects of the subject property are considered legally non-conforming. One (1) such aspect is that the subject property takes access off of SH-276. According to Subsection 02.03(J)(1), *Wholesale, Distribution, and Storage Land Use*, of Article 04, *Permissible Uses*, of the Unified Development Code (UDC), *Mini-Warehouse Facilities* shall not take "...direct access from FM-740, SH-205, SH-66, SH-276, FM-3097, FM-552, FM-549 and John King Boulevard." In this case, the applicant is requesting approval of an additional 45,755 SF *Mini-Warehouse* building that will utilize the existing access drive off of SH-276. Given this the applicant is requesting to increase this non-conforming condition, which is considered to be an exception to the *Conditional Land Use Standards*.

According to Subsection 02.03(J)(1), *Wholesale, Distribution, and Storage Land Use*, of Article 04, *Permissible Uses*, of the Unified Development Code (UDC), "(t)he number of storage units per acre shall not exceed 125 ... and the maximum site area shall be five (5) acres." Given this, the subject property is five (5) acres and would be permitted a maximum of 625 storage units. The existing *Mini-Warehouse Facility* is composed of nine (9) buildings with a total of 321 storage units. The proposed 45,755 SF expansion incorporates an additional 385 storage units. This bring the total storage unit count to 706 or 81 more units than permitted for a *Mini-Warehouse Facility*. Given this, the applicant is requesting an exception to this *Conditional Land Use Standards*.

According to Section 02.01 of Article 08, Landscape and Fence Standards, of the Unified Development Code (UDC), "(t)he landscape and screening provisions of this Article [i.e. Article 08] shall apply to: ... (c) The expansion of a non-residential parking lot that increases the existing impervious area by 30.00% or that adds 2,000 SF of impervious coverage." In this case, the applicant is expanding the existing impervious coverage of the site by more than 2,000 SF or 30.00% of the total site. This means that the landscaping on the full site will need to be updated to meet the current requirements of the Unified Development Code (UDC).

#### **VARIANCES AND EXCEPTIONS BY THE APPLICANT**

As stated above, the applicant's request conforms to the majority of the City's codes; however, staff has identified the following variance(s) and exception(s):

#### Conditional Land Use Standards.

(a) <u>Unit Count</u>. According to Subsection 02.03(J)(1)(a) of Article 04, *Permissible Uses*, of the Unified Development Code (UDC), "(t)he number of storage units per acre shall not exceed 125, the minimum number of storage units

shall be ten (10), and the maximum site area shall be five (5) acres." In this case, the subject is five (5) acres and would be permitted a maximum of 625 storage units; however, the applicant is requesting 706 storage units or 81 additional storage units. This will require an *exception* from the Planning and Zoning Commission.

<u>UPDATE</u>: The applicant has amended the number of units being proposed to 641 storage units (i.e. 321 existing storage units and 320 new storage units), which is 16 additional storage units over the permitted 625 storage units. Staff should note that despite reducing the number of units for this case, the building square footage remained the same. This will still require an <u>exception</u> from the Planning and Zoning Commission.

- (b) Access. According to Subsection 02.03(J)(1)(d) of Article 04, Permissible Uses, of the Unified Development Code (UDC), "(n)o direct access from FM-740, SH-205, SH-66, SH-276, FM-3097, FM-552, FM-549, and John King Boulevard. The Planning and Zoning Commission may consider granting direct access from the above-mentioned roadways after review and determination of the availability of access to the specific property." In this case, the existing Mini-Warehouse Facility takes direct access off of SH-276, and this aspect of the site is considered to be legally non-conforming; however, with the proposed expansion the impact of this aspect is increased due to the number of additional units being proposed (i.e. the applicant is proposing to increase the non-conformity). As an alternative to maintaining the legally non-conforming condition, the applicant could redesign the facility to take access off of Springer Lane, which would bring the facility into conformance. Regardless, this aspect of the applicant's case will require an exception from the Planning and Zoning Commission.
- (c) <u>Roof Design</u>. According to Subsection 02.03(J)(1)(n) of Article 04, <u>Permissible Uses</u>, of the Unified Development Code (UDC), <u>Mini-Warehouse Facilities</u> shall utilize pitched roof systems with "...a minimum pitch of 1:3 and be constructed with a metal standing seam." In this case, the applicant is proposing a parapet roof system. This will require an <u>exception</u> from the Planning and Zoning Commission.
- (2) <u>Architectural Standards</u>. According to Subsection 06.02(C), <u>General Overlay District Standards</u>, of Article 05, <u>District Development Standards</u>, of the Unified Development Code (UDC), "(a)II buildings shall be architecturally finished on all four (4) sides utilizing the same materials, detailing, articulation and features." In this case, the applicant is not providing the same detailing and features (*i.e. glass storefront and windows*) on all four (4) sided. This will require a <u>variance</u> from the Planning and Zoning Commission.
- (3) <u>Landscape Requirements</u>. According to Subsection 05.03, <u>Landscape Requirements</u>, of Article 08, <u>Landscape and Fence Standards</u>, of the Unified Development Code (UDC), all properties zoned Commercial (C) District are required to have 20.00% of the property be landscaped. In this case, the applicant is proposing 15.40% landscaped area or 4.60% less than the requirement. This will require an <u>exception</u> from the Planning and Zoning Commission.

According to Subsection 09, Exceptions and Variances, of Article 11, Development Applications and Review Procedures, of the Unified Development Code (UDC), an applicant may request the Planning and Zoning Commission grant variances and exceptions to the provisions contained in the Unified Development Code (UDC), where unique or extraordinary conditions exist or where strict adherence to the technical requirements of the Unified Development Code (UDC) would create an undue hardship. In addition, the code requires that the applicant provide compensatory measures that directly offset the requested variances and exceptions. At this time the applicant is proposing the following compensatory measures: [1] relocation of a civil warning siren, [2] increased tree caliper size, [3] increased tree plantings, [4] removal of existing barb wire chain link fence, and [5] bury the existing power lines along SH-276. Staff should note that only compensatory measures 2, 3, and 4 are considered compensatory in nature, and based on the number of exceptions being requested the applicant would need ten (10) compensatory measures. With regard to compensatory measure 1, the City is in the process of moving this siren at its own cost and this cannot be considered compensatory. In addition, the power lines along SH-276 are required to be buried per the General Overlay District Requirements and based on this compensatory measure number 5 cannot be counted. With all this being said, requests for exceptions and variances to the General Standards are discretionary decisions for the Planning and Zoning Commission. Staff should note that a supermajority vote (e.g. six [6] out of the seven [7] commissioners) -- with a minimum of four (4) votes in the affirmative -- is required for the approval of a variance or exception.

<u>UPDATE</u>: The applicant has removed the reference to the emergency siren as a note on the site plan and is no longer considering this a compensatory measure; however, this does not change the number of variances or exceptions being requested and the compensatory measures being proposed.

#### CONFORMANCE WITH OURHOMETOWN VISION 2040 COMPREHENSIVE PLAN

According to the Future Land Use Plan contained in the OURHometown Vision 2040 Comprehensive Plan, the subject property is situated within the <u>Technology District</u> and is designated for <u>Commercial/Retail</u> land uses. According to the <u>District Strategies</u> this land use designation should "... support the existing and proposed residential developments and should be compatible in scale with the adjacent residential structures." That being said, the subject property is adjacent to the Rockwall Technology Park to the north and other transitional light industrial properties to the east -- that are designated for Commercial/Retail land uses --, with no direct residential adjacency. Additionally, the <u>District Strategies</u> state that the properties near SH-276 are transitioning and should "...transition to neighborhood/convenience centers in the future." In this case, the proposed site plan for a an additional <u>Mini-Warehouse Building</u> expands a land use that is atypical for a <u>Commercial/Retail</u> designation. That being said, Planned Development District 46 (PD-46) allows this property to have the <u>Mini-Warehouse Facility</u> as a <u>by-right</u> land use. The Planning and Zoning Commission is tasked with determining whether it is appropriate for the expansion of an atypical <u>Commercial/Retail</u> land use bounded by transitional light industrial properties to the east, despite the <u>Mini-Warehouse Facility</u> land use being <u>by-right</u>.

In addition, the proposed changes to the subject property either help further or hinder the following goals and objectives contained in the OURHometown Vision 2040 Comprehensive Plan:

- (1) <u>CH. 07 | Goal 05</u>: "Allow only high-quality buildings that are constructed for the long-term value of the community, are easily adaptable to the changing market conditions, and that reflect a sense of permanence and public pride." In this case, a <u>Mini-Warehouse Facility</u> does <u>not</u> appear to be easily adaptable to the changing market conditions, except for market changes within the self-storage industry.
- (2) <u>CH. 07 | Goal 05</u>: In addition to the above, Policy 4 within Goal 05 states that development should "(i)ncrease the amount of permeable surface area (*i.e.* landscaping and greenspace) by reducing the amount of concrete or other non-permeable surfaces used for parking areas." In this case, the applicant is requesting an exception to landscape less than the 20% required within a Commercial (C) District.
- (3) <u>CH. 08 | Goal 04</u>: Policies 01 and 02 indicate that all non-residential buildings should "contain a minimum of 20% stone on every façade" and be "architecturally finished on all four (4) sides with the same materials, detailing and features." In this case, the applicant <u>only</u> satisfies the store requirement and does <u>not</u> meet four (4) sided architecture requirement.

Based on all of these aspects, the proposed *Mini-Warehouse Facility* does <u>not</u> appear to be in conformance with the vision of the OURHometown Vision 2040 Comprehensive Plan.

#### ARCHITECTURAL REVIEW BOARD (ARB) RECOMMENDATION

On April 15, 2025, the Architectural Review Board (ARB) approved a motion to recommend denial of the proposed building elevations, by a vote of 3-0, with Board Members McAngus, Hadawi, Mase, and Kirkpatrick absent. The ARB indicated the denial recommendation was due to (1) the materials not meeting the General Overlay District Standards, (2) the design is not consistent with new development in the area, and (3) the building elevations do appear to meet the intent of the architectural standards within the General Overlay District Standards (i.e. four-sided architecture, articulation, architectural elements). Given that the Planned and Zoning Commission tabled this case, the ARB will review the revised building elevations at the April 29, 2025 meeting.

<u>UPDATE</u>: On April 29, 2025, the Architectural Review Board (ARB) reviewed the applicant's request and approved a motion to recommend approval by a vote of 5-0, with Board Members Phillips and Miller absent. Staff should note that this approval also relates to a recommendation for approval of the exception to the roof design standards and the variance to the four (4) sided architecture requirements.

#### **CONDITIONS OF APPROVAL**

If the Planning and Zoning Commission chooses to approve the applicant's <u>Site Plan</u> for the expansion of an existing *Mini-Warehouse Facility* on the *subject property*, then staff would propose the following conditions of approval:

- (1) All staff comments provided by the Planning, Engineering and Fire Department must be addressed prior to the submittal of engineering plans; and,
- (2) Any construction resulting from the approval of this <u>Site Plan</u> shall conform to the requirements set forth by the Unified Development Code (UDC), the International Building Code (IBC), the Rockwall Municipal Code of Ordinances, city adopted engineering and fire codes and with all other applicable regulatory requirements administered and/or enforced by the state and federal government.

#### PLANNING AND ZONING COMMISSION

On April 15, 2025, the Planning and Zoning Commission approved a motion to table the <u>Site Plan</u> by a vote of 6-0, with Commissioner Thompson absent. The purpose of this motion was to allow the applicant additional time to address the Architectural Review Boards (ARB) concerns and further address the variances and exceptions being requested.

On April 29, 2025, the Planning and Zoning Commission approved a motion to table the <u>Site Plan</u> by a vote of 5-0, with Commissioner Hustings absent and one (1) vacant seat. The purpose of this motion was to allow the applicant time to address the Planning and Zoning Commission concerns about the unit count.



# **DEVELOPMENT APPLICATION**

City of Rockwall Planning and Zoning Department 385 S. Gollad Street Rockwall, Texas 75087

STAFF	USE	ONLY	_
-------	-----	------	---

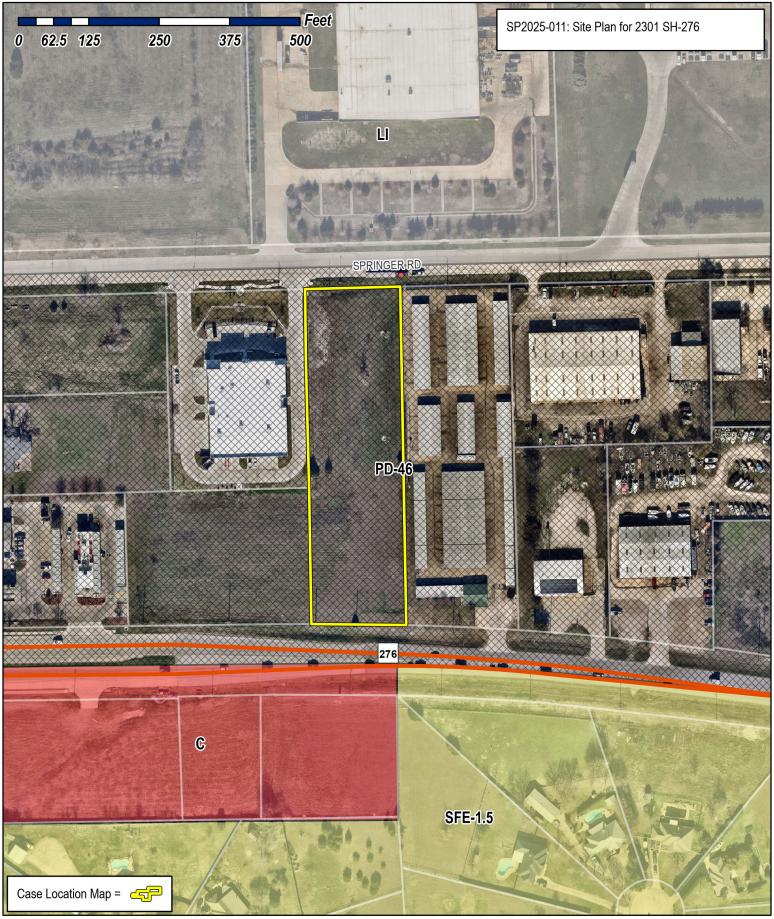
PLANNING & ZONING CASE NO.

<u>NOTE:</u> THE APPLICATION IS NOT CONSIDERED ACCEPTED BY THE CITY UNTIL THE PLANNING DIRECTOR AND CITY ENGINEER HAVE SIGNED BELOW.

DIRECTOR OF PLANNING:

CITY ENGINEER:

☐ FINAL PLAT (\$300. ☐ REPLAT (\$300.00 - ☐ AMENDING OR MI ☐ PLAT REINSTATE! SITE PLAN APPLICA! ☑ SITE PLAN (\$250.0	+\$20.00 ACRE)1 NOR PLAT (\$150.00) MENT REQUEST (\$100.00)	PING PLAN (\$100.00)	ZONING APPLICATION FEES:  ZONING CHANGE (\$200.00 + \$15.00 ACRE) 1  SPECIFIC USE PERMIT (\$200.00 + \$15.00 ACRE) 1  PD DEVELOPMENT PLANS (\$200.00 + \$15.00 ACRE) 1  OTHER APPLICATION FEES:  TREE REMOVAL (\$75.00)  VARIANCE REQUEST/SPECIAL EXCEPTIONS (\$100.00) 2  NOTES:  NOTES: NO DETERMINING THE FEE, PLEASE USE THE EXACT ACREAGE WHEN MULTIPLYING BY THE PER ACRE AMOUNT. FOR REQUESTS ON LESS THAN ONE ACRE, ROUND UP TO ONE (1) ACRE.  A \$1.000.00 FEE WILL BE ADDED TO THE APPLICATION FEE FOR ANY REQUEST THAT INVOLVES CONSTRUCTION WITHOUT OR NOT IN COMPILANCE TO AN APPROVED BUILDING PERMIT.				
PROPERTY INFOR	RMATION [PLEASE PRINT]						
ADDRESS	2301 TX-276 R	ockwall, TX 750	32				
SUBDIVISION	A0186			LOT	BLOCK		
GENERAL LOCATION							
ONING. SITE PLA	AN AND PLATTING IN	FORMATION (PLEAS	E PRINT)				
CURRENT ZONING	PD-46		CURRENT USE	Storage Faci	ility		
PROPOSED ZONING	PD-46		PROPOSED USE	Storage Fac			
ACREAGE	4.98	LOTS (CURRENT)	1	LOTS [PROPOS	SED] 1		
OWNER/APPLICATION OWNER	NAL OF YOUR CASE.  NT/AGENT INFORMAT  Prism Leasing LTE		☑ APPLICANT	ACT/ORIGINAL SIGNATURES  Claymoore Eng  Drew Donosky	gineering		
			CONTACT PERSON	Drew Donosky			
	0050 11000		ADDDECC				
CONTACT PERSON ADDRESS	625 Sunset Hill Dr		ADDRESS	1903 Central D			
ADDRESS				1903 Central D	Or # 406		
ADDRESS CITY, STATE & ZIP	625 Sunset Hill Dr Rockwall, TX 7508		ADDRESS CITY, STATE & ZIP PHONE	1903 Central D	Or # 406		
			CITY, STATE & ZIP	1903 Central D	Or # 406 6021		
ADDRESS  CITY, STATE & ZIP  PHONE  E-MAIL  NOTARY VERIFICA  SEFORE ME, THE UNDERSONATION CONTAINED  SUBMITTED IN CONJUNCTION	ATION [REQUIRED] SIGNED AUTHORITY, ON THIS DAY IN ON THIS APPLICATION TO BE AM THE OWNER FOR THE PURPO TO COVER THE COS 20 BY SIGNING. WITHIN THIS APPLICATION, IF SU AND SEAL OF OFFICE ON THIS T	AY PERSONALLY APPEARE TRUE AND CERTIFIED THE SE OF THIS APPLICATION; A ST OF THIS APPLICATION, I G THIS APPLICATION, I AGRI THE PUBLIC. THE CITY IS ICH REPRODUCTION IS ASSO	PHONE E-MAIL  D CALA DE FOLLOWING:  LL INFORMATION SUBMITTE SS BEEN PAID TO THE CITY OF ROC STAISO AUTHORIZED AND DICIATED OR IN RESPONSE  CALCAL 20 20 5	1903 Central E  Bedford, TX 76  817-281-0572  drew@claymo  Cod B [OW  ED HEREIN IS TRUE AND CORI OF ROCKWALL ON THIS THE  KWALL (LE. "CITY") IS AUTHO PERMITTED TO REPRODUCT TO A REQUEST FOR PUBLIC IN	Or # 406  6021  Oreeng.com  WER THE UNDERSIGNED, WHO RECT; AND THE APPLICATION FEE OF DAY OF PROVIDE E ANY COPYRIGHTED TO PROVIDE E ANY COPYRIGHTED INFORMATION		



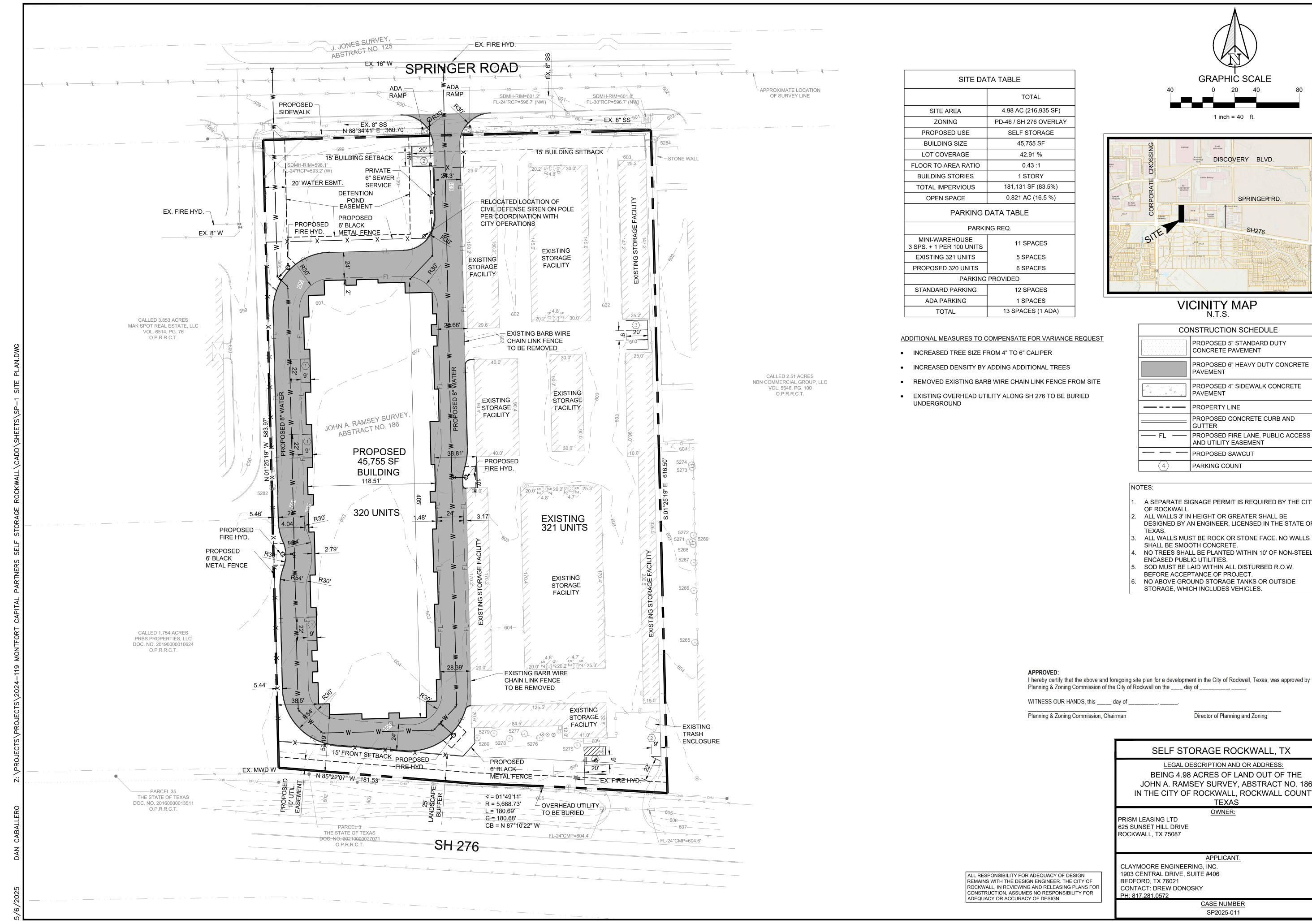


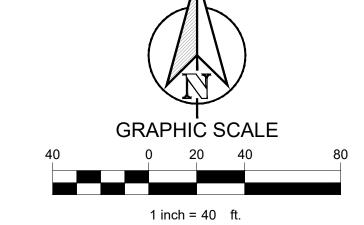
# City of Rockwall Planning & Zoning Department 385 S. Goliad Street Rockwall, Texas 75087 (P): (972) 774 7745

(P): (972) 771-7745 (W): www.rockwall.com

The City of Rockwall GIS maps are continually under development and therefore subject to change without notice. While we endeavor to provide timely and accurate information, we make no guarantees. The City of Rockwall makes no warranty, express or implied, including warranties of merchantability and fitness for a particular purpose. Use of the information is the sole responsibility of the user.









# VICINITY MAP

CO	NSTRUCTION SCHEDULE
	PROPOSED 5" STANDARD DUTY CONCRETE PAVEMENT
	PROPOSED 6" HEAVY DUTY CONCRETE PAVEMENT
A	PROPOSED 4" SIDEWALK CONCRETE PAVEMENT
	PROPERTY LINE
	PROPOSED CONCRETE CURB AND GUTTER
—— FL ——	PROPOSED FIRE LANE, PUBLIC ACCESS AND UTILITY EASEMENT
	PROPOSED SAWCUT
4	PARKING COUNT

- A SEPARATE SIGNAGE PERMIT IS REQUIRED BY THE CITY ALL WALLS 3' IN HEIGHT OR GREATER SHALL BE
- DESIGNED BY AN ENGINEER, LICENSED IN THE STATE OF
- SHALL BE SMOOTH CONCRETE.
- NO TREES SHALL BE PLANTED WITHIN 10' OF NON-STEEL
- SOD MUST BE LAID WITHIN ALL DISTURBED R.O.W.
- BEFORE ACCEPTANCE OF PROJECT.
- NO ABOVE GROUND STORAGE TANKS OR OUTSIDE

I hereby certify that the above and foregoing site plan for a development in the City of Rockwall, Texas, was approved by the

Director of Planning and Zoning

# SELF STORAGE ROCKWALL, TX LEGAL DESCRIPTION AND OR ADDRESS:

BEING 4.98 ACRES OF LAND OUT OF THE JOHN A. RAMSEY SURVEY, ABSTRACT NO. 186 IN THE CITY OF ROCKWALL, ROCKWALL COUNTY, **TEXAS** 

APPLICANT:

CASE NUMBER

CASE # SP2025-011

DREW DONOSKY

TEXAS REGISTRATION #14199

CHECKED:

SHEET SP-1



WITNESS OUR HANDS THIS\_\_\_\_\_DAY OF\_

DIRECTOR OF PLANNING AND ZONING

PLANNING AND ZONING COMMISSION, CHAIRMAN

**OWNER** OWNER:

ADDRESS:

CASE#:

PRISM LEASING, LTD 625 SUNSET HILL DR.

ROCKWALL, TX 75087

SP2025-011


BACA

100 NORTH TRAVIS STREET SUITE NO.500 SHERMAN, TEXAS 75090

> 903.893.5800 www.BACA.team

SCHEMATIC DESIGN REVIEW

NOT FOR REGULATORY
APPROVAL, PERMITTING, OR
CONSTRUCTION




Storage Expansion
The Storage Locker Rockwall
An Expansion for 1

2301 Hwy 276, F PROJECT NUMBER

SHEET NUMBER

exterior



## GENERAL GRADING AND PLANTING NOTES

- BY SUBMITTING A PROPOSAL FOR THE LANDSCAPE PLANTING SCOPE OF WORK, THE CONTRACTOR CONFIRMS THAT HE HAS READ, AND WILL COMPLY WITH, THE ASSOCIATED NOTES, SPECIFICATIONS, AND DETAILS WITH THIS PROJECT.
- IN THE CONTEXT OF THESE PLANS, NOTES, AND SPECIFICATIONS, "FINISH GRADE" REFERS TO THE FINAL ELEVATION OF THE SOIL SURFACE (NOT TOP OF MULCH) AS
  - INDICATED ON THE GRADING PLANS. a. BEFORE STARTING WORK, THE LANDSCAPE CONTRACTOR SHALL VERIFY THAT THE ROUGH GRADES OF ALL LANDSCAPE AREAS ARE WITHIN +/-0.1' OF FINISH GRADE. SEE SPECIFICATIONS FOR MORE DETAILED INSTRUCTION ON TURF AREA AND
- PLANTING BED PREPARATION. CONSTRUCT AND MAINTAIN FINISH GRADES AS SHOWN ON GRADING PLANS, AND CONSTRUCT AND MAINTAIN SLOPES AS RECOMMENDED BY THE GEOTECHNICAL REPORT. ALL LANDSCAPE AREAS SHALL HAVE POSITIVE DRAINAGE AWAY FROM STRUCTURES AT THE MINIMUM SLOPE SPECIFIED IN THE REPORT AND ON THE GRADING PLANS, AND AREAS OF POTENTIAL PONDING SHALL BE REGRADED TO
- BLEND IN WITH THE SURROUNDING GRADES AND FLIMINATE PONDING POTENTIAL THE LANDSCAPE CONTRACTOR SHALL DETERMINE WHETHER OR NOT THE EXPORT OF ANY SOIL WILL BE NEEDED. TAKING INTO ACCOUNT THE ROUGH GRADE
- TEST, PER SPECIFICATIONS), AND THE FINISH GRADES TO BE ESTABLISHED. ENSURE THAT THE FINISH GRADE IN SHRUB AREAS IMMEDIATELY ADJACENT TO WALKS AND OTHER WALKING SURFACES, AFTER INSTALLING SOIL AMENDMENTS, IS 3" BELOW THE ADJACENT FINISH SURFACE, IN ORDER TO ALLOW FOR PROPER MULCH DEPTH. TAPER THE SOIL SURFACE TO MEET FINISH GRADE, AS SPECIFIED ON THE GRADING PLANS, AT APPROXIMATELY 18" AWAY FROM THE WALKS.
- ENSURE THAT THE FINISH GRADE IN TURF AREAS IMMEDIATELY ADJACENT TO WALKS AND OTHER WALKING SURFACES, AFTER INSTALLING SOIL AMENDMENTS, IS 1" BELOW THE FINISH SURFACE OF THE WALKS. TAPER THE SOIL SURFACE TO MEET FINISH GRADE, AS SPECIFIED ON THE GRADING PLANS, AT APPROXIMATELY 18" AWAY FROM THE WALKS.
- SHOULD ANY CONFLICTS AND/OR DISCREPANCIES ARISE BETWEEN THE GRADING PLANS, GEOTECHNICAL REPORT, THESE NOTES AND PLANS, AND ACTUAL CONDITIONS, THE CONTRACTOR SHALL IMMEDIATELY BRING SUCH ITEMS TO THE
- ATTENTION OF THE LANDSCAPE ARCHITECT, GENERAL CONTRACTOR, AND OWNER. ALL PLANT LOCATIONS ARE DIAGRAMMATIC. ACTUAL LOCATIONS SHALL BE VERIFIED WITH THE LANDSCAPE ARCHITECT OR DESIGNER PRIOR TO PLANTING. THE LANDSCAPE CONTRACTOR SHALL ENSURE THAT ALL REQUIREMENTS OF THE PERMITTING AUTHORITY ARE MET (I.E., MINIMUM PLANT QUANTITIES, PLANTING METHODS, TREE PROTECTION METHODS, ETC.).
- a. THE LANDSCAPE CONTRACTOR IS RESPONSIBLE FOR DETERMINING PLANT QUANTITIES; PLANT QUANTITIES SHOWN ON LEGENDS AND CALLOUTS ARE FOR GENERAL INFORMATION ONLY. IN THE EVENT OF A DISCREPANCY BETWEEN THE PLAN AND THE PLANT LEGEND, THE PLANT QUANTITY AS SHOWN ON THE PLAN (FOR INDIVIDUAL SYMBOLS) OR CALLOUT (FOR GROUNDCOVER PATTERNS) SHALL TAKE
- PRECEDENCE. b. NO SUBSTITUTIONS OF PLANT MATERIALS SHALL BE ALLOWED WITHOUT THE WRITTEN PERMISSION OF THE LANDSCAPE ARCHITECT. IF SOME OF THE PLANTS
- LANDSCAPE ARCHITECT IN WRITING (VIA PROPER CHANNELS). c. THE CONTRACTOR SHALL, AT A MINIMUM, PROVIDE REPRESENTATIVE PHOTOS OF ALL PLANTS PROPOSED FOR THE PROJECT. THE CONTRACTOR SHALL ALLOW THE LANDSCAPE ARCHITECT AND THE OWNER/OWNER'S REPRESENTATIVE TO INSPECT, AND APPROVE OR REJECT, ALL PLANTS DELIVERED TO THE JOBSITE. REFER TO
- SPECIFICATIONS FOR ADDITIONAL REQUIREMENTS FOR SUBMITTALS. THE CONTRACTOR SHALL MAINTAIN THE LANDSCAPE IN A HEALTHY CONDITION FOR 90 DAYS AFTER ACCEPTANCE BY THE OWNER. REFER TO SPECIFICATIONS FOR CONDITIONS OF ACCEPTANCE FOR THE START OF THE MAINTENANCE PERIOD, AND FOR FINAL ACCEPTANCE AT THE END OF THE MAINTENANCE PERIOD.

## **IRRIGATION CONCEPT**

- AN AUTOMATIC IRRIGATION SYSTEM SHALL BE INSTALLED AND OPERATIONAL BY THE TIME OF FINAL INSPECTION. THE ENTIRE IRRIGATION SYSTEM SHALL BE INSTALLED BY A LICENSED AND QUALIFIED IRRIGATION CONTRACTOR
- THE IRRIGATION SYSTEM WILL OPERATE ON POTABLE WATER, AND THE SYSTEM WILL HAVE APPROPRIATE BACKFLOW PREVENTION DEVICES INSTALLED TO PREVENT CONTAMINATION OF THE POTABLE SOURCE.
- ALL NON-TURF PLANTED AREAS SHALL BE DRIP IRRIGATED. SODDED AND SEEDED AREAS SHALL BE IRRIGATED WITH SPRAY OR ROTOR HEADS AT 100% HEAD-TO-HEAD
- ALL PLANTS SHARING SIMILAR HYDROZONE CHARACTERISTICS SHALL BE PLACED ON A VALVE DEDICATED TO PROVIDE THE NECESSARY WATER REQUIREMENTS SPECIFIC TO THAT HYDROZONE.
- THE IRRIGATION SYSTEM SHALL BE DESIGNED AND INSTALLED, TO THE MAXIMUM EXTENT POSSIBLE, TO CONSERVE WATER BY USING THE FOLLOWING DEVICES AND SYSTEMS: MATCHED PRECIPITATION RATE TECHNOLOGY ON ROTOR AND SPRAY HEADS (WHEREVER POSSIBLE), RAIN SENSORS, AND MULTI-PROGRAM COMPUTERIZED IRRIGATION CONTROLLERS FEATURING SENSORY INPUT CAPABILITIES.
- COMPLIANCE WITH STATE LAW. ALL IRRIGATION SYSTEMS SHALL COMPLY WITH THE IRRIGATION CODE OF CHAPTER 10, BUILDINGS AND BUILDING REGULATIONS, ARTICLE XVI, IRRIGATION CODE, OF THE CITY OF ROCKWALL CODE OF ORDINANCES, AND ALL APPLICABLE STATE LAWS, AS MAY BE AMENDED.

# ROOT BARRIERS

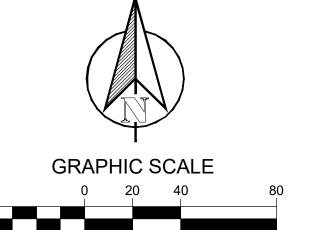
THE CONTRACTOR SHALL INSTALL ROOT BARRIERS NEAR ALL NEWLY-PLANTED TREES THAT ARE LOCATED WITHIN FIVE (5) FEET OF PAVING, CURBS, WATER, STORM, OR SANITARY SEWER UTILITIES. ROOT BARRIERS SHALL BE "CENTURY" OR "DEEP-ROOT" 24" DEEP PANELS (OR EQUAL). BARRIERS SHALL BE LOCATED IMMEDIATELY ADJACENT TO HARDSCAPE. INSTALL PANELS PER MANUFACTURER'S RECOMMENDATIONS. UNDER NO CIRCUMSTANCES SHALL THE CONTRACTOR USE ROOT BARRIERS OF A TYPE THAT COMPLETELY ENCIRCLE THE

# MULCHES

AFTER ALL PLANTING IS COMPLETE, CONTRACTOR SHALL INSTALL 3" THICK LAYER OF 1-1/2" SHREDDED WOOD MULCH, NATURAL (UNDYED), OVER LANDSCAPE FABRIC IN ALL PLANTING AREAS (EXCEPT FOR TURE AND SEEDED AREAS). CONTRACTOR SHALL SUBMIT SAMPLES OF ALL MULCHES TO LANDSCAPE ARCHITECT AND OWNER FOR APPROVAL PRIOR TO CONSTRUCTION. ABSOLUTELY NO EXPOSED GROUND SHALL BE LEFT SHOWING ANYWHERE ON THE PROJECT AFTER MULCH HAS BEEN INSTALLED (SUBJECT TO THE CONDITIONS AND

# PLANTING & IRRIGATION GUARANTEE

THE LANDSCAPE CONTRACTOR SHALL GUARANTEE THAT ALL NEWLY INSTALLED AND EXISTING PLANTS SHALL SURVIVE FOR ONE YEAR AFTER FINAL OWNER ACCEPTANCE OF THE INSTALLATION WORK. THE CONTRACTOR SHALL ALSO BE RESPONSIBLE FOR APPROPRIATE WATERING OF THE LANDSCAPE THROUGH INSTALLATION OF A PROPERLY DESIGNED IRRIGATION SYSTEM. THE OWNER SHALL APPROVE THE SYSTEM DESIGN BEFORE INSTALLATION OF PLANTS OR IRRIGATION.



1 inch = 40 ft.

# LANDSCAPE STANDARDS

05.01 LANDSCAPE BUFFERS - NON-RESIDENTIAL

SH 276 - ±362' OF STREET FRONTAGE:

REQ. ABUTTING A PUBLIC RIGHT-OF-WAY: 10' WIDE LANDSCAPE BUFFER W/ GROUND COVER, BERM, AND SHRUBBERY 30" HIGH + 1 CANOPY TREE & 1 ACCENT TREE PER 50 LIN. FEET OF FRONTAGE 8 CANOPY TREES, 15 ACCENT TREES (6 EXISTING), & SHRUBS PROVIDED SPRINGER ROAD - ±361' OF STREET FRONTAGE: 8 CANOPY TREES, 8 ACCENT TREES, & SHRUBS

PROVIDED

05.03 LANDSCAPE REQUIREMENTS - COMMERCIAL (C) DISTRICT TOTAL SITE AREA: 216,935 SF

LANDSCAPE AREA REQUIRED SITE: 43,387 SF (20%) LANDSCAPE PROVIDED: 34,246 SF (15.7%) 108,481 SF **NEW CONSTRUCTION SITE AREA:** LANDSCAPE AREA REQUIRED: 21,696 SF (20%)

MIN. 50% OF REQ. LANDSCAPING SHALL BE LOCATED LOCATION OF LANDSCAPING:

IN THE FRONT OF & ALONG THE SIDE OF BUILDINGS W/ STREET FRONTAGE.

25,272 SF (23%)

MIN. SIZE OF AREAS ALL REQ. LANDSCAPING SHALL BE NO LESS THAN 5' WIDE AND A MIN. OF 25 SF IN AREA

PARKING LOT LANDSCAPING REQUIRED: 1 CANOPY TREE\* PER 10 PARKING SPACES, NO PARKING SPACE MORE THAN 80' FROM A CANOPY TREE

16,013 SF

**DETENTION BASINS PLANTING REQUIRED:** NATIVE GRASS & 4 SHRUBS PER 750 SF **DETENTION BASING PLANTING PROVIDED:** 16,013 / 750 = 21.35; 21.35 x 4 = 85 SHRUBS & NATIVE GRASS

XERISCAPE OPTION

**DETENTION BASIN SITE AREA:** 

LANDSCAPE AREA PROVIDED:

ARTICLE 09: TREE PRESERVATION 05: TREE MITIGATION REQUIREMENTS

MITIGATION REQUIRED: MITIGATION PROVIDED: 1 - 4" CALIPER TREE

06.01: REPLACEMENT TREES

ALL REPLACEMENT TREES SHALL BE A MIN. 4" CALIPER 1 REQUIRED

ADDITIONAL LANDSCAPE MEASURES TO COMPENSATE FOR VARIANCE REQUEST

INCREASED TREE SIZE - REQUIRED TREES HAVE BEEN INCREASED FROM 4" - 6" CALIPER INCREASED DENSITY - ADDITIONAL TREES HAVE BEEN ADDED TO INCREASE DENSITY OF TREES.

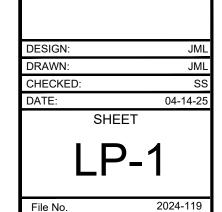
\* 1 ACCENT TREES USED DUE TO OVERHEAD POWER LINES.

## PLANT SCHEDULE

PLANI	SCHI	EDULE			
SYMBOL	CODE	BOTANICAL / COMMON NAME	SIZE	CONTAINER	QTY
LARGE TR	REES				
	QM	Quercus muehlenbergii / Chinkapin Oak	4" Cal.	Cont. or B&B	1
	QV	Quercus virginiana / Southern Live Oak	6" Cal.	Cont. or B&B	8
	UC	Ulmus crassifolia / Cedar Elm	6" Cal.	Cont. or B&B	5
MEDIUM T	REES				
	FT	Fraxinus texensis / Texas Ash	6" Cal.	Cont. or B&B	8
SMALL TR	REES				
3	СС	Cercis canadensis texensis / Texas Redbud	6` Ht.	Cont. or B&B	10
	CL	Chilopsis linearis / Desert Willow	4` Ht.	Cont. or B&B	4
	RC2	Rhus copallinum 'Flameleaf' / Flameleaf Sumac	4` Ht.	Cont. or B&B	4
SHRUBS					
	IVN	llex vomitoria 'Nana' / Dwarf Yaupon Holly	5 gal.	Cont.	143
*	LFC	Leucophyllum frutescens `Compacta` / Compact Texas Sage	5 gal.	Cont.	85
•	RC	Rhaphiolepis indica `Pinkie` / Indian Hawthorn	5 gal	Cont.	67
SYMBOL	CODE	BOTANICAL / COMMON NAME			QTY
SOD/SEE	<u> </u>				
× × × × × × × × × × × × × × × × × × ×	SM	Blackland Prairie Seed Mix / Native American Seed (Seedsource.com)			14,985 sf
*	TRF	Cynodon dactylon x transvaalensis `DT-1` / TifTuf™ Bermudagrass solid sod, staggered joints, thick and green, no gaps between sod pieces			9,400 sf
	EG	Existing Grass Repair and restore as needed.			6,923 sf

LANDSCAPE PLANTING PLAN





NGINE AY

RING

EXAS REGISTRATION #14199

A. QUALIFICATIONS OF LANDSCAPE CONTRACTOR

- 1. ALL LANDSCAPE WORK SHOWN ON THESE PLANS SHALL BE PERFORMED BY A SINGLE FIRM SPECIALIZING IN LANDSCAPE 2. A LIST OF SUCCESSFULLY COMPLETED PROJECTS OF THIS TYPE, SIZE AND NATURE MAY BE REQUESTED BY THE OWNER FOR FURTHER QUALIFICATION MEASURES.
- THE LANDSCAPE CONTRACTOR SHALL HOLD A VALID NURSERY AND FLORAL CERTIFICATE ISSUED BY THE TEXAS DEPARTMENT OF AGRICULTURE, AS WELL AS OPERATE UNDER A COMMERCIAL PESTICIDE APPLICATOR LICENSE ISSUED BY FITHER THE TEXAS DEPARTMENT OF AGRICULTURE OR THE TEXAS STRUCTURAL PEST CONTROL BOARD.
- B. SCOPE OF WORK 1. WORK COVERED BY THESE SECTIONS INCLUDES THE FURNISHING AND PAYMENT OF ALL MATERIALS, LABOR, SERVICES,
  - EQUIPMENT, LICENSES, TAXES AND ANY OTHER ITEMS THAT ARE NECESSARY FOR THE EXECUTION, INSTALLATION AND COMPLETION OF ALL WORK, SPECIFIED HEREIN AND / OR SHOWN ON THE LANDSCAPE PLANS, NOTES, AND DETAILS. ALL WORK SHALL BE PERFORMED IN ACCORDANCE WITH ALL APPLICABLE LAWS, CODES AND REGULATIONS REQUIRED BY

AUTHORITIES HAVING JURISDICTION OVER SUCH WORK, INCLUDING ALL INSPECTIONS AND PERMITS REQUIRED BY FEDERAL.

STATE AND LOCAL AUTHORITIES IN SUPPLY, TRANSPORTATION AND INSTALLATION OF MATERIALS. THE LANDSCAPE CONTRACTOR SHALL VERIFY THE LOCATION OF ALL UNDERGROUND UTILITY LINES (WATER, SEWER, ELECTRICAL, TELEPHONE, GAS, CABLE, TELEVISION, ETC.) PRIOR TO THE START OF ANY WORK.

ALL MANUFACTURED PRODUCTS SHALL BE NEW B. CONTAINER AND BALLED-AND-BURLAPPED PLANTS

- FURNISH NURSERY-GROWN PLANTS COMPLYING WITH ANSI Z60.1-2014. PROVIDE WELL-SHAPED, FULLY BRANCHED, HEALTHY, VIGOROUS STOCK FREE OF DISEASE, INSECTS, EGGS, LARVAE, AND DEFECTS SUCH AS KNOTS, SUN SCALD, INJURIES, ABRASIONS, AND DISFIGUREMENT. ALL PLANTS WITHIN A SPECIES SHALL HAVE SIMILAR SIZE, AND SHALL BE OF A FORM TYPICAL FOR THE SPECIES. ALL TREES SHALL BE OBTAINED FROM SOURCES WITHIN 200 MILES OF THE PROJECT SITE, AND WITH SIMILAR CLIMACTIC CONDITIONS.
- ROOT SYSTEMS SHALL BE HEALTHY, DENSELY BRANCHED ROOT SYSTEMS, NON-POT-BOUND, FREE FROM ENCIRCLING AND/OR GIRDLING ROOTS, AND FREE FROM ANY OTHER ROOT DEFECTS (SUCH AS J-SHAPED ROOTS) TREES MAY BE PLANTED FROM CONTAINERS OR BALLED-AND-BURLAPPED (B&B), UNLESS SPECIFIED ON THE PLANTING
- LEGEND. BARE-ROOT TREES ARE NOT ACCEPTABLE ANY PLANT DEEMED UNACCEPTABLE BY THE LANDSCAPE ARCHITECT OR OWNER SHALL BE IMMEDIATELY REMOVED FROM THE SITE AND SHALL BE REPLACED WITH AN ACCEPTBLE PLANT OF LIKE TYPE AND SIZE AT THE CONTRACTOR'S OWN EXPENSE. ANY PLANTS APPEARING TO BE UNHEALTHY, EVEN IF DETERMINED TO STILL BE ALIVE, SHALL NOT BE ACCEPTED. THE LANDSCAPE ARCHITECT AND OWNER SHALL BE THE SOLE JUDGES AS TO THE ACCEPTABILITY OF PLANT MATERIAL
- ALL TREES SHALL BE STANDARD IN FORM, UNLESS OTHERWISE SPECIFIED. TREES WITH CENTRAL LEADERS WILL NOT BE ACCEPTED IF LEADER IS DAMAGED OR REMOVED. PRUNE ALL DAMAGED TWIGS AFTER PLANTING. CALIPER MEASUREMENTS FOR STANDARD (SINGLE TRUNK) TREES SHALL BE AS FOLLOWS: SIX INCHES ABOVE THE ROOT FLARE FOR TREES UP TO AND INCLUDING FOUR INCHES IN CALIPER, AND TWELVE INCHES ABOVE THE ROOT FLARE FOR TREES EXCEEDING FOUR INCHES IN CALIPER.
- MULTI-TRUNK TREES SHALL BE MEASURED BY THEIR OVERALL HEIGHT, MEASURED FROM THE TOP OF THE ROOT BALL WHERE CALIPER MEASUREMENTS ARE USED, THE CALIPER SHALL BE CALCULATED AS ONE-HALF OF THE SUM OF THE CALIPER OF THE THREE LARGEST TRUNKS.
- ANY TREE OR SHRUB SHOWN TO HAVE EXCESS SOIL PLACED ON TOP OF THE ROOT BALL, SO THAT THE ROOT FLARE HAS BFFN COMPLETELY COVERED. SHALL BE REJECTED
- SOD: PROVIDE WELL-ROOTED SOD OF THE VARIETY NOTED ON THE PLANS. SOD SHALL BE CUT FROM HEALTHY, MATURE TURF WITH SOIL THICKNESS OF 3/4" TO 1". EACH PALLET OF SOD SHALL BE ACCOMPANIED BY A CERTIFICATE FROM SUPPLIER STATING THE COMPOSITION OF THE SOD
- TOPSOIL: SANDY TO CLAY LOAM TOPSOIL, FREE OF STONES LARGER THAN ½ INCH, FOREIGN MATTER, PLANTS, ROOTS, AND
- COMPOST: WELL-COMPOSTED, STABLE, AND WEED-FREE ORGANIC MATTER, pH RANGE OF 5.5 TO 8; MOISTURE CONTENT 35 TO 55 PERCENT BY WEIGHT; 100 PERCENT PASSING THROUGH 3/4-INCH SIEVE; SOLUBLE SALT CONTENT OF 5 TO 10 DECISIEMENS/M; NOT E. EXCEEDING 0.5 PERCENT INERT CONTAMINANTS AND FREE OF SUBSTANCES TOXIC TO PLANTINGS. NO MANURE OR
- ANIMAL-BASED PRODUCTS SHALL BE USED. FERTILIZER: GRANULAR FERTILIZER CONSISTING OF NITROGEN, PHOSPHORUS, POTASSIUM, AND OTHER NUTRIENTS IN PROPORTIONS, AMOUNTS, AND RELEASE RATES RECOMMENDED IN A SOIL REPORT FROM A QUALIFIED SOIL-TESTING AGENCY
- MULCH: SIZE AND TYPE AS INDICATED ON PLANS, FREE FROM DELETERIOUS MATERIALS AND SUITABLE AS A TOP DRESSING OF TREES AND SHRUBS. H. TREE STAKING AND GUYING
- STAKES: 6' LONG GREEN METAL T-POSTS. GUY AND TIE WIRE: ASTM A 641, CLASS 1, GALVANIZED-STEEL WIRE, 2-STRAND, TWISTED, 0.106 INCH DIAMETER.
- STRAP CHAFING GUARD: REINFORCED NYLON OR CANVAS AT LEAST 1-1/2 INCH WIDE, WITH GROMMETS TO PROTECT TREE STEEL EDGING: PROFESSIONAL STEEL EDGING, 14 GAUGE THICK X 4 INCHES WIDE, FACTORY PAINTED DARK GREEN.
- ACCEPTABLE MANUFACTURERS INCLUDE COL-MET OR APPROVED EQUAL. PRE-EMERGENT HERBICIDES: ANY GRANULAR, NON-STAINING PRE-EMERGENT HERBICIDE THAT IS LABELED FOR THE SPECIFIC ORNAMENTALS OR TURF ON WHICH IT WILL BE UTILIZED. PRE-EMERGENT HERBICIDES SHALL BE APPLIED PER THE MANUFACTURER'S LABELED RATES.

BEFORE STARTING WORK, THE LANDSCAPE CONTRACTOR SHALL VERIFY THAT THE GRADE OF ALL LANDSCAPE AREAS ARE WITHIN +/-0.1' OF FINISH GRADE. THE CONTRACTOR SHALL NOTIFY THE OWNER IMMEDIATELY SHOULD ANY DISCREPANCIES

- SOIL TESTING: a. AFTER FINISH GRADES HAVE BEEN ESTABLISHED, CONTRACTOR SHALL HAVE SOIL SAMPLES FROM THE PROJECT'S LANDSCAPE AREAS TESTED BY AN ESTABLISHED SOIL TESTING LABORATORY. EACH SAMPLE SUBMITTED TO THE LAB SHALL CONTAIN NO LESS THAN ONE QUART OF SOIL. TAKEN FROM BETWEEN THE SOIL SURFACE AND 6" DEPTH. IF NO SAMPLE LOCATIONS ARE INDICATED ON THE PLANS, THE CONTRACTOR SHALL TAKE A MINIMUM OF THREE SAMPLES FROM VARIOUS REPRESENTATIVE LOCATIONS FOR TESTING.
- THE CONTRACTOR SHALL HAVE THE SOIL TESTING LABORATORY PROVIDE RESULTS FOR THE FOLLOWING: SOIL TEXTURAL CLASS, GENERAL SOIL FERTILITY, pH, ORGANIC MATTER CONTENT, SALT (CEC), LIME, SODIUM ADSORPTION
- c. THE CONTRACTOR SHALL ALSO SUBMIT THE PROJECT'S PLANT LIST TO THE LABORATORY ALONG WITH THE SOIL
- d. THE SOIL REPORT PRODUCED BY THE LABORATORY SHALL CONTAIN RECOMMENDATIONS FOR THE FOLLOWING (AS APPROPRIATE): SEPARATE SOIL PREPARATION AND BACKFILL MIX RECOMMENDATIONS FOR GENERAL ORNAMENTAL PLANTS, XERIC PLANTS, TURF, AND NATIVE SEED, AS WELL AS PRE-PLANT FERTILIZER APPLICATIONS AND RECOMMENDATIONS FOR ANY OTHER SOIL RELATED ISSUES. THE REPORT SHALL ALSO PROVIDE A FERTILIZER PROGRAM FOR THE ESTABLISHMENT PERIOD AND FOR LONG-TERM MAINTENANCE.
- THE CONTRACTOR SHALL INSTALL SOIL AMENDMENTS AND FERTILIZERS PER THE SOILS REPORT RECOMMENDATIONS. ANY CHANGE IN COST DUE TO THE SOIL REPORT RECOMMENDATIONS, EITHER INCREASE OR DECREASE, SHALL BE SUBMITTED TO THE OWNER WITH THE REPORT.
- FOR BIDDING PURPOSES ONLY, THE SOIL PREPARATION SHALL CONSIST OF THE FOLLOWING: TURF: INCORPORATE THE FOLLOWING AMENDMENTS INTO THE TOP 8" OF SOIL BY MEANS OF ROTOTILLING AFTER
  - **CROSS-RIPPING** NITROGEN STABILIZED ORGANIC AMENDMENT - 4 CU. YDS. PER 1,000 S.F.

RATIO (SAR) AND BORON CONTENT

- PREPLANT TURF FERTILIZER (10-20-10 OR SIMILAR, SLOW RELEASE, ORGANIC) 15 LBS PER 1,000 S.F.
- "CLAY BUSTER" OR EQUAL USE MANUFACTURER'S RECOMMENDED RATE TREES, SHRUBS, AND PERENNIALS: INCORPORATE THE FOLLOWING AMENDMENTS INTO THE TOP 8" OF SOIL BY MEANS OF ROTOTILLING AFTER CROSS-RIPPING:
- NITROGEN STABILIZED ORGANIC AMENDMENT 4 CU. YDS. PER 1,000 S.F. 12-12-12 FERTILIZER (OR SIMILAR, ORGANIC, SLOW RELEASE) - 10 LBS. PER CU. YD.
- "CLAY BUSTER" OR EQUAL USE MANUFACTURER'S RECOMMENDED RATE
- IRON SULPHATE 2 LBS. PER CU. YD. IN THE CONTEXT OF THESE PLANS, NOTES, AND SPECIFICATIONS, "FINISH GRADE" REFERS TO THE FINAL ELEVATION OF THE
- SOIL SURFACE (NOT TOP OF MULCH) AS INDICATED ON THE GRADING PLANS. a. BEFORE STARTING WORK, THE LANDSCAPE CONTRACTOR SHALL VERIFY THAT THE ROUGH GRADES OF ALL LANDSCAPE AREAS ARE WITHIN +/-0.1' OF FINISH GRADE. SEE SPECIFICATIONS FOR MORE DETAILED INSTRUCTION ON
- TURF AREA AND PLANTING BED PREPARATION. CONSTRUCT AND MAINTAIN FINISH GRADES AS SHOWN ON GRADING PLANS, AND CONSTRUCT AND MAINTAIN SLOPES AS RECOMMENDED BY THE GEOTECHNICAL REPORT. ALL LANDSCAPE AREAS SHALL HAVE POSITIVE DRAINAGE AWAY FROM STRUCTURES AT THE MINIMUM SLOPE SPECIFIED IN THE REPORT AND ON THE GRADING PLANS, AND AREAS OF POTENTIAL PONDING SHALL BE REGRADED TO BLEND IN WITH THE SURROUNDING GRADES AND ELIMINATE PONDING
- THE LANDSCAPE CONTRACTOR SHALL DETERMINE WHETHER OR NOT THE EXPORT OF ANY SOIL WILL BE NEEDED, TAKING INTO ACCOUNT THE ROUGH GRADE PROVIDED. THE AMOUNT OF SOIL AMENDMENTS TO BE ADDED (BASED ON
- A SOIL TEST. PER SPECIFICATIONS), AND THE FINISH GRADES TO BE ESTABLISHED. ENSURE THAT THE FINISH GRADE IN SHRUB AREAS IMMEDIATELY ADJACENT TO WALKS AND OTHER WALKING SURFACES, AFTER INSTALLING SOIL AMENDMENTS, IS 3" BELOW THE ADJACENT FINISH SURFACE, IN ORDER TO ALLOW FOR PROPER MULCH DEPTH. TAPER THE SOIL SURFACE TO MEET FINISH GRADE, AS SPECIFIED ON THE GRADING
- PLANS, AT APPROXIMATELY 18" AWAY FROM THE WALKS. ENSURE THAT THE FINISH GRADE IN TURF AREAS IMMEDIATELY ADJACENT TO WALKS AND OTHER WALKING SURFACES, AFTER INSTALLING SOIL AMENDMENTS, IS 1" BELOW THE FINISH SURFACE OF THE WALKS. TAPER THE
- SOIL SURFACE TO MEET FINISH GRADE, AS SPECIFIED ON THE GRADING PLANS, AT APPROXIMATELY 18" AWAY FROM SHOULD ANY CONFLICTS AND/OR DISCREPANCIES ARISE BETWEEN THE GRADING PLANS, GEOTECHNICAL REPORT,
- THESE NOTES AND PLANS, AND ACTUAL CONDITIONS, THE CONTRACTOR SHALL IMMEDIATELY BRING SUCH ITEMS TO THE ATTENTION OF THE LANDSCAPE ARCHITECT, GENERAL CONTRACTOR, AND OWNER. ONCE SOIL PREPARATION IS COMPLETE, THE LANDSCAPE CONTRACTOR SHALL ENSURE THAT THERE ARE NO DEBRIS, TRASH, OR STONES LARGER THAN 1" REMAINING IN THE TOP 6" OF SOIL.

- B. SUBMITTALS . THE CONTRACTOR SHALL PROVIDE SUBMITTALS AND SAMPLES, IF REQUIRED, TO THE LANDSCAPE ARCHITECT, AND RECEIVE
- APPROVAL IN WRITING FOR SUCH SUBMITTALS BEFORE WORK COMMENCES SUBMITTALS SHALL INCLUDE PHOTOS OF PLANTS WITH A RULER OR MEASURING STICK FOR SCALE, PHOTOS OR SAMPLES OF ANY REQUIRED MULCHES, AND SOIL TEST RESULTS AND PREPARATION RECOMMENDATIONS FROM THE TESTING LAB (INCLUDING COMPOST AND FERTILIZER RATES AND TYPES, AND OTHER AMENDMENTS FOR TREE/SHRUB, TURF, AND SEED AREAS AS MAY BE SUBMITTALS SHALL ALSO INCLUDE MANUFACTURER CUT SHEETS FOR PLANTING ACCESSORIES SUCH AS TREE STAKES AND TIES,
- EDGING, AND LANDSCAPE FABRICS (IF ANY). WHERE MULTIPLE ITEMS ARE SHOWN ON A PAGE, THE CONTRACTOR SHALL CLEARLY INDICATE THE ITEM BEING CONSIDERED. GENERAL PLANTING
- REMOVE ALL NURSERY TAGS AND STAKES FROM PLANTS. EXCEPT IN AREAS TO BE PLANTED WITH ORNAMENTAL GRASSES, APPLY PRE-EMERGENT HERBICIDES AT THE MANUFACTURER'S RECOMMENDED RATE.
- TRENCHING NEAR EXISTING TREES a. CONTRACTOR SHALL NOT DISTURB ROOTS 1-1/2" AND LARGER IN DIAMETER WITHIN THE CRITICAL ROOT ZONE (CRZ) OF EXISTING TREES. AND SHALL EXERCISE ALL POSSIBLE CARE AND PRECAUTIONS TO AVOID INJURY TO TREE ROOTS. TRUNKS. AND BRANCHES. THE CRZ IS DEFINED AS A CIRCULAR AREA EXTENDING OUTWARD FROM THE TREE TRUNK. WITH A RADIUS EQUAL TO 1' FOR EVERY 1" OF TRUNK DIAMETER-AT-BREAST-HEIGHT (4.5' ABOVE THE AVERAGE GRADE AT THE TRUNK). b. ALL EXCAVATION WITHIN THE CRZ SHALL BE PERFORMED USING HAND TOOLS. NO MACHINE EXCAVATION OR TRENCHING OF
- ANY KIND SHALL BE ALLOWED WITHIN THE CRZ. ALTER ALIGNMENT OF PIPE TO AVOID TREE ROOTS 1-1/2" AND LARGER IN DIAMETER. WHERE TREE ROOTS 1-1/2" AND LARGER IN DIAMETER ARE ENCOUNTERED IN THE FIELD, TUNNEL UNDER SUCH ROOTS. WRAP EXPOSED ROOTS WITH SEVERAL LAYERS OF BURLAP AND KEEP MOIST. CLOSE ALL TRENCHES WITHIN THE CANOPY DRIP LINES WITHIN 24 HOURS.
- ALL SEVERED ROOTS SHALL BE HAND PRUNED WITH SHARP TOOLS AND ALLOWED TO AIR-DRY. DO NOT USE ANY SORT OF SEALERS OR WOUND PAINTS. TREE PLANTING 1. TREE PLANTING HOLES SHALL BE EXCAVATED TO MINIMUM WIDTH OF TWO TIMES THE WIDTH OF THE ROOTBALL, AND TO A DEPTH EQUAL TO THE DEPTH OF THE ROOTBALL LESS TWO TO FOUR INCHES.
- MAY HAVE BEEN CAUSED DURING THE EXCAVATION OF THE HOLE. FOR CONTAINER AND BOX TREES, TO REMOVE ANY POTENTIALLY GIRDLING ROOTS AND OTHER ROOT DEFECTS, THE CONTRACTOR SHALL SHAVE A 1" LAYER OFF OF THE SIDES AND BOTTOM OF THE ROOTBALL OF ALL TREES JUST BEFORE PLACING INTO THE

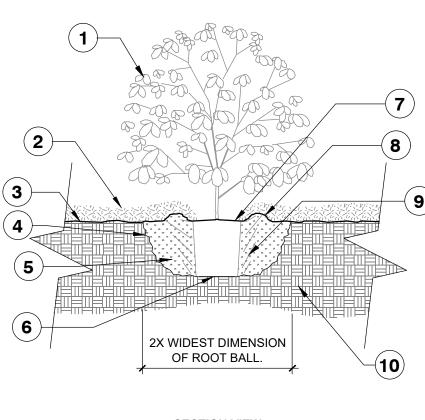
SCARIFY THE SIDES AND BOTTOM OF THE PLANTING HOLE PRIOR TO THE PLACEMENT OF THE TREE. REMOVE ANY GLAZING THAT

- PLANTING PIT. DO NOT "TEASE" ROOTS OUT FROM THE ROOTBALL. 4. INSTALL THE TREE ON UNDISTURBED SUBGRADE SO THAT THE TOP OF THE ROOTBALL IS TWO TO FOUR INCHES ABOVE THE
- BACKFILL THE TREE HOLE UTILIZING THE EXISTING TOPSOIL FROM ON-SITE. ROCKS LARGER THAN 1" DIA. AND ALL OTHER DEBRIS SHALL BE REMOVED FROM THE SOIL PRIOR TO THE BACKFILL. SHOULD ADDITIONAL SOIL BE REQUIRED TO ACCOMPLISH THIS TASK USE STORED TOPSOIL FROM ON-SITE OR IMPORT ADDITIONAL TOPSOIL FROM OFF-SITE AT NO ADDITIONAL COST TO THE OWNER. IMPORTED TOPSOIL SHALL BE OF SIMILAR TEXTURAL CLASS AND COMPOSITION IN THE ON-SITE SOIL 6. TREES SHALL NOT BE STAKED UNLESS LOCAL CONDITIONS (SUCH AS HEAVY WINDS OR SLOPES) REQUIRE STAKES TO KEEP TREES
- UPRIGHT. SHOULD STAKING BE REQUIRED, THE TOTAL NUMBER OF TREE STAKES (BEYOND THE MINIMUMS LISTED BELOW) WILL BE LEFT TO THE LANDSCAPE CONTRACTOR'S DISCRETION. SHOULD ANY TREES FALL OR LEAN, THE LANDSCAPE CONTRACTOR SHALL STRAIGHTEN THE TREE, OR REPLACE IT SHOULD IT BECOME DAMAGED. TREE STAKING SHALL ADHERE TO THE FOLLOWING **GUIDELINES:** a. 1"-2" TREES TWO STAKES PER TREE
- THREE STAKES PER TREE 2-1/2"-4" TREES TREES OVER 4" CALIPER GUY AS NEEDED
- MULTI-TRUNK TREES THREE STAKES PER TREE MINIMUM, QUANTITY AND POSITIONS AS NEEDED TO STABILIZE THE MULTI-TRUNK TREES THREE STAKES PER TREE MINIMUM, QUANTITY AND POSITIONS AS NEEDED TO STABILIZE THE
- UPON COMPLETION OF PLANTING, CONSTRUCT AN EARTH WATERING BASIN AROUND THE TREE. COVER THE INTERIOR OF THE TREE RING WITH THE WEED BARRIER CLOTH AND TOPDRESS WITH MULCH (TYPE AND DEPTH PER PLANS). SHRUB, PERENNIAL, AND GROUNDCOVER PLANTING
- DIG THE PLANTING HOLES TWICE AS WIDE AND 2" LESS DEEP THAN EACH PLANT'S ROOTBALL. INSTALL THE PLANT IN THE HOLE. BACKFILL AROUND THE PLANT WITH SOIL AMENDED PER SOIL TEST RECOMMENDATIONS. 2. INSTALL THE WEED BARRIER CLOTH, OVERLAPPING IT AT THE ENDS. UTILIZE STEEL STAPLES TO KEEP THE WEED BARRIER CLOTH
- IN PLACE. 3. WHEN PLANTING IS COMPLETE, INSTALL MULCH (TYPE AND DEPTH PER PLANS) OVER ALL PLANTING BEDS, COVERING THE ENTIRE PLANTING AREA.
- SOD VARIETY TO BE AS SPECIFIED ON THE LANDSCAPE PLAN.
- LAY SOD WITHIN 24 HOURS FROM THE TIME OF STRIPPING. DO NOT LAY IF THE GROUND IS FROZEN. LAY THE SOD TO FORM A SOLID MASS WITH TIGHTLY FITTED JOINTS. BUTT ENDS AND SIDES OF SOD STRIPS - DO NOT OVERLAP. STAGGER STRIPS TO OFFSET JOINTS IN ADJACENT COURSES.
- ROLL THE SOD TO ENSURE GOOD CONTACT OF THE SOD'S ROOT SYSTEM WITH THE SOIL UNDERNEATH. WATER THE SOD THOROUGHLY WITH A FINE SPRAY IMMEDIATELY AFTER PLANTING TO OBTAIN AT LEAST SIX INCHES OF PENETRATION INTO THE SOIL BELOW THE SOD.
- INSTALL MULCH TOPDRESSING, TYPE AND DEPTH PER MULCH NOTE, IN ALL PLANTING AREAS AND TREE RINGS. DO NOT INSTALL MULCH WITHIN 6" OF TREE ROOT FLARE AND WITHIN 24" OF HABITABLE STRUCTURES, EXCEPT AS MAY BE NOTED
- ON THESE PLANS. MULCH COVER WITHIN 6" OF CONCRETE WALKS AND CURBS SHALL NOT PROTRUDE ABOVE THE FINISH SURFACE OF THE WALKS AND CURBS. MULCH COVER WITHIN 12" OF WALLS SHALL BE AT LEAST 3" LOWER THAN THE TOP OF WALL. DURING LANDSCAPE PREPARATION AND PLANTING, KEEP ALL PAVEMENT CLEAN AND ALL WORK AREAS IN A NEAT, ORDERLY
- DISPOSED LEGALLY OF ALL EXCAVATED MATERIALS OFF THE PROJECT SITE. INSPECTION AND ACCEPTANCE
- UPON COMPLETION OF THE WORK, THE LANDSCAPE CONTRACTOR SHALL PROVIDE THE SITE CLEAN, FREE OF DEBRIS AND TRASH, AND SUITABLE FOR USE AS INTENDED. THE LANDSCAPE CONTRACTOR SHALL THEN REQUEST AN INSPECTION BY THE OWNER TO DETERMINE FINAL ACCEPTABILITY.
- WHEN THE INSPECTED PLANTING WORK DOES NOT COMPLY WITH THE CONTRACT DOCUMENTS. THE LANDSCAPE CONTRACTOR SHALL REPLACE AND/OR REPAIR THE REJECTED WORK TO THE OWNER'S SATISFACTION WITHIN 24 HOURS. THE LANDSCAPE MAINTENANCE PERIOD WILL NOT COMMENCE UNTIL THE LANDSCAPE WORK HAS BEEN RE-INSPECTED BY THE OWNER AND FOUND TO BE ACCEPTABLE. AT THAT TIME, A WRITTEN NOTICE OF FINAL ACCEPTANCE WILL BE ISSUED BY THE OWNER, AND THE MAINTENANCE AND GUARANTEE PERIODS WILL COMMENCE.
- LANDSCAPE MAINTENANCE THE LANDSCAPE CONTRACTOR SHALL BE RESPONSIBLE FOR THE MAINTENANCE OF ALL WORK SHOWN ON THESE PLANS FOR 90 DAYS BEYOND FINAL ACCEPTANCE OF ALL LANDSCAPE WORK BY THE OWNER. LANDSCAPE MAINTENANCE SHALL INCLUDE WEEKLY SITE VISITS FOR THE FOLLOWING ACTIONS (AS APPROPRIATE): PROPER PRUNING RESTAKING OF TREES. RESETTING OF PLANTS. THAT HAVE SETTLED, MOWING AND AERATION OF LAWNS, WEEDING, TREATING FOR INSECTS AND DISEASES, REPLACEMENT OF MULCH, REMOVAL OF LITTER, REPAIRS TO THE IRRIGATION SYSTEM DUE TO FAULTY PARTS AND/OR WORKMANSHIP, AND THE APPROPRIATE WATERING OF ALL PLANTINGS. THE LANDSCAPE CONTRACTOR SHALL MAINTAIN THE IRRIGATION SYSTEM IN PROPER WORKING ORDER, WITH SCHEDULING ADJUSTMENTS BY SEASON TO MAXIMIZE WATER CONSERVATION. SHOULD SEEDED AND/OR SODDED AREAS NOT BE COVERED BY AN AUTOMATIC IRRIGATION SYSTEM, THE LANDSCAPE
- CONTRACTOR SHALL BE RESPONSIBLE FOR WATERING THESE AREAS AND OBTAINING A FULL, HEALTHY STAND OF PLANTS AT NO ADDITIONAL COST TO THE OWNER. 3. TO ACHIEVE FINAL ACCEPTANCE AT THE END OF THE MAINTENANCE PERIOD, ALL OF THE FOLLOWING CONDITIONS MUST OCCUR: THE LANDSCAPE SHALL SHOW ACTIVE, HEALTHY GROWTH (WITH EXCEPTIONS MADE FOR SEASONAL DORMANCY). ALL PLANTS NOT MEETING THIS CONDITION SHALL BE REJECTED AND REPLACED BY HEALTHY PLANT MATERIAL PRIOR TO FINAL
- ALL HARDSCAPE SHALL BE CLEANED PRIOR TO FINAL ACCEPTANCE. SODDED AREAS MUST BE ACTIVELY GROWING AND MUST REACH A MINIMUM HEIGHT OF 1 1/2 INCHES BEFORE FIRST
- MOWING. BARE AREAS LARGER THAN TWELVE SQUARE INCHES MUST BE RESODDED (AS APPROPRIATE) PRIOR TO FINAL ACCEPTANCE. ALL SODDED TURF SHALL BE NEATLY MOWED. WARRANTY PERIOD, PLANT GUARANTEE AND REPLACEMENTS
- THE LANDSCAPE CONTRACTOR SHALL GUARANTEE ALL TREES, SHRUBS, PERENNIALS, SOD, AND IRRIGATION SYSTEMS FOR A PERIOD OF ONE YEAR FROM THE DATE OF THE OWNER'S FINAL ACCEPTANCE (90 DAYS FOR ANNUAL PLANTS). THE CONTRACTOR SHALL REPLACE, AT HIS OWN EXPENSE AND TO THE SATISFACTION OF THE OWNER, ANY PLANTS WHICH DIE IN THAT TIME, OR REPAIR ANY PORTIONS OF THE IRRIGATION SYSTEM WHICH OPERATE IMPROPERLY.

2. AFTER THE INITIAL MAINTENANCE PERIOD AND DURING THE GUARANTEE PERIOD, THE LANDSCAPE CONTRACTOR SHALL ONLY BE

RESPONSIBLE FOR REPLACEMENT OF PLANTS WHEN PLANT DEATH CANNOT BE ATTRIBUTED DIRECTLY TO OVERWATERING OR

OTHER DAMAGE BY HUMAN ACTIONS. PROVIDE A MINIMUM OF (2) COPIES OF RECORD DRAWINGS TO THE OWNER UPON COMPLETION OF WORK. A RECORD DRAWING IS A RECORD OF ALL CHANGES THAT OCCURRED IN THE FIELD AND THAT ARE DOCUMENTED THROUGH CHANGE ORDERS, ADDENDA, OR CONTRACTOR/CONSULTANT DRAWING MARKUPS.



## SECTION VIEW

1. SHRUBS SHALL BE OF QUALITY PRESCRIBED IN THE ROOT **OBSERVATIONS DETAIL AND SPECIFICATIONS** 2. SEE SPECIFICATIONS FOR FURTHER REQUIREMENTS RELATED

SHRUB PLANTING

TO THIS DETAIL.

000-PL-02

(1) SHRUB.

(2) 4" LAYER OF MULCH. NO

(4) SLOPE SIDES OF LOOSENED

TURN THE SOIL TO REDUCE

THE COMPACTION TO THE

AREA AND DEPTH SHOWN.

(6) ROOT BALL RESTS ON EXISTING

OR RECOMPACTED SOIL.

8) 4" HIGH X 8" WIDE ROUND -

TOPPED SOIL BERM ABOVE

AT ROOT BALL PERIPHERY.

9 PRIOR TO MULCHING, LIGHTLY

BALL IN 6" LIFTS TO PLACE

SHRUB. DO NOT OVER

ROOT BALL SURFACE SHALL BE

ROOT BALL. BERM SHALL BEGIN

TAMP SOIL AROUND THE ROOT

COMPACT. WHEN THE PLANTING

HOLE HAS BEEN BACKFILLED,

POUR WATER AROUND THE

ROOT BALL TO SETTLE THE

CONSTRUCTED AROUND THE

(5) LOOSENED SOIL. DIG AN

(3) FINISHED GRADE.

(**7**) ROOT BALL

SOIL.

DISTANCE PER PLAN

24" MIN. TO EDGE

OF MATURE

CANOPY

(10) EXISTING SOIL.

MORE THAN 1" OF MULCH ON TOP OF ROOT BALL. (SEE SPECS FOR MULCH).

**OPEN LANDSCAPE** 

(1) TYPICAL WALKWAY OR PAVING.

( **3** ) LINEAR ROOT BARRIER MATERIAL

SEE PLANTING NOTES FOR TYPE

AND MANUFACTURER. INSTALL PER

MANUFACTURER'S SPECIFICATIONS.

(2) TREE TRUNK.

(4) TREE CANOPY.

INSTALL ROOT BARRIERS NEAR ALL NEWLY-PLANTED

TREES THAT ARE LOCATED WITHIN FIVE (5) FEET OF

2) BARRIERS SHALL BE LOCATED IMMEDIATELY ADJACENT

COMPLETELY ENCIRCLE THE ROOTBALL

TO HARDSCAPE. UNDER NO CIRCUMSTANCES SHALL

THE CONTRACTOR USE ROOT BARRIERS OF A TYPE THAT

PAVING OR CURBS.

(5) TYPICAL PLANTING AREA.

 $(oldsymbol{6})$  TYPICAL CURB AND GUTTER

000-PL-09

000-SU-12

TEXAS REGISTRATION #14199

<

26

ERIN

PIN PIN

Z

(3) MULCH, TYPE AND DEPTH PER PLANS.

(4) FINISH GRADE.

BOTTOM OF EDGING SHALL BE BURIED A MINIMUM OF 1" BELOW FINISH GRADE. TOP OF MULCH SHALL BE 1" LOWER THAN TOP OF EDGING.

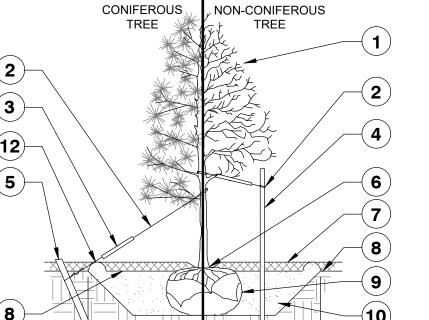
4. STEEL EDGING SHOULD BE SMOOTH & CONSISTENT AT CURVES & SHOULD JOIN AT 90 DEGREE ANGLES UNLESS OTHERWISE NOTED.



(1) CURB.

(2) MULCH LAYER.

(4) TURF (WHERE SHOWN ON PLAN).



3X ROOTBALL DIA.

PREVAILING

WINDS

STAKING EXAMPLES (PLAN VIEW)

TREE PLANTING

PREVAILING

WINDS

(1) TREE CANOPY. (2) CINCH-TIES (24" BOX/2" CAL. TREES AND SMALLER) OR 12 GAUGE

000-PL-11

(4) GREEN STEEL T-POSTS. EXTEND POSTS 12" MIN. INTO UNDISTURBED SOIL

GALVANIZED WIRE WITH NYLON TREE STRAPS AT TREE AND STAKE (36"

(5) PRESSURE-TREATED WOOD DEADMAN, TWO PER TREE (MIN.). BURY OUTSIDE OF PLANTING PIT AND 18" MIN. INTO UNDISTURBED SOIL.

(7) MULCH, TYPE AND DEPTH PER PLANS. DO NOT PLACE MULCH WITHIN 6" OF

(8) FINISH GRADE.

(9) ROOT BALL.

(10) BACKFILL. AMEND AND FERTILIZE ONLY AS RECOMMENDED IN SOIL FERTILITY ANALYSIS.

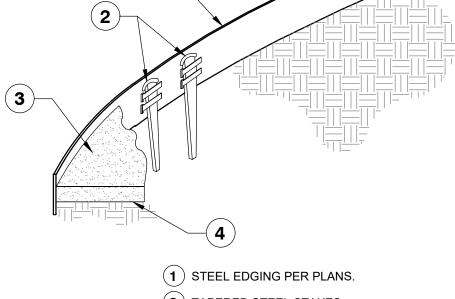
(11) UNDISTURBED NATIVE SOIL.

SCARIFY SIDES OF PLANTING PIT PRIOR TO SETTING TREE. REMOVE EXCESS SOIL APPLIED ON TOP OF THE ROOTBALL THAT COVERS THE ROOT FLARE. THE PLANTING HOLE DEPTH SHALL BE SUCH THAT THE ROOTBALL RESTS ON UNDISTURBED SOIL, AND THE ROOT FLARE IS 2"-4" ABOVE FINISH GRADE. 3. FOR B&B TREES, CUT OFF BOTTOM 1/3 OF WIRE BASKET BEFORE PLACING TREE IN HOLE. CUT OFF AND REMOVE REMAINDER OF BASKET AFTER TREE IS SET IN HOLE. REMOVE ALL NYLON TIES, TWINE, ROPE, AND OTHER PACKING MATERIAL. REMOVE AS MUCH BURLAP FROM AROUND ROOTBALL AS IS PRACTICAL. REMOVE ALL NURSERY STAKES AFTER PLANTING.

TREES UPRIGHT. STAKING SHALL BE TIGHT ENOUGH TO PREVENT TRUNK FROM BENDING, BUT LOOSE ENOUGH TO ALLOW SOME TRUNK MOVEMENT IN WIND. 6. FOR TREES 36" BOX/2.5" CAL. AND LARGER, USE THREE STAKES OR DEADMEN (AS

APPROPRIATE), SPACED EVENLY AROUND TREE.

000-PL-06



(**2** )TAPERED STEEL STAKES

INSTALL EDGING SO THAT STAKES WILL BE ON INSIDE OF PLANTING BED.



BOX/2.5" CAL. TREES AND LARGER). SECURE TIES OR STRAPS TO TRUNK JUST ABOVE LOWEST MAJOR BRANCHES. (3) 24" X 3/4" P.V.C. MARKERS OVER WIRES.

(6) TRUNK FLARE.

(12) 4" HIGH EARTHEN WATERING BASIN.

TREES SHALL NOT BE STAKED UNLESS LOCAL CONDITIONS REQUIRE STAKES TO KEEP

National Presence. Local Expertise.

**EVERGREEN DESIGN GROUP** 800 680 6630 www.evergreendesigngroup.con LANDSCAPE ARCHITECTURE LAND PLANNING · IRRIGATION DESIGN

LANDSCAPE

**DETAILS AND** 

**SPECIFICATIONS** 

SHEET



EXISTING TREE LEGEND

5XXX Non-Protected Trees

5XXX Primary Trees - 1:1 Replacement Ratio

5XXX Secondary Trees - 0.5 Replacement Ratio

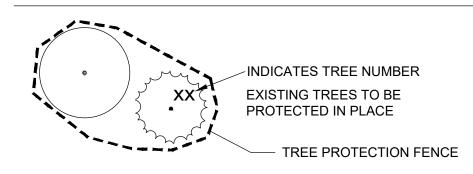
## TREE INVENTORY

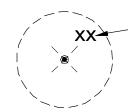
IKEEII	NVENTORY			
TREE ID	SPECIES	DBH	STATUS	MITIGATION
5265	HACKBERRY	16	REMAIN	
5266 CEDAR		10	REMAIN	
5267	CEDAR	10	REMAIN	
5268	CEDAR	8	REMAIN	
5269	HACKBERRY	10	REMAIN	
5271	CEDAR	10	REMAIN	
5372	HACKBERRY	10	REMAIN	
5273	HACKBERRY	14	REMAIN	
5274	HACKBERRY	8	REMAIN	
5275	CREPE MYRTLE	10	REMAIN	
5276	CREPE MYRTLE	10	REMAIN	
5277	CREPE MYRTLE	10	REMAIN	
5278	CREPE MYRTLE	10	REMAIN	
5279	CREPE MYRTLE	10	REMAIN	
5280	CREPE MYRTLE	10	REMAIN	
5281	CEDAR	6	REMOVE	YES 4" TREE
5282	CEDAR	8	REMAIN	
5283	HACKBERRY	8	REMOVE	NO
5284	HACKBERRY	14	REMAIN	
		·	·	·

# TREE PROTECTION GENERAL NOTES

- (A) PRIOR TO THE LAND CLEARING STAGE OF DEVELOPMENT, THE CONTRACTOR SHALL CLEARLY MARK ALL PROTECTED TREES FOR WHICH A TREE REMOVAL PERMIT HAS NOT BEEN ISSUED AND SHALL ERECT BARRIERS FOR THE PROTECTION OF THE TREES ACCORDING TO THE FOLLOWING:
   (1) AROUND AN AREA AT OR GREATER THAN A SIX-FOOT RADIUS OF ALL SPECIES OF MANGROVES AND PROTECTED
- CABBAGE PALMS;
  (2) AROUND AN AREA AT OR GREATER THAN THE FULL DRIPLINE OF ALL PROTECTED NATIVE PINES;
- (3) AROUND AN AREA AT OR GREATER THAN TWO-THIRDS OF THE DRIPLINE OF ALL OTHER PROTECTED SPECIES.
   (B) NO PERSON SHALL ATTACH ANY SIGN, NOTICE OR OTHER OBJECT TO ANY PROTECTED TREE OR FASTEN ANY WIRES, CABLES, NAILS OR SCREWS TO ANY PROTECTED TREE IN ANY MANNER THAT COULD PROVE HARMFUL TO THE PROTECTED TREE, EXCEPT AS NECESSARY IN CONJUNCTION WITH ACTIVITIES IN THE PUBLIC INTEREST.
- (C) DURING THE CONSTRUCTION STAGE OF DEVELOPMENT, THE CONTRACTOR SHALL NOT CAUSE OR PERMIT THE CLEANING OF EQUIPMENT OR MATERIAL WITHIN THE OUTSIDE PERIMETER OF THE CROWN (DRIPLINE) OR ON THE NEARBY GROUND OF ANY TREE OR GROUP OF TREES WHICH IS TO BE PRESERVED. WITHIN THE OUTSIDE PERIMETER OF THE CROWN (DRIPLINE) OF ANY TREE OR ON NEARBY GROUND, THE CONTRACTOR SHALL NOT CAUSE OR PERMIT STORAGE OF BUILDING MATERIAL AND/OR EQUIPMENT, OR DISPOSAL OF WASTE MATERIAL SUCH AS PAINTS, OIL, SOLVENTS, ASPHALT, CONCRETE, MORTAR OR ANY OTHER MATERIAL HARMFUL TO THE LIFE OF THE TREE.
- (D) NO PERSON SHALL PERMIT ANY UNNECESSARY FIRE OR BURNING WITHIN 30 FEET OF THE DRIPLINE OF A PROTECTED
- TREE.
  (E) ANY LANDSCAPING ACTIVITIES WITHIN THE BARRIER AREA SHALL BE ACCOMPLISHED WITH HAND LABOR.
- (F) PRIOR TO ISSUING A CERTIFICATE OF OCCUPANCY OR COMPLIANCE FOR ANY DEVELOPMENT, BUILDING OR STRUCTURE, ALL TREES DESIGNATED TO BE PRESERVED THAT WERE DESTROYED DURING CONSTRUCTION SHALL BE REPLACED BY THE CONTRACTOR WITH TREES OF EQUIVALENT DIAMETER AT BREAST HEIGHT TREE CALIPER AND OF THE SAME SPECIES AS SPECIFIED BY THE COUNTY ADMINISTRATOR, BEFORE OCCUPANCY OR USE, UNLESS APPROVAL FOR THEIR REMOVAL HAS BEEN GRANTED UNDER PERMIT.
- (G) THE COUNTY ADMINISTRATOR MAY CONDUCT PERIODIC INSPECTIONS OF THE SITE DURING LAND CLEARANCE AND
- (H) IF, IN THE OPINION OF THE COUNTY ADMINISTRATOR, DEVELOPMENT ACTIVITIES WILL SO SEVERELY STRESS SLASH PINES OR ANY OTHER PROTECTED TREE SUCH THAT THEY ARE MADE SUSCEPTIBLE TO INSECT ATTACK, PREVENTATIVE SPRAYING OF THESE TREES BY THE CONTRACTOR MAY BE REQUIRED.

# LEGEND





✓INDICATES TREE NUMBE EXISTING TREE TO BE REMOVED

NOTE: TREE PROTECTION FOR ANY PRESERVED OR RELOCATED TREES MUST BE PROVIDED PER DETAILS AND SPECIFICATIONS ON SHEET TD-2. THESE MUST BE UP PRIOR TO THE COMMENCEMENT OF ANY WORK AND MAINTAINED THROUGHOUT CONSTRUCTION.

NOTE: ALL TREE TRIMMING MUST BE APPROVED BY THE OWNER AND LOCAL JURISDICTION PRIOR TO COMMENCEMENT OF WORK. ALL TREE TRIMMING MUST BE DONE BY AN ISA CERTIFIED ARBORIST IN ACCORDANCE WITH LOCAL TREE PRESERVATION ORDINANCE.

TREE DISPOSITION PLAN



DESIGN:
DRAWN:
CHECKED:
DATE: 04
SHEET

TD-1

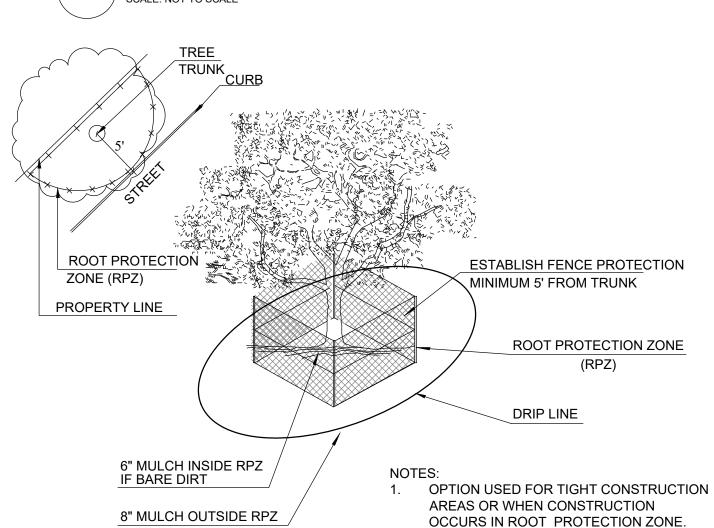
SOLVIE OF TELL

AY

ROCKWALL STORAG EXPANSION 2398 TX-276 ROCKWALL, TX 75032 1. THE FENCING LOCATION SHOWN ABOVE IS DIAGRAMMATIC ONLY AND WILL CONFORM TO THE DRIP LINE AND BE LIMITED TO PROJECT BOUNDARY. WHERE MULTIPLE ADJACENT TREES WILL BE ENCLOSED BY FENCING, THE FENCING

SHALL BE CONTINUOUS AROUND ALL TREES. 2. FOR ACCEPTABLE FENCING MATERIALS SEE SPECIFICATIONS.

TREE PROTECTION FENCE SCALE: NOT TO SCALE



TREE PROTECTION FENCE - TIGHT CONSTRUCTION SCALE: NOT TO SCALE

FOR ACCEPTABLE FENCING MATERIALS

SEE SPECIFICATIONS.

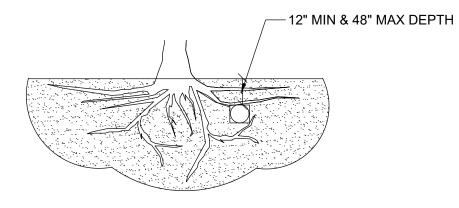
TREES THAT ARE MARKED TO BE PRESERVED ON A SITE PLAN AND FOR WHICH UTILITIES MUST PASS TROUGH THEIR ROOT PROTECTION ZONES MAY REQUIRE TUNNELING AS OPPOSED TO OPEN TRENCHES. THE DECISION TO TUNNEL WILL BE DETERMINED ON A CASE BY CASE BASIS BY THE ENGINEER.

AND UNDER DRIP LINE AS MINIMAL

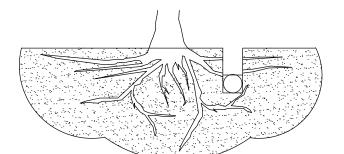
PROTECTION FOR ROOTS FROM

CONSTRUCTION ACTIVITIES

TUNNELS SHALL BE DUG THROUGH THE ROOT PROTECTION ZONE IN ORDER TO MINIMIZE ROOT DAMAGE.



TUNNEL TO MINIMIZE ROOT DAMAGE (TOP) AS OPPOSED TO SURFACE-DUG TRENCHES IN ROOT PROTECTION ZONE WHEN THE 5' MINIMUM DISTANCE FROM TRUNK CAN NOT BE ACHIEVED.



OPEN TRENCHING MAY BE USED IF EXPOSED TREE ROOTS DO NOT

EXCEED 3" OR ROOTS CAN BE BENT BACK.

1. RETENTION AREAS WILL BE SET AS PART OF THE REVIEW PROCESS AND PRE-CONSTRUCTION MEETING.

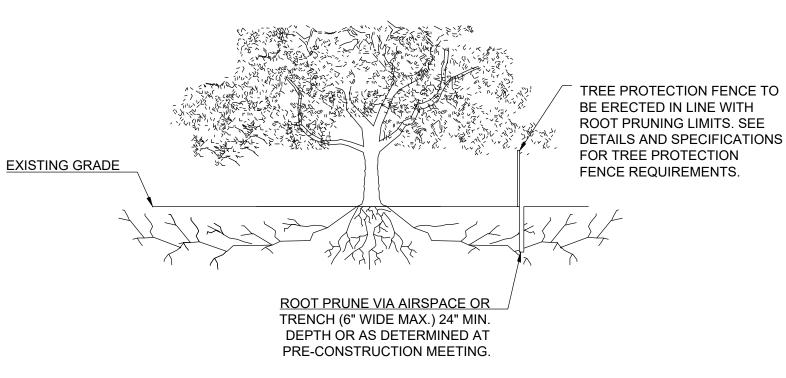
BOUNDARIES OF RETENTION AREAS MUST BE STAKED AT THE PRE-CONSTRUCTION MEETING AND FLAGGED PRIOR TO ROOT PRUNING.

EXACT LOCATION OF ROOT PRUNING SHALL BE DETERMINED IN THE FIELD IN COORDINATION WITH THE FORESTRY INSPECTOR

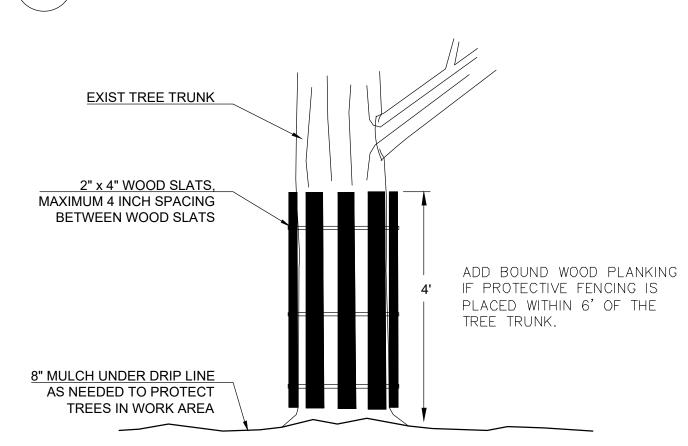
4. TRENCH SHOULD BE IMMEDIATELY BACKFILLED WITH EXCAVATED SOIL OR OTHER ORGANIC SOIL AS SPECIFIED PER PLAN OR BY THE FORESTRY INSPECTOR. ROOTS SHALL BE CLEANLY CUT USING VIBRATORY KNIFE OR OTHER ACCEPTABLE EQUIPMENT. ROT PRUNING METHODS AND MEANS MUST BE IN ACCORDANCE WITH ANSI STANDARD A3000.

6. ALL PRUNING MUST BE EXECUTED AT LOD SHOWN ON PLANS OR AS AUTHORIZED IN WRITING BY THE FORESTRY INSPECTOR.

SUPPLEMENTAL WATERING MAY BE REQUIRED FOR ROOT PRUNED TREES THROUGHOUT THE GROWING SEASON DURING CONSTRUCTION AND SUBSEQUENT WARRANTY AND MAINTENANCE PERIOD.



ROOT PRUNING DETAIL SCALE: NOT TO SCALE



IN SITUATIONS WHERE A PRESERVED TREE REMAINS IN IMMEDIATE AREA OF INTENDED CONSTRUCTION AND THE CITY FORESTER DETERMINES THE TREE BARK TO BE IN DANGER OF DAMAGE BY DEVELOPMENT ACTIVITIES, THE CONTRACTOR OR SUBCONTRACTOR SHALL PROTECT THE TREE BY WRAPPING TREE TRUNK WITH 2" x 4" STUDS AND ROPE OR BAND IN PLACE AS NEEDED TO PROTECT TREE BARK IN WORK AREAS.

TREE BARK PROTECTION SCALE: NOT TO SCALE

## TREE PROTECTION SPECIFICATIONS

1. FABRIC: 4 FOOT HIGH ORANGE PLASTIC FENCING AS SHOWN ON THE PLANS AND SHALL BE WOVEN WITH 2 INCH MESH OPENINGS SUCH THAT IN A VERTICAL DIMENSION OF 23 INCHES ALONG THE DIAGONALS OF THE OPENINGS THERE SHALL BE AT LEAST 7 MESHES.

POSTS: POSTS SHALL BE A MINIMUM OF 72 INCHES LONG AND STEEL 'T' SHAPED WITH A MINIMUM WEIGHT OF 1.3 POUNDS PER LINEAR FOOT.

TIE WIRE: WIRE FOR ATTACHING THE FABRIC TO THE T-POSTS SHALL BE NOT LESS THAN NO. 12 GAUGE GALVANIZED WIRE,

4. USED MATERIALS: PREVIOUSLY-USED MATERIALS, MEETING THE ABOVE REQUIREMENTS AND WHEN APPROVED BY THE OWNER, MAY BE USED.

### **CONSTRUCTION METHODS**

ALL TREES AND SHRUBS SHOWN TO REMAIN WITHIN THE PROXIMITY OF THE CONSTRUCTION SITE SHALL BE PROTECTED PRIOR TO BEGINNING ANY DEVELOPMENT ACTIVITY.

2. EMPLOY THE SERVICES OF AN ISA (INTERNATIONAL SOCIETY OF ARBORICULTURE) CERTIFIED ARBORIST AND OBTAIN ALL REQUIRED PERMITS TO PRUNE THE EXISTING TREES FOR CLEANING, RAISING AND THINNING, AS MAY BE REQUIRED.

PROTECTIVE FENCING SHALL BE ERECTED OUTSIDE THE CRITICAL ROOT ZONE (CRZ, EQUAL TO 1' FROM THE TRUNK FOR EVERY 1" OF DBH) AT LOCATIONS SHOWN IN THE PLANS OR AS DIRECTED BY THE LANDSCAPE CONSULTANT AND/OR CITY ARBORIST, AND IN ACCORDANCE WITH THE DETAILS SHOWN ON THE PLANS. FENCING SHALL BE MAINTAINED AND REPAIRED BY THE CONTRACTOR DURING SITE CONSTRUCTION. TREES IN CLOSE PROXIMITY SHALL BE FENCED TOGETHER, RATHER THAN

PROTECTIVE FENCE LOCATIONS IN CLOSE PROXIMITY TO STREET INTERSECTIONS OR DRIVES SHALL ADHERE TO THE APPLICABLE JURISDICTION'S SIGHT DISTANCE CRITERIA.

5. THE PROTECTIVE FENCING SHALL BE ERECTED BEFORE SITE WORK COMMENCES AND SHALL REMAIN IN PLACE DURING THE ENTIRE CONSTRUCTION PHASE.

6. THE INSTALLATION POSTS SHALL BE PLACED EVERY 6 FEET ON CENTER AND EMBEDDED TO 18 INCHES DEEP. MESH FABRIC SHALL BE ATTACHED TO THE INSTALLATION POSTS BY THE USE OF SUFFICIENT WIRE TIES TO SECURELY FASTEN THE FABRIC TO THE T-POSTS TO HOLD THE FABRIC IN A STABLE AND UPRIGHT POSITION.

a. DO NOT CLEAR, FILL OR GRADE IN THE CRZ OF ANY TREE.

b. DO NOT STORE, STOCKPILE OR DUMP ANY JOB MATERIAL, SOIL OR RUBBISH UNDER THE SPREAD OF THE TREE BRANCHES.

c. DO NOT PARK OR STORE ANY EQUIPMENT OR SUPPLIES UNDER THE

d. DO NOT SET UP ANY CONSTRUCTION OPERATIONS UNDER THE TREE CANOPY (SUCH AS PIPE CUTTING AND THREADING, MORTAR MIXING, PAINTING OR LUMBER CUTTING).

e. DO NOT NAIL OR ATTACH TEMPORARY SIGNS METERS. SWITCHES. WIRES, BRACING OR ANY OTHER ITEM TO THE TREES.

# TREE RELOCATION GUIDELINES

1. TREES SHALL NOT BE UNNECESSARILY DAMAGED DURING REMOVAL, TRANSPORT OR REPLANTING OF THE TREE.

2. IF THE TREE HAS A DORMANT PERIOD, THEY SHOULD BE TRANSPLANTED DURING THAT TIME. TREES SHOULD NOT BE TRANSPLANTED DURING PERIODS OF STRONG WINDS, DRY WINTER WINDS OR DURING DROUGHT. 3. ADEQUATE SPACES FOR ROOT AND CROWN DEVELOPMENT SHALL BE

PROVIDED. 4. TREES SHALL BE ROOT AND CANOPY PRUNED IN ACCORDANCE WITH

SOUND ARBORICULTURAL STANDARDS PRIOR TO TRANSPLANTING. 5. DURING AND FOLLOWING TRANSPLANTING, THE ROOT BALL AND TRUNK SHALL BE PROTECTED. THE ROOT BALL MUST BE KEPT MOIST AT ALL

6. TRANSPLANTED TREES SHALL BE BRACED FOR A MINIMUM OF ONE (1)

7. TRANSPLANTED TREES SHALL NOT BE FERTILIZED AT PLANTING TIME, BUT SHALL BE WATERED SUFFICIENTLY UNTIL THE TREE GROWTH IS REESTABLISHED.

8. ALL CROWN PRUNING SHALL BE DONE IN ACCORDANCE WITH "THE AMERICAN NATIONAL STANDARDS INSTITUTE A-300, TREE SHRUB AND OTHER WOODY PLANT MAINTENANCE-STANDARD PRACTICES", AND "Z-133.1 PRUNING, REPAIRING, MAINTAINING AND REMOVING TREES, AND CUTTING BRUSH-SAFETY REQUIREMENTS" OR PALM PRUNING IN ACCORDANCE WITH THE STANDARDS IN, RICHARD HARRIS, "ARBORICULTURE INTEGRATED MANAGEMENT OF LANDSCAPE TREES, SHRUBS AND VINES", AS AMENDED.

9. CONTRACTOR IS RESPONSIBLE FOR REGULAR WATERING AND MAINTENANCE OF TRANSPLANTED TREES DURING STORAGE PERIOD.

f. DO NOT PERMIT RUNOFF FROM WASTE MATERIALS INCLUDING SOLVENTS, CONCRETE WASHOUTS, ASPHALT TACK COATS (MC-30 OIL), ETC. TO ENTER THE CRZ. BARRIERS ARE TO BE PROVIDED TO PREVENT SUCH RUNOFF SUBSTANCES FROM ENTERING THE CRZ WHENEVER POSSIBLE, INCLUDING IN AN AREA WHERE RAIN OR SURFACE WATER COULD CARRY SUCH MATERIALS TO THE ROOT

8. ROUTE UNDERGROUND UTILITIES TO AVOID THE CRZ. IF DIGGING IS UNAVOIDABLE, BORE UNDER THE ROOTS, OR HAND DIG TO AVOID SEVERING THEM.

9. WHERE EXCAVATION IN THE VICINITY OF TREES MUST OCCUR, SUCH AS FOR IRRIGATION INSTALLATION, PROCEED WITH CAUTION, AND USING

10. THE CONTRACTOR SHALL NOT CUT ROOTS LARGER THAN ONE INCH IN DIAMETER WHEN EXCAVATION OCCURS NEAR EXISTING TREES. ALL ROOTS LARGER THAN ONE INCH IN DIAMETER ARE TO BE CUT CLEANLY. FOR OAKS ONLY, ALL WOUNDS SHALL BE PAINTED WITH WOUND SEALER

PROTECTED ROOT ZONE AREAS BY HAND.

12. TREES DAMAGED OR KILLED DUE TO CONTRACTOR'S NEGLIGENCE DURING CONSTRUCTION SHALL BE MITIGATED AT THE CONTRACTOR'S EXPENSE AND TO THE PROJECT OWNER'S AND LOCAL JURISDICTION'S

13. ANY TREE REMOVAL SHALL BE APPROVED BY THE OWNER AND LOCAL JURISDICTION PRIOR TO ITS REMOVAL, AND THE CONTRACTOR SHALL HAVE ALL REQUIRED PERMITS FOR SUCH ACTIVITIES.

14. COVER EXPOSED ROOTS AT THE END OF EACH DAY WITH SOIL, MULCH OR

15. IN CRITICAL ROOT ZONE AREAS THAT CANNOT BE PROTECTED DUING CONSTRUCTION AND WHERE HEAVY TRAFFIC IS ANTICIPATED, COVER THE SOIL WITH EIGHT INCHES OF ORGANIC MULCH TO MINIMIZE SOIL COMPACTION. THIS EIGHT INCH DEPTH OF MULCH SHALL BE MAINTAINED THROUGHOUT CONSTRUCTION.

ON THE LEAVES.

17. WHEN INSTALLING CONCRETE ADJACENT TO THE ROOT ZONE OF A TREE, USE A PLASTIC VAPOR BARRIER BEHIND THE CONCRETE TO PROHIBIT

18. CONTRACTOR SHALL REMOVE AND DISPOSE OF ALL TREE PROTECTION CONSTRUCTION-RELATED ACTIVITIES HAVE BEEN REMOVED.

SYSTEM OF THE TREE.

HAND TOOLS ONLY.

WITHIN 30 MINUTES

11. REMOVE ALL TREES, SHRUBS OR BUSHES TO BE CLEARED FROM

SATISFACTION.

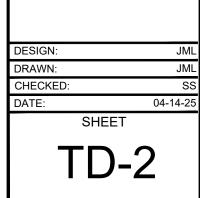
16. WATER ALL TREES IMPACTED BY CONSTRUCTION ACTIVITIES, DEEPLY ONCE A WEEK DURING PERIODS OF HOT DRY WEATHER. SPRAY TREE CROWNS WITH WATER PERIODICALLY TO REDUCE DUST ACCUMULATION

LEACHING OF LIME INTO THE SOIL.

FENCING WHEN ALL THREATS TO THE EXISTING TREES FROM

TREE DISPOSITION **DETAILS AND SPECIFICATIONS** 






TEXAS REGISTRATION #14199

<

BORING THROUGH ROOT PROTECTION ZONE SCALE: NOT TO SCALE



Statistics								
Description	Symbol	Avg	Max	Min	Max/Min	Avg/Min		
PROPERTY LINE	X	0.1 fc	0.1 fc	0.0 fc	N/A	N/A		
SITE	+	2.5 fc	20.4 fc	0.0 fc	N/A	N/A		

SCHEDULE - NOT FOR USE IN CONSTRUCTION DOCUMENTS												
Symbol	Label	Quantity	Manufacturer	Catalog Number	Description	Lamp	Number Lamps	Filename	Lumens Per Lamp	Light Loss Factor	Wattage	Distribution
	CE	6	Lithonia Lighting	LDN6 40/25 LO6AR LD	6IN LDN, 4000K, 2500LM, CLEAR, MATTE DIFFUSE REFLECTOR, CRI80		1	LDN6_40_25_L O6AR_LD.ies	2244	0.95	28.25	DIRECT, SC- 0=1.02, SC- 90=1.03
	D	20	Lithonia Lighting	WPX2 LED 40K Mvolt	WPX2 LED wallpack 6000lm 4000K color temperature 120-277 Volt		1	WPX2_LED_40 K_Mvolt.ies	5896	0.95	47.77	TYPE III, VERY SHORT, BUG RATING: B1 - U0 - G1



The WPX LED wall packs are energy-efficient, cost-effective, and aesthetically appealing full-cut off solution for both new construction and HID wall pack replacement/renovation opportunities. Reliable IP66 construction and excellent LED lumen maintenance ensure a long service life.



APPLICANT: CLAYMOORE ENGINEERING CONTACT PERSON: DREW DONOSKY ADDRESS: 1903 CENTRAL DRIVE #406 BEDFORD, TX 76021 EMAIL: drew@claymooreeng.com PHONE: 817.281.0572 **DEVELOPER** MONTFORT CAPITAL PARTNERS. LLC DEVELOPER: CONTACT PERSON: SHRENIK SHAH ADDRESS: 5151 BELTLINE RD, #725 DALLAS, TX 75254 shrenik.shah@montfortcp.com EMAIL:

PHONE: 469.368.2035 **OWNER** 

OWNER: PRISM LEASING, LTD **CONTACT PERSON:** 

ADDRESS: 625 SUNSET HILL DR. ROCKWALL, TX 75087

EMAIL: PHONE:

**APPLICANT** 

**PROJECT** NAME: ROCKWALL STORAGE EXPANSION ADDRESS:

2301 HIGHWAY 276 ROCKWALL, TX 75032

CASE#:

1. ALL EXTERIOR CALCULATIONS ARE ASSUMED ON EVEN OR FLAT TERRAIN.

2. ALL EXTERIOR CALCULATIONS ARE TAKEN AT 0'-0"

3. VALUE NEXT TO LUMINAIRE LABEL DRAWING REPRESENTS OVERALL MOUNTING HEIGHT.

site plan This document was prepared to convey a concept and not a detail working system. Spectrum Lighting San Antonio LLC makes no representation, express or implied, with respect to the use of the information conveyed in this document, regardless of its format or the means of its distribution. Any specific information regarding the installation must be provided by the manufacturer of the equipment. There is no guarantee or representation to the user as to the accuracy, currency, suitability, or reliability of this document for any purpose.

The fixture schedule above does not contain the complete fixture nomenclature required for construction or bidding purposes. The fixture nomenclature listed is the photometric file of the base fixture.

Please contact Spectrum Lighting San Antonio for a complete fixture schedule.

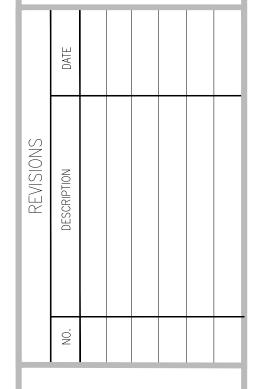
BACA

100 NORTH TRAVIS STREET SUITE NO.500 SHERMAN, TEXAS 75090 903.893.5800



www.BACA.team

NOT FOR REGULATORY
APPROVAL, PERMITTING, OR
CONSTRUCTION



**Expansion** cker Storage Loc Rockwall
An Expansion for 1 276,

PROJECT NUMBER

SHEET NUMBER



### CITY OF ROCKWALL

### PLANNING AND ZONING COMMISSION MEMORANDUM

#### PLANNING AND ZONING DEPARTMENT

385 S. GOLIAD STREET • ROCKWALL, TX 75087

PHONE: (972) 771-7745 • EMAIL: PLANNING@ROCKWALL.COM

**TO:** Planning and Zoning Commission

FROM: Bethany Ross, *Planner* 

**DATE:** May 13, 2025

SUBJECT: SP2025-016; Amended Site Plan for 701 E. IH-30

The applicant, *Todd Martin* of *Kimley Horn* on behalf of *Tracy Tuttle* of *Lakepointe Church*, is requesting the approval of an amended site plan to update the plaza area of the property and add two (2) shade structures to the property. In conjunction with these additions, the applicant is requesting to provide artificial turf in the playground and to provide a new commercial building for food service within the plaza area. The subject property is located at 701 E IH-30, is zoned Commercial (C) District, and situated within the IH-30 Overlay (IH-30 OV) District.

Specifically, the applicant is proposing to add a 30' x 45' canopy structure for a dining/seating area and a 96' x 50' canopy structure for a playground. The applicant has provided a site plan and landscape plan that shows the locations of these structures which is provided in your packet. The applicant is also proposing to add a new commercial building for food service that will be vinyl wrapped to look like there is stone on each façade. Since the proposed structure is considered a commercial building it would need to meet all the requirements of the *General Commercial District Standards* and the *General Overlay District Standards*. Since the building does not meet these standards, the applicant will be requesting exceptions to [1] 20% stone, [2] 90% masonry, [3] the primary and secondary articulation, [4] the roof design standards, [5] parapet requirement, [6] four (4)-sided architecture, and [7] mechanical equipment screening, of the *General Commercial District Standards* and *General Overlay District Standards* of the Unified Development Code (UDC).

According to According to Subsection 06.02(C)(1), *Materials and Masonry Composition*, of Article 05, *District Development Standards*, of the Unified Development Code (UDC), "(e)ach exterior wall of a building's façade shall consist of a minimum of 90% Primary Materials..." Primary materials include brick, stone, and cementitious materials. According to Subsection 06.02(C)(1), *Materials and Masonry Composition*, of Article 05, *District Development Standards*, of the Unified Development Code (UDC), "(a) minimum of 20% natural or quarried stone is required on all building façades..." . In this case, the applicant is proposing a metal building with a vinyl wrap that will look like stone on each façade. This will require a <u>variance</u> from the Planning and Zoning Commission.

According to Subsection 04.01(C)(1) of Article 05, *District Development Standards*, of the Unified Development Code (UDC), "(a) primary building façade is any building façade that has a primary entryway for a business or that has an adjacency to a public right-of-way, open space/green space, public/private park, and/or a residential zoning district or residentially used property." In this case, the proposed building does not meet the commercial building articulation standards on any of the facades.

According to Subsection 06.02 (C)(3), Roof Design Standards, of Article 05, District Development Standards, of the Unified Development Code (UDC), states that "(a)II structures that have a building footprint of less than 6,000 SF shall be constructed with a pitched roof. Those structures having a footprint 6,000 SF or greater shall have the option of being constructed with either a pitched, parapet, or mansard roof system as long as the roof system is enclosed on all sides." In this case, the applicant is requesting to have a flat roof for the structure and not be providing a parapet around the building; however, the proposed building is located within the site and will not be visible from any right-of-way or adjacent property.

According to Article 05, General Overlay District Standards, of the Unified Development Code (UDC), "(a) buildings shall be architecturally finished on all four (4) sides utilizing the same materials, detailing, articulation and features. In addition, a minimum of one (1) row of trees (i.e. four [4] or more accent or canopy trees) shall be planted along perimeter of the subject property to the rear of the building." In this case, the building elevations do not meet the articulation standards and are not

finished with the same finishes and details on all four (4) facades of the building. The applicant is also not screening the roof top equipment on the top of the building which will require a variance from the Planning and Zoning Commission.

According to Subsection 06.02(C)2, Mechanical Equipment Screening, of Article 05, District Development Standards, of the Unified Development Code (UDC), "All buildings shall be designed so that no HVAC, satellite dishes, appurtenances and/or any other mechanical equipment visible from any direction. This shall include equipment located on the roof, on the ground, or otherwise attached to the building or located on the site." In this case, the commercial building for food service has a vent-ahood at the top of the building which is visible however, the proposed building is located within the site and will not be visible from any right-of-way or adjacent property.

According to the applicant's variance request letter, the proposed commercial building for food service is intended to support church ministries and outreach programs that take place on the church campus. The commercial building for food service will be used primarily on Saturday evenings and will play a vital role in facilitating Saturday evening worship services. Staff should again reiterate that the building is internal to the campus and will not be visible from adjacent properties or rights-of-way.

The applicant is also proposing to add a 96' x 50' artificial turf area for the playground as well as high-traffic areas designated for children's activities, fellowship gatherings, and general recreation. According to Section 04, *Landscape Materials*, of Article 08, *Landscape and Fence Standards*, of the Unified Development Code (UDC), "(a)rtificial or synthetic plant materials (e.g. artificial grass, turf, trees shrubs) shall be prohibited on all non-residentially zoned property; however, the Planning and Zoning Commission can grant an *Exception* in accordance with the procedures contained in Article 09.01, *Exceptions to the General Standards*, of Article 11, *Development Applications and Review Procedures*, of the Unified Development Code (UDC) where it is found that the artificial plant materials are integral to the operations of the proposed non-residential land use or where it will serve as an on-site amenity to the non-residential land use." The applicant has provided a landscape plan showing the locations of the artificial turf and according to the applicant's variance letter, the artificial turf also serves as an ADA accessible surface allowing the plaza space to be utilized and enjoyed by all. As mentioned previously, the applicant has indicated that the proposed additions are integral to the operations of the church and will be located within the site, not visible from any right-of-way.

With all this being said, requests for exceptions and variances are discretionary decisions for the Planning and Zoning Commission. Staff should note that a supermajority vote (e.g. six [6] out of the seven [7] commissioners) -- with a minimum of four (4) votes in the affirmative -- is required for the approval of an exception or variance. Should the Planning and Zoning Commission have any questions concerning this request, staff will be available at the <u>May 13, 2025</u> Planning and Zoning Commission meeting.

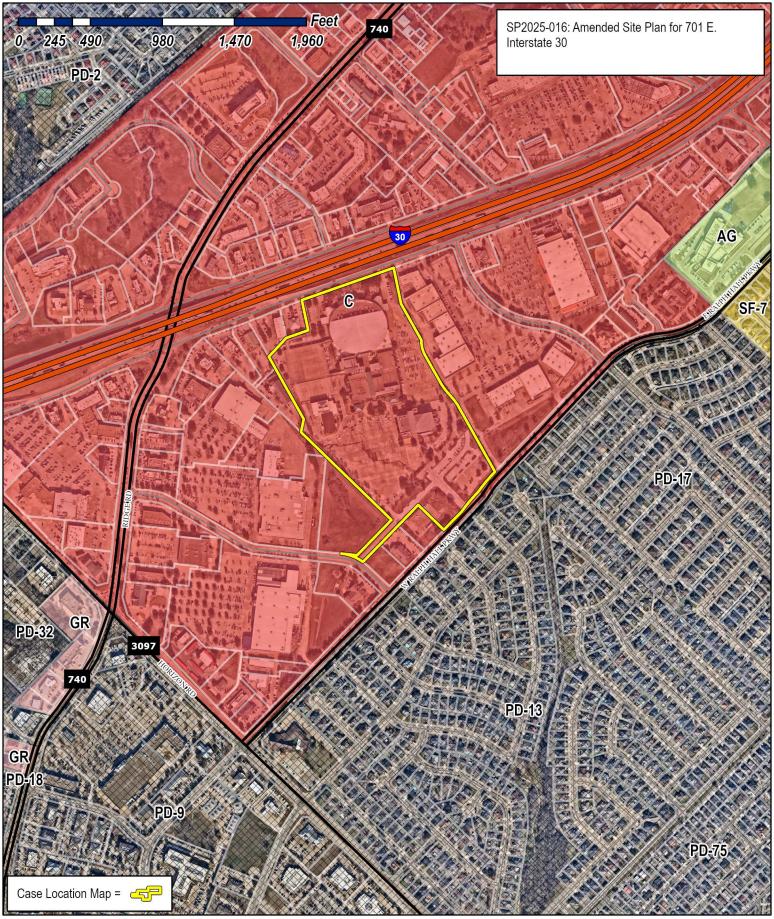


## **DEVELOPMENT APPLICATION**

City of Rockwall
Planning and Zoning Department
385 S. Goliad Street
Rockwall, Texas 75087

PLANNING & ZONING CASE NO.
<u>NOTE:</u> THE APPLICATION IS NOT CONSIDERED ACCEPTED BY THE CITY UNTIL THE PLANNING DIRECTOR AND CITY ENGINEER HAVE SIGNED BELOW.
DIRECTOR OF PLANNING:

	Rockwall, Texas 75087		CITYE	NGINEER:			
PLEASE CHECK THE A	PPROPRIATE BOX BELOW TO INDICATE THE	TYPE OF C	DEVELOPMENT REQ	UEST [SELECT	ONLY ONE BOX]	j.	
☐ PRELIMINARY PI ☐ FINAL PLAT (\$30 ☐ REPLAT (\$300.00 ☐ AMENDING OR M	100.00 + \$15.00 ACRE)		ZONING APPLICATION FEES:  ZONING CHANGE (\$200.00 + \$15.00 ACRE)  SPECIFIC USE PERMIT (\$200.00 + \$15.00 ACRE)  PD DEVELOPMENT PLANS (\$200.00 + \$15.00 ACRE)  OTHER APPLICATION FEES:  TREE REMOVAL (\$75.00)  VARIANCE REQUEST/SPECIAL EXCEPTIONS (\$100.00)  NOTES: IN DETERMINING THE FEE, PLEASE USE THE EXACT ACREAGE WHEN MULTIPLYING BY THE				
☑ SITE PLAN (\$250 ☐ AMENDED SITE	.00 + \$20.00 ACRE)	.00)	PER ACRE AMOUNT. F 2: A \$1,000.00 FEE W INVOLVES CONSTRUC PERMIT.	FOR REQUESTS ON LI	ESS THAN ONE ACRE, THE APPLICATION FE	ROUND UP TO ONE E FOR ANY REQU	E (1) ACRE. UEST THAT
	RMATION [PLEASE PRINT] 701 E INTERSTATE 30, ROCKWALL, TX	75007					
ADDRESS	701 E INTERSTATE 30, ROCKWALL, TX	73007					
SUBDIVISION	LAKE POINTE BAPTIST CHURCH ADDITI	ON		LOT	3	BLOCK	Α
GENERAL LOCATION	PLAZA AREA ADJACENT TO MAIN BUILD	ING					
ZONING, SITE PL	AN AND PLATTING INFORMATION	[PLEASE P	PRINT]				
CURRENT ZONING	COMMERCIAL		CURRENT USE	CHURCH PI	_AZA		
PROPOSED ZONING	N/A		PROPOSED USE	CHURCH P	LAZA		
ACREAGE	2 AC (DISTURBANCE) LOTS [CU	RRENT]	N/A	LOT	S [PROPOSED]	N/A	
REGARD TO ITS A	PLATS: BY CHECKING THIS BOX YOU ACKNOWLI PPROVAL PROCESS, AND FAILURE TO ADDRESS A SNIAL OF YOUR CASE.	EDGE THAT ANY OF STA	T DUE TO THE PASSA AFF'S COMMENTS BY	AGE OF <u>HB3167</u> T THE DATE PROVI	THE CITY NO LON IDED ON THE DEV	GER HAS FLEX ELOPMENT CAI	(IBILITY WITH LENDAR WILL
OWNER/APPLICA	NT/AGENT INFORMATION [PLEASE PI	RINT/CHEC	K THE PRIMARY CONT	ACT/ORIGINAL S	IGNATURES ARE I	REQUIRED]	
☑ OWNER	LAKEPOINTE CHURCH		☐ APPLICANT	KIMLEY-HOR			
CONTACT PERSON	TRACY TUTTLE	CC	ONTACT PERSON	TODD MARTI	N, P.E.		
ADDRESS	701 E INTERSTATE 30		ADDRESS	203 WEST NA	ASH STREET		
				SUITE 100			
CITY, STATE & ZIP	ROCKWALL, TX 75087	C	CITY, STATE & ZIP	TERRELL, TX	75160		
PHONE	469-698-2200		PHONE	469-998-8830			
E-MAIL	tracy.tuttle@lakepointe.church		E-MAIL	todd.martin@l	kimley-horn.com		
NOTARY VERIFIC BEFORE ME, THE UNDERS STATED THE INFORMATIO	ATION [REQUIRED] SIGNED AUTHORITY, ON THIS DAY PERSONALLY AF IN ON THIS APPLICATION TO BE TRUE AND CERTIF	PEARED I	Rod Cadente	ad	[OWNER]	THE UNDERSI	GNED, WHO
\$	AM THE OWNER FOR THE PURPOSE OF THIS APPLICATION  TO COVER THE COST OF THIS APPLICATION  20 15 BY SIGNING THIS APPLICATION WITHIN THIS APPLICATION TO THE PUBLIC. THE DOWN WITH THIS APPLICATION, IF SUCH REPRODUCTION  WIND SEAL OF OFFICE ON THIS THE 15 DAY OF	TION, HAS BI I, I AGREE T CITY IS AL IS ASSOCIA	EEN PAID TO THE CITY THAT THE CITY OF ROC SO AUTHORIZED AND	OF ROCKWALL ON CKWALL (I.E. "CITY PERMITTED TO	ITHIS THEST ") IS AUTHORIZED A REPRODUCE ANY OR PUBLIC INFORMA	1 AND PERMITTED COPYRIGHTED I TION." KRISTI DONAC tary ID #1322	DAY OF TO PROVIDE INFORMATION CHY
GIVEN UNDEK MY HAND A	OWNER'S SIGNATURE	Rea	, 20 <u>.05</u>			Commission E October 15, 2	
NOTARY PUBLIC IN AND F	FOR THE STATE OF TEXAS White Bon	sphy		MY COM	MISSION EXPIRES	10/15/	2027



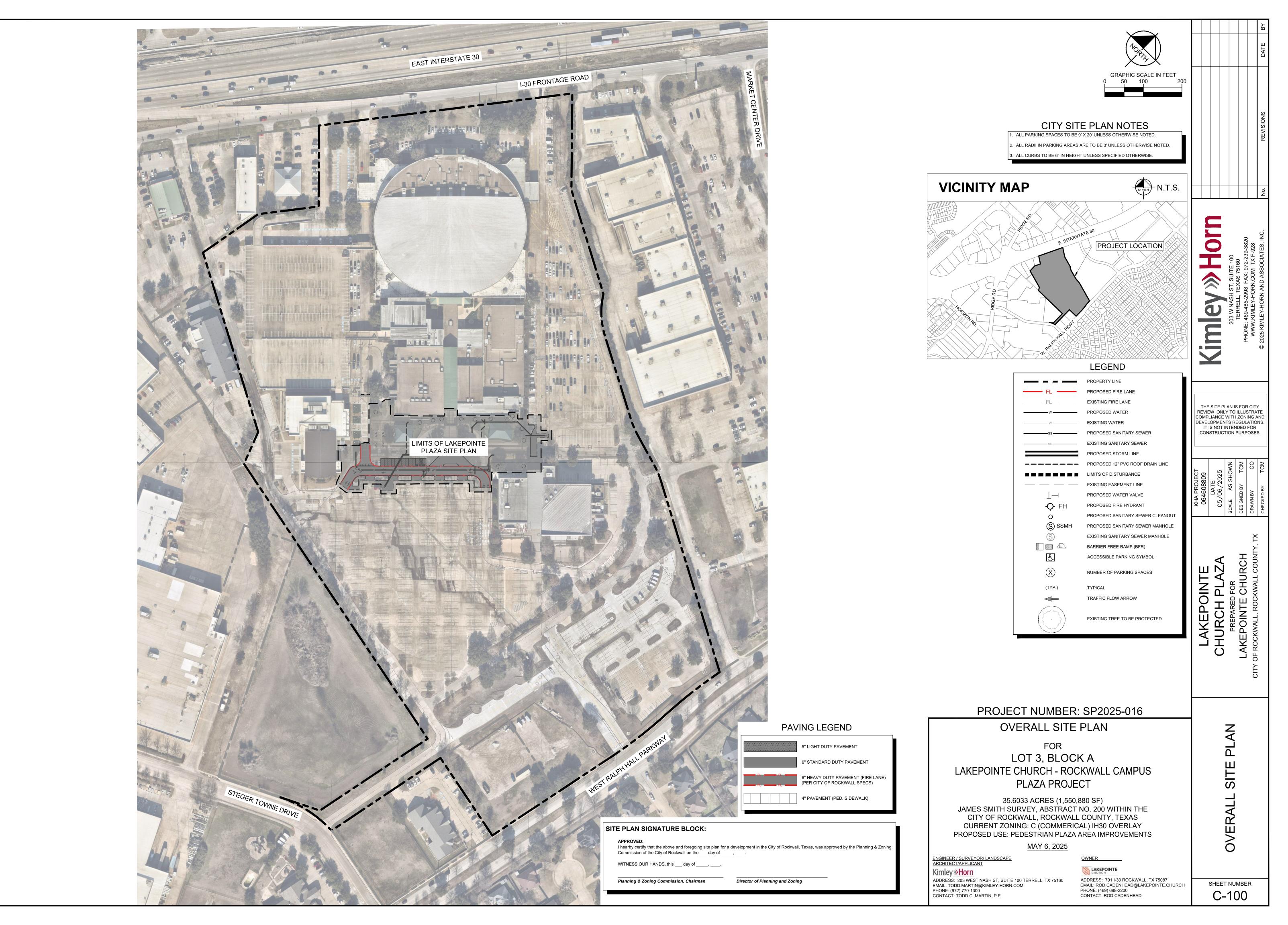


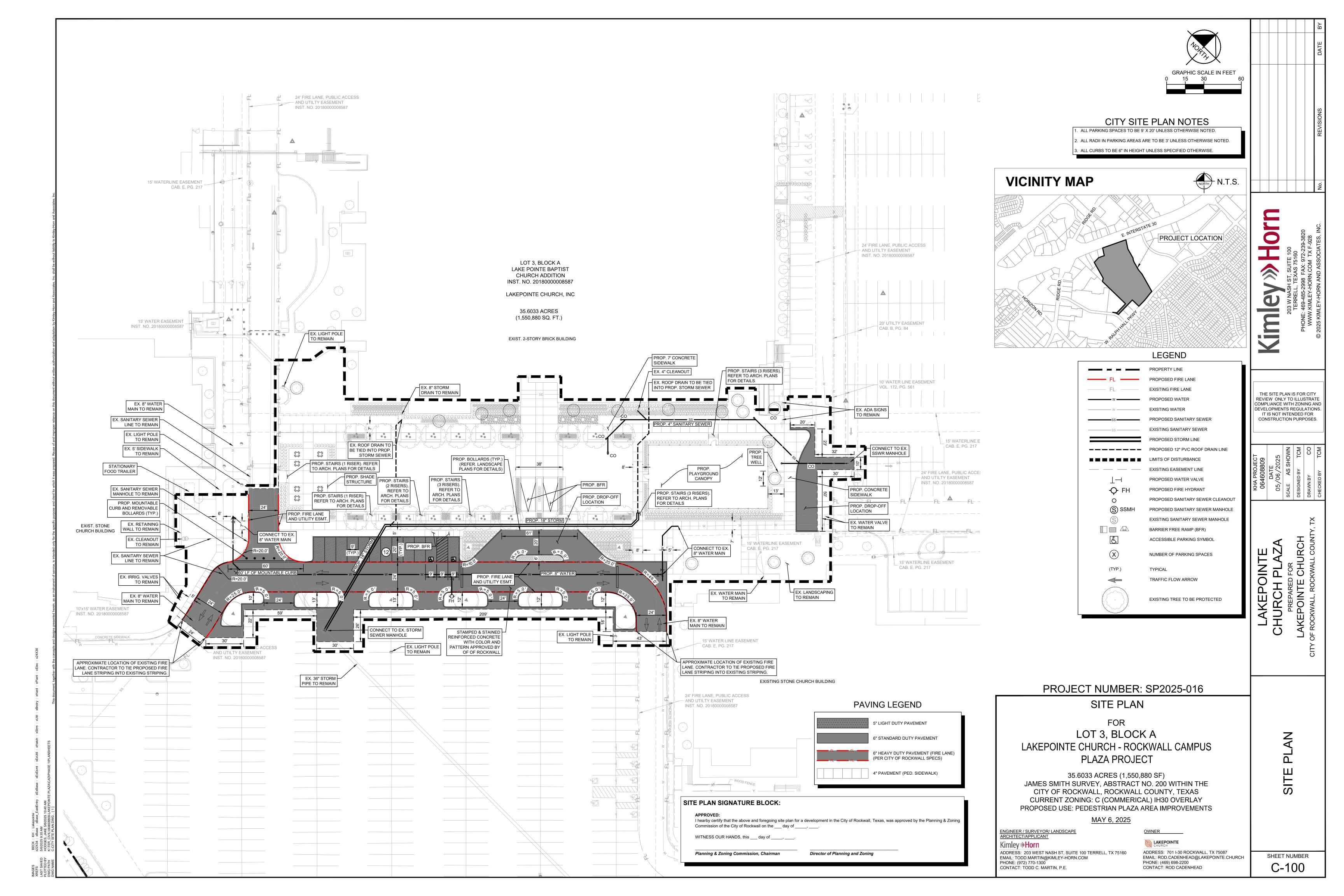
# City of Rockwall Planning & Zoning Department 385 S. Goliad Street Rockwall, Texas 75087

(P): (972) 771-7745 (W): www.rockwall.com

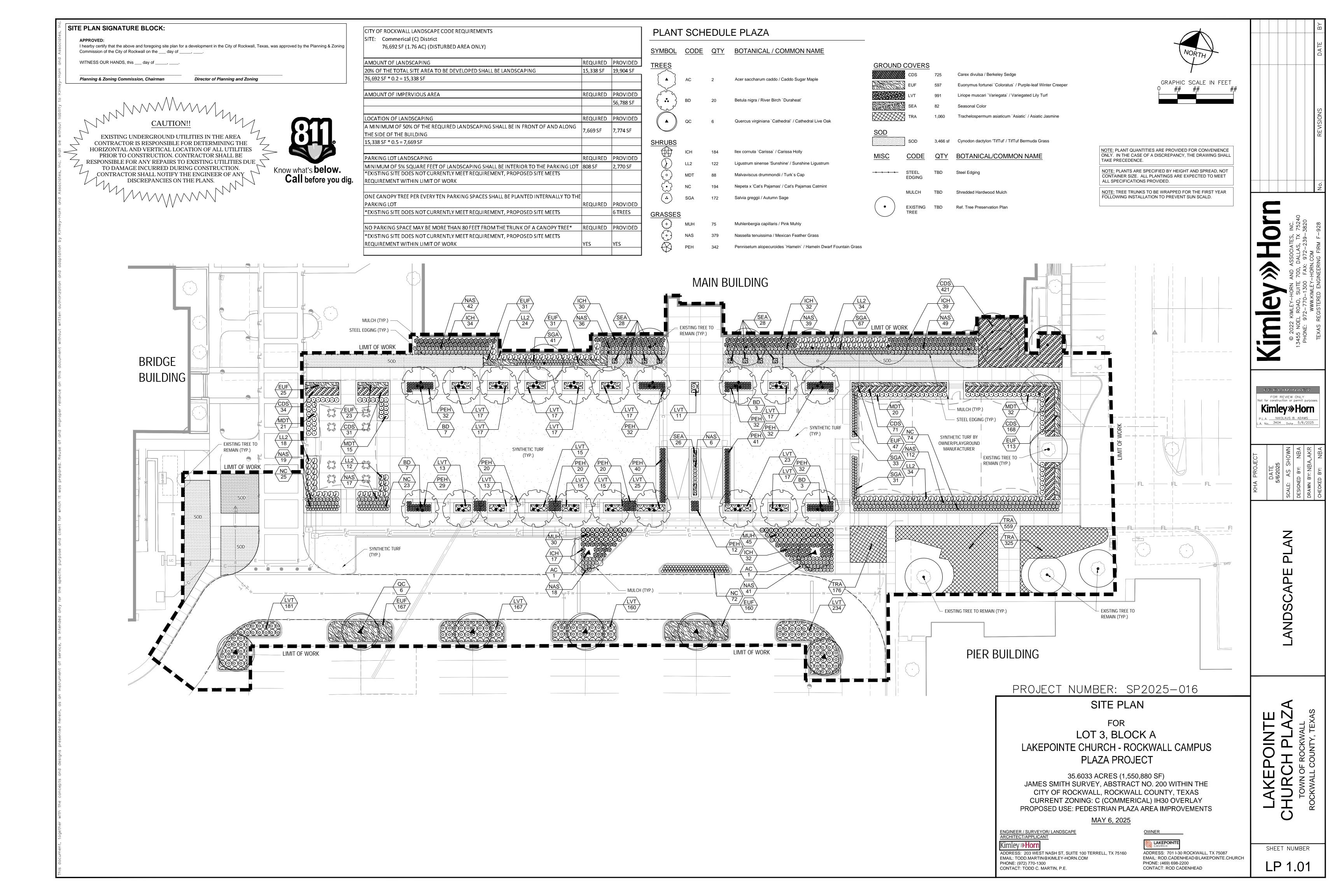
The City of Rockwall GIS maps are continually under development and therefore subject to change without notice. While we endeavor to provide timely and accurate information, we make no guarantees. The City of Rockwall makes no warranty, express or implied, including warranties of merchantability and fitness for a particular purpose. Use of the information is the sole responsibility of the user.

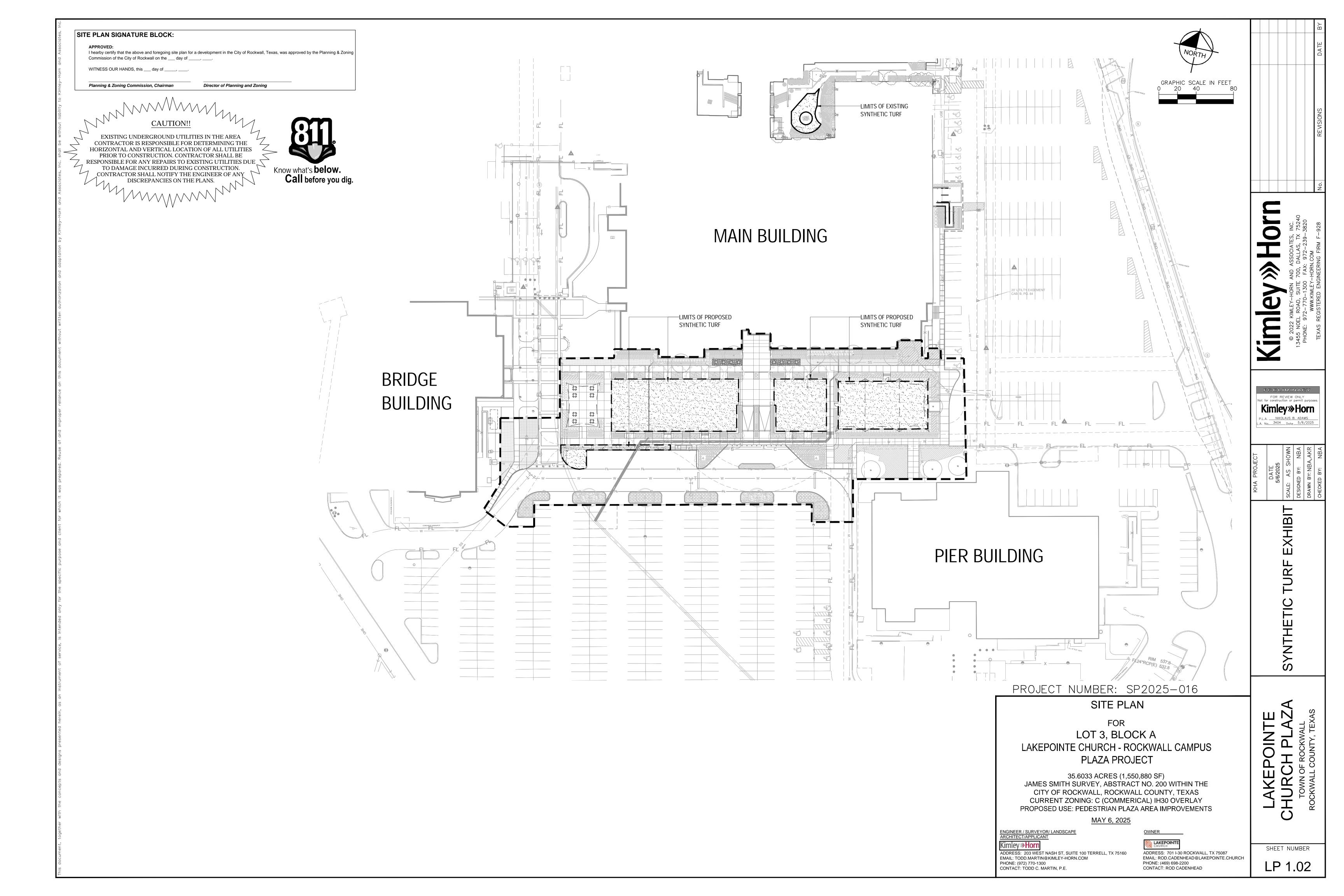


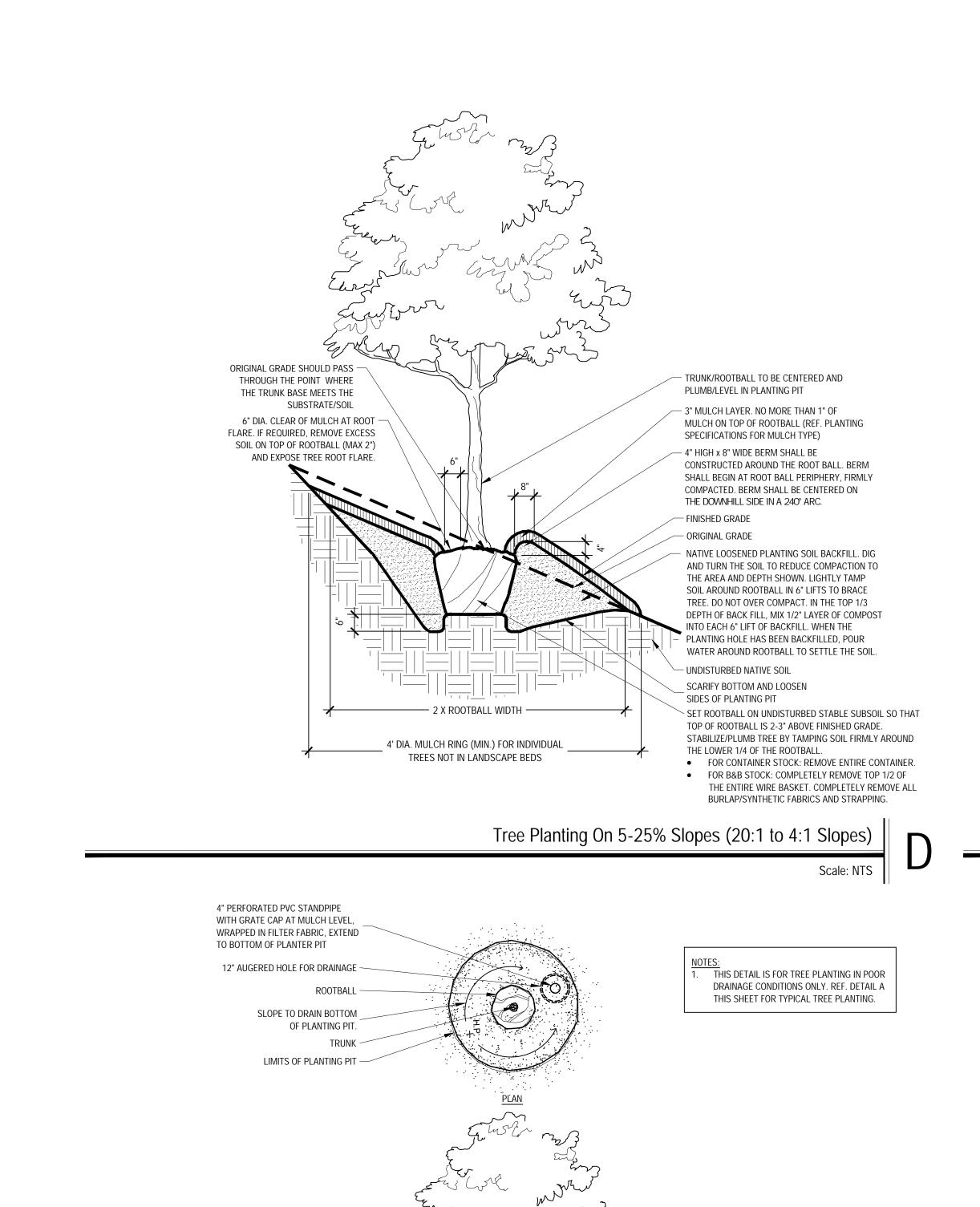












— 2 X ROOTBALL WIDTH —

TREES NOT IN LANDSCAPE BEDS

4' DIA. MULCH RING (MIN.) FOR INDIVIDUAL

TOP OF ROOTBALL SHALL BE —

POSITIONED 1/4 OF ROOTBALL DEPTH ABOVE ORIGINAL GRADE

ADD ADDITIONAL SOIL AS NEEDED TO

PLANTING SOIL BACKFILL IN ORDER TO

TOP OF THE RAISED ROOT BALL TO THE

CREATE A SMOOTH TRANSITION FROM THE

SET ROOTBALL ON UNDISTURBED STABLE

STABILIZE/PLUMB TREE BY TAMPING SOIL

FIRMLY AROUND THE LOWER 1/4 OF THE

FOR CONTAINER STOCK: REMOVE

FOR B&B STOCK: COMPLETELY

REMOVE TOP 1/2 OF THE ENTIRE

REMOVE ALL BURLAP/SYNTHETIC

WIRE BASKET. COMPLETELY

FABRICS AND STRAPPING.

SUBSOIL SO THAT TOP OF ROOTBALL IS

2-3" ABOVE FINISHED GRADE.

ENTIRE CONTAINER.

ORIGINAL GRADE AT A 15% MAX SLOPE.

- 6" DIA. CLEAR OF MULCH AT ROOT FLARE. IF REQUIRED, REMOVE EXCESS SOIL ON TOP OF

ROOTBALL (MAX 2") AND EXPOSE TREE ROOT FLARE.

4" HIGH x 8" WIDE BERM SHALL BE CONSTRUCTED AROUND THE ROOT BALL. BERM SHALL BEGIN AT

- 3" MULCH LAYER. NO MORE THAN 1" OF MULCH ON TOP OF ROOTBALL (REF. PLANTING SPECIFICATIONS FOR MULCH TYPE)

ROOT BALL PERIPHERY, FIRMLY COMPACTED.

• 12" DIA. AUGERED HOLE FILLED WITH 1/2" -

FILTER FABRIC. PENETRATE HOLE

TO ASSURE PROPER PERCOLATION.

4" PERFORATED PVC PIPE WITH GRATE CAP

AT MULCH LEVEL, WRAPPED IN FILTER

FABRIC, EXTEND TO BOTTOM OF SUMP.

Scale: NTS

3/4" WASHED GRAVEL AND WRAPPED IN

THROUGH OCCLUDING LAYER TO A DEPTH

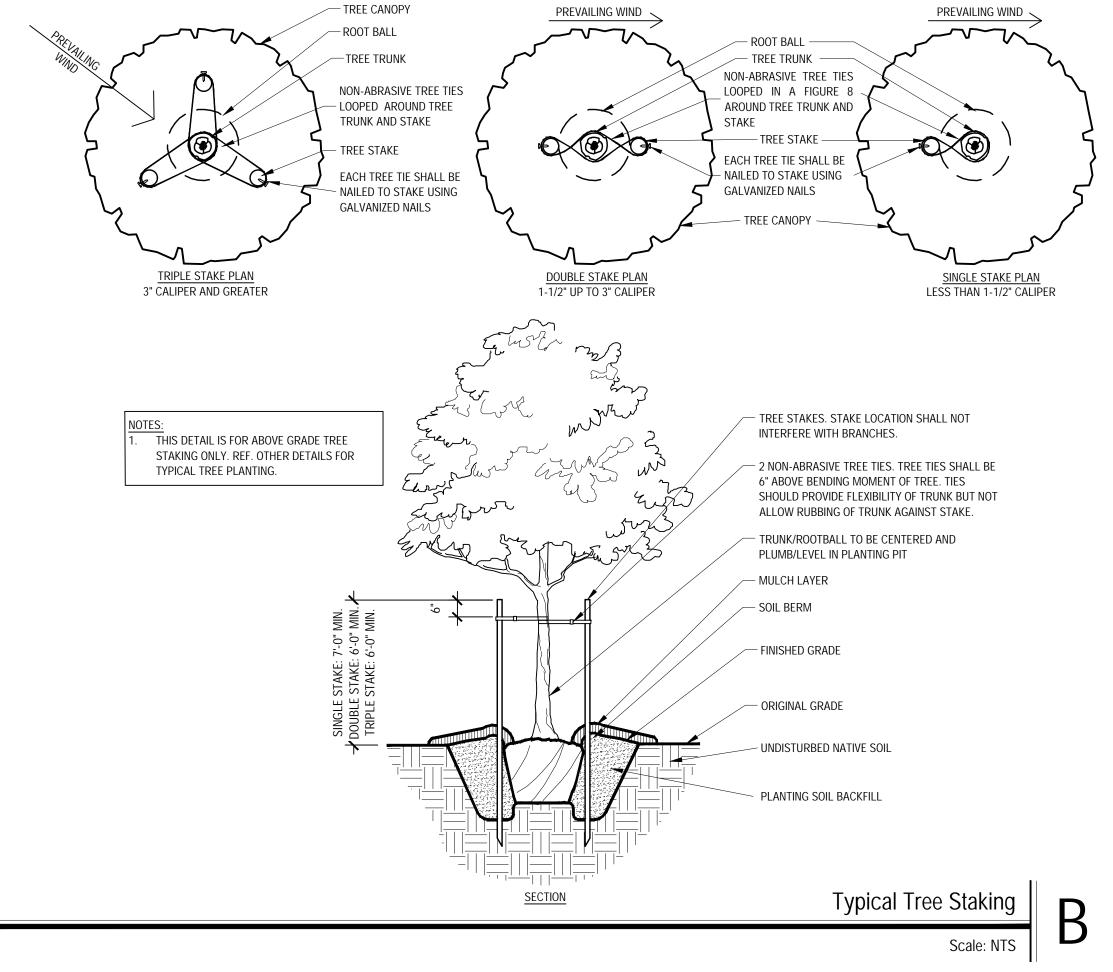
- FINISH GRADE

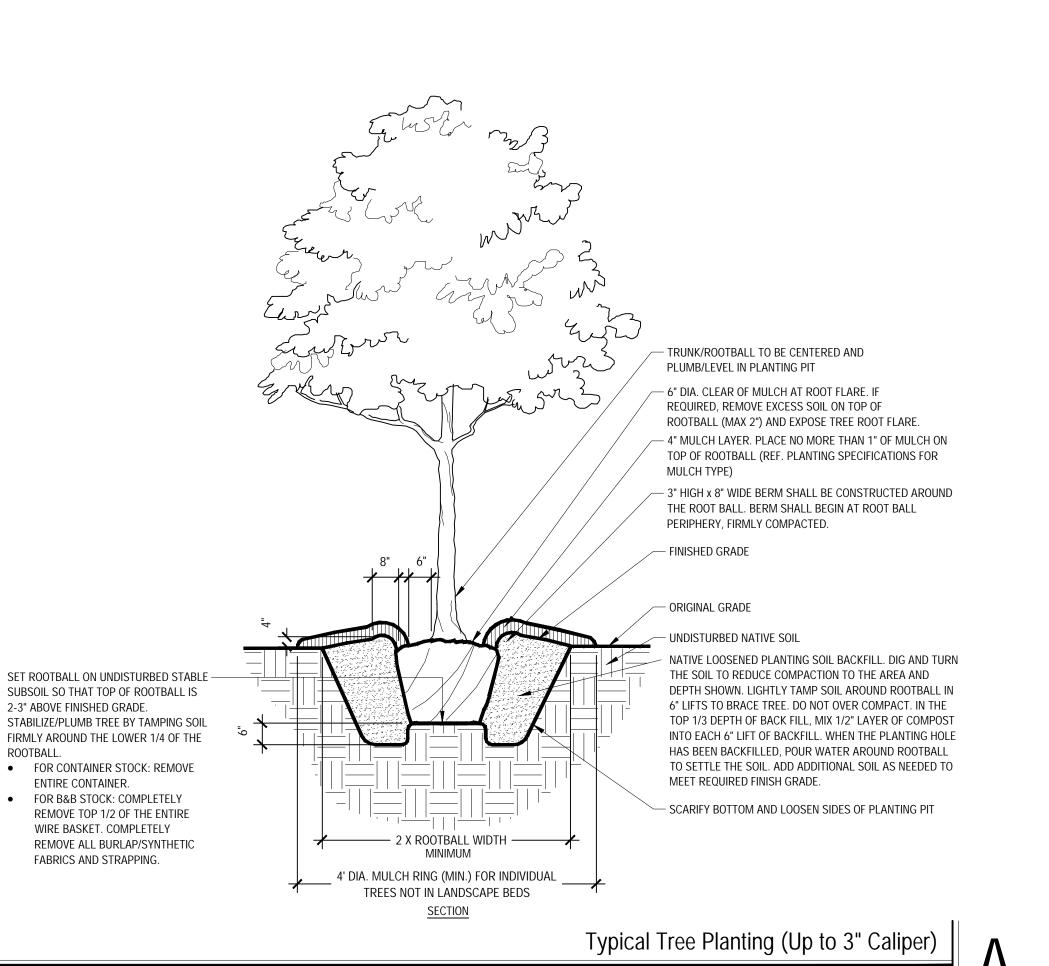
Tree Planting (Poor Drainage Condition)

- ORIGINAL GRADE

- NATIVE PLANTING BACKFILL

- UNDISTURBED NATIVE SOIL





PROJECT NUMBER: SP2025-016

SITE PLAN

LOT 3, BLOCK A LAKEPOINTE CHURCH - ROCKWALL CAMPUS PLAZA PROJECT

35.6033 ACRES (1,550,880 SF) JAMES SMITH SURVEY, ABSTRACT NO. 200 WITHIN THE CITY OF ROCKWALL, ROCKWALL COUNTY, TEXAS CURRENT ZONING: C (COMMERICAL) IH30 OVERLAY PROPOSED USE: PEDESTRIAN PLAZA AREA IMPROVEMENTS

MAY 6, 2025

ADDRESS: 203 WEST NASH ST, SUITE 100 TERRELL, TX 75160 EMAIL: TODD.MARTIN@KIMLEY-HORN.COM PHONE: (972) 770-1300 CONTACT: TODD C. MARTIN, P.E.

Scale: NTS

ADDRESS: 701 I-30 ROCKWALL, TX 75087 PHONE: (469) 698-2200 CONTACT: ROD CADENHEAD

EMAIL: ROD.CADENHEAD@LAKEPOINTE.CHURCH

SHEET NUMBER LP 3.01

OINT

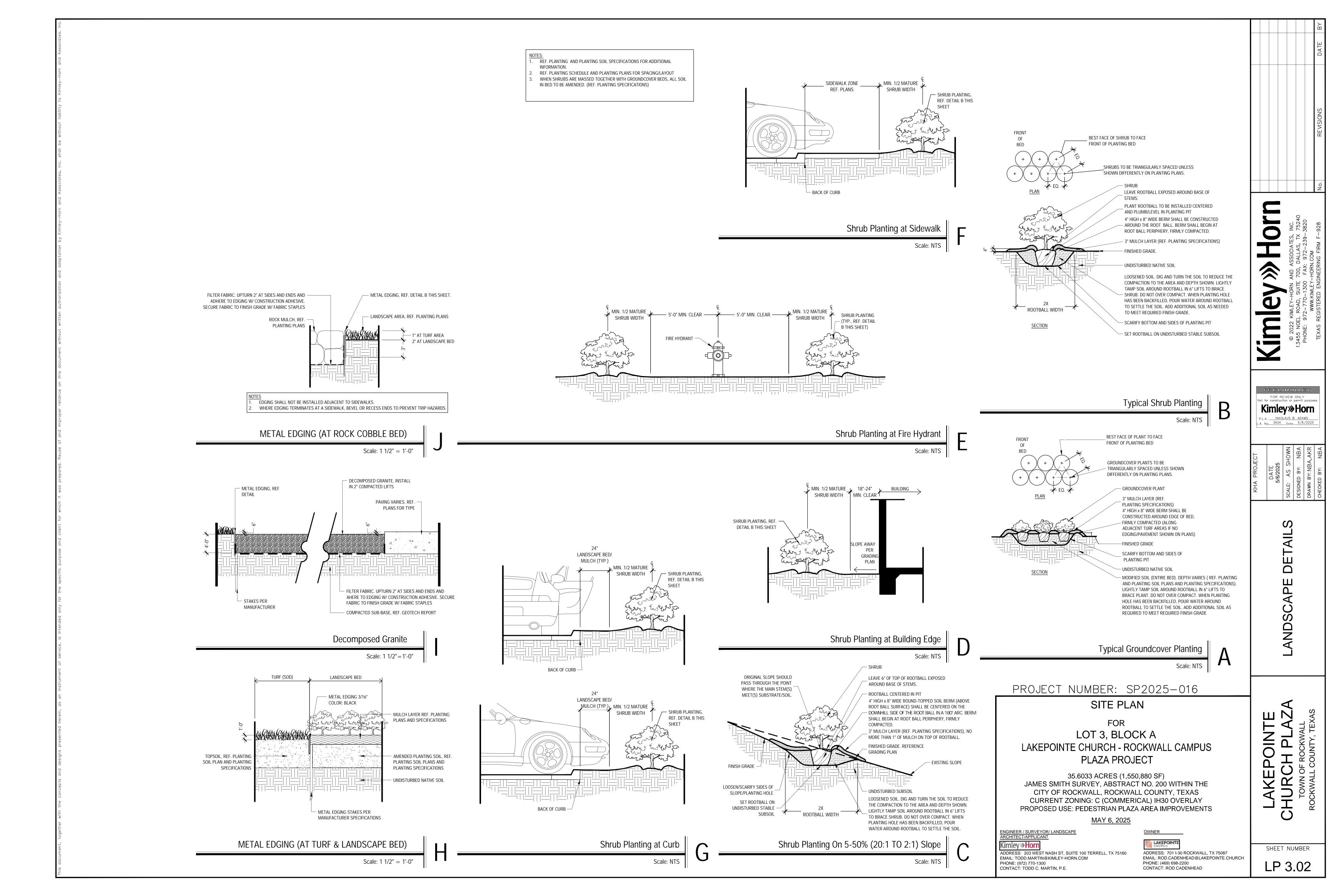
PRELIMINARY

FOR REVIEW ONLY Not for construction or permit purpose:

**Kimley»Horn** 

L.A. No<u>3404</u> Date 5/6/2025

ANDSC,



WITNESS OUR HANDS, this \_\_\_ day of \_\_\_\_, \_\_\_.

Planning & Zoning Commission, Chairman

Director of Planning and Zoning

## GENERAL LANDSCAPE SPECIFICATIONS AND NOTES

THE WORK CONSISTS OF FURNISHING ALL LABOR, MATERIALS, EQUIPMENT, TOOLS, TRANSPORTATION, AND ANY OTHER APPURTENANCES NECESSARY FOR THE COMPLETION OF THIS PROJECT AS SHOWN ON THE DRAWINGS, AS INCLUDED IN THE PLANT LIST, AND AS HEREIN SPECIFIED.

 WORK SHALL INCLUDE MAINTENANCE AND WATERING OF ALL PLANTING AREAS OF THIS CONTRACT UNTIL CERTIFICATION OF ACCEPTABILITY BY THE OWNER.

B. PROTECTION OF EXISTING STRUCTURES

ALL EXISTING BUILDINGS, WALKS, WALLS, PAVING, PIPING, AND OTHER ITEMS OF CONSTRUCTION AND PLANTING ALREADY COMPLETED OR ESTABLISHED SHALL BE PROTECTED FROM DAMAGE BY THIS

REPAIRED OR REPLACED TO THE SATISFACTION OF THE OWNER.

C. PROTECTION OF EXISTING PLANT MATERIALS OUTSIDE LIMIT OF WORK

THE CONTRACTOR SHALL BE RESPONSIBLE FOR ALL UNAUTHORIZED CUTTING OR DAMAGE TO TREES AND SHRUBS EXISTING OR OTHERWISE, CAUSED BY CARELESS OPERATION OF EQUIPMENT, STOCKPILING OF MATERIALS, ETC. THIS SHALL INCLUDE COMPACTION BY DRIVING OR PARKING INSIDE THE DRIP-LINE OR THE SPILLING OF OIL, GASOLINE, OR OTHER DELETERIOUS MATERIALS WITHIN THE DRIP-LINE. NO MATERIALS SHALL BE BURNED WHERE THE HEAT WILL DAMAGE ANY PLANT. TREES KILLED OR DAMAGED SO THAT THEY ARE MISSHAPEN AND/ OR UNSIGHTLY SHALL BE REPLACED AT THE COST TO THE CONTRACTOR OF ONE HUNDRED DOLLARS (\$100) PER CALIPER INCH ON AN ESCALATING SCALE WHICH ADDS AN ADDITIONAL TWENTY (20) PER CENT PER INCH OVER FOUR (4) INCHES CALIPER AS FIXED AND AGREED LIQUIDATED DAMAGES. CALIPER SHALL BE MEASURED SIX (6) INCHES ABOVE GROUND LEVEL FOR TREES UP TO AND INCLUDING FOUR (4) INCHES IN CALIPER AND TWELVE (12) INCHES ABOVE GROUND LEVEL FOR TREES OVER FOUR (4) INCHES IN CALIPER.

SAMPLES OF MATERIALS AS LISTED BELOW SHALL BE SUBMITTED FOR APPROVAL, ON THE SITE OR AS OTHERWISE DETERMINED BY THE OWNER. UPON APPROVAL OF SAMPLES, DELIVERY OF MATERIALS MAY BEGIN.

MATERIALS SAMPLES
MULCH ONE (1) CUBIC FOOT
TOPSOIL ONE (1) CUBIC YARD

PLANTS ONE (1) OF EACH VARIETY

A. PLANT SPECIES AND SIZE SHALL CONFORM TO THOSE INDICATED ON THE DRAWINGS. NOMENCLATURE SHALL CONFORM TO STANDARDIZED PLANT NAMES, 1942 EDITION. ALL NURSERY STOCK SHALL BE IN ACCORDANCE WITH GRADES AND STANDARDS AS STATED IN THE LATEST EDITION OF "AMERICAN STANDARD FOR NURSERY STOCK" BY THE AMERICAN ASSOCIATION OF NURSERYMEN. ALL PLANTS SHALL BE FRESHLY DUG, SOUND, HEALTHY, VIGOROUS, WELL-BRANCHED AND FREE OF DISEASE AND INSECTS, INSECT EGGS AND LARVAE AND SHALL HAVE ADEQUATE ROOT SYSTEMS. TREES FOR PLANTING IN ROWS SHALL BE UNIFORM IN SIZE AND SHAPE. ALL MATERIALS SHALL BE SUBJECT TO APPROVAL BY THE OWNER. WHERE ANY REQUIREMENTS ARE OMITTED FROM THE PLANT LIST, THE PLANTS FURNISHED SHALL BE NORMAL FOR THE VARIETY. PLANTS SHALL BE PRUNED PRIOR TO DELIVERY ONLY UPON THE APPROVAL OF THE OWNER.

B. MEASUREMENTS: THE HEIGHT AND/OR WIDTH OF TREES SHALL BE MEASURED FROM THE GROUND OR ACROSS THE NORMAL SPREAD OF BRANCHES WITH THE PLANTS IN THEIR NORMAL POSITION. THIS MEASUREMENT SHALL NOT INCLUDE THE IMMEDIATE TERMINAL GROWTH. PLANTS LARGER IN SIZE THAN THOSE SPECIFIED IN THE PLANT LIST MAY BE USED IF APPROVED BY THE OWNER. IF THE USE OF LARGER PLANTS IS APPROVED, THE BALL OF EARTH OR SPREAD OF ROOTS SHALL BE INCREASED IN PROPORTION TO THE SIZE OF THE PLANT.

C. INSPECTION: PLANTS SHALL BE SUBJECT TO INSPECTION AND APPROVAL AT THE PLACE OF GROWTH, OR UPON DELIVERY TO THE SITE, AS DETERMINED BY THE OWNER, FOR QUALITY, SIZE, AND VARIETY; SUCH APPROVAL SHALL NOT IMPAIR THE RIGHT OF INSPECTION AND REJECTION AT THE SITE DURING PROGRESS OF THE WORK OR AFTER COMPLETION FOR SIZE AND CONDITION OF BALLS OR ROOTS, LATENT DEFECTS OR INJURIES. REJECTED PLANTS SHALL BE REMOVED IMMEDIATELY FROM THE SITE. NOTICE REQUESTING INSPECTION SHALL BE SUBMITTED IN WRITING BY THE CONTRACTOR AT LEAST ONE (1) WEEK PRIOR TO ANTICIPATED DATE.

E. TOPSOIL

1. ASTM D5268, NATURAL, FRIABLE, FERTILE, FINE LOAMY SOIL POSSESSING CHARACTERISTICS OF REPRESENTATIVE TOPSOIL IN THE VICINITY THAT PRODUCES HEAVY GROWTH. TOPSOIL SHALL HAVE A PH RANGE OF 5.5 TO 7.4 PERCENT, FREE FROM SUBSOIL, OBJECTIONABLE WEEDS, LITTER, SODS, STIFF CLAY, STONES LARGER THAN 1-INCH IN DIAMETER, STUMPS, ROOTS, TRASH, HERBICIDES, TOXIC SUBSTANCES, OR ANY OTHER MATERIAL WHICH MAY BE HARMFUL TO PLANT GROWTH OR HINDER PLANTING OPERATIONS. TOP SOIL SHALL CONTAIN A MINIMUM OF THREE PERCENT ORGANIC MATERIAL.

 SALVAGED OR EXISTING TOPSOIL: REUSE SUITABLE TOPSOIL STOCKPILED ON-SITE OR EXISTING TOPSOIL UNDISTURBED BY GRADING OR EXCAVATION OPERATIONS. CLEAN TOPSOIL OF ROOTS, PLANTS, SOD, STONES, CLAY LUMPS, AND OTHER EXTRANEOUS MATERIALS HARMFUL TO PLANT GROWTH.

3. VERIFY AMOUNT OF SUITABLE TOPSOIL STOCKPILED IF ANY, AND SUPPLY ADDITIONAL IMPORTED TOPSOIL AS NEEDED. FOUR (4) INCHES OF TOPSOIL TO BE PROVIDED FOR ALL TURF AREAS. TWENTY FOUR (24) INCHES OF TOPSOIL TO BE PROVIDED FOR ALL PLANTING AREAS WITHIN INTERIOR LANDSCAPE ISLANDS AND FOUNDATION PLANTINGS. FOR ALL OTHER PLANTING AREAS, TWELVE (12) INCHES OF TOPSOIL MINIMUM TO BE PROVIDED.

IMPORTED TOPSOIL: SUPPLEMENT SALVAGED TOPSOIL WITH IMPORTED TOPSOIL FROM OFF-SITE SOURCES WHEN EXISTING QUANTITIES ARE INSUFFICIENT.
 OBTAIN TOPSOIL DISPLACED FROM NATURALLY WELL-DRAINED SITES WHERE TOPSOIL OCCURS AT LEAST 6

INCHES DEEP; DO NOT OBTAIN FROM AGRICULTURAL LAND, BOGS, OR MARSHES.

6. VERIFY BORROW AND DISPOSAL SITES ARE PERMITTED AS REQUIRED BY STATE AND LOCAL REGULATIONS.
OBTAIN WRITTEN CONFIRMATION THAT PERMITS ARE CURPENT AND ACTIVE

OBTAIN WRITTEN CONFIRMATION THAT PERMITS ARE CURRENT AND ACTIVE.

7. OBTAIN PERMITS REQUIRED BY STATE AND LOCAL REGULATIONS FOR TRANSPORTING TOPSOIL. PERMITS SHALL BE CURRENT AND ACTIVE.

8. AMEND EXISTING AND IMPORTED TOPSOIL AS INDICATED BELOW.

a. ORGANIC SOIL AMENDMENTS

1. MANURE: WELL-ROTTED, UNLEACHED, STABLE OR CATTLE MANURE CONTAINING NOT MORE THAN 25 PERCENT BY VOLUME OF STRAW, SAWDUST, OR OTHER BEDDING MATERIALS; FREE OF TOXIC SUBSTANCES, STONES, STICKS, SOIL, WEED SEED, AND MATERIAL HARMFUL TO PLANT GROWTH

BACK TO NATURE COTTON BURR COMPOST OR APPROVED EQUIVALENT.

3. COMPOST: DECOMPOSED ORGANIC MATERIAL INCLUDING LEAF LITTER, MANURE, SAWDUST, PLANT TRIMMINGS AND/OR HAY, MIXED WITH SOIL.

PECAN HULLS: COMPOSTED PECAN HULLS FOR LOCAL SOURCE.

5. BIOSOLIDS: USE GRADE 1 CONTAINING LOWER PATHOGEN LEVELS.

6. WORM CASTINGS: EARTHWORMS.

b. INORGANIC SOIL AMENDMENTS
 1. LIME: ASTM C602, CLASS O AGRICULTURAL LIMESTONE CONTAINING A MINIMUM OF 80
 PERCENT CALCIUM CARBONATE EQUIVALENT WITH A MINIMUM OF 95 PERCENT PASSING NO. 8
 SIEVE AND MINIMUM OF 55 PERCENT PASSING NO. 60 SIEVE.

SULFUR: GRANULAR, BIODEGRADABLE, CONTAINING A MINIMUM OF 90 PERCENT SULFUR, WITH A MINIMUM OF 99 PERCENT PASSING NO. 6 SIEVE AND A MAXIMUM OF 10 PERCENT PASSING NO. 40 SIEVE.
 IRON SULFATE: GRANULATED FERROUS SULFATE CONTAINING A MINIMUM OF 20 PERCENT

IRON AND 10 PERCENT SULFUR.

4. AGRICULTURAL GYPSUM: FINELY GROUND, CONTAINING A MINIMUM OF 90 PERCENT CALCIUM

SULFATE.

5. SAND: CLEAN, WASHED, NATURAL OR MANUFACTURED, FREE OF TOXIC MATERIALS.

c. PLANTING SOIL MIX

PLANTING MIX MAY BE PROVIDED BY LIVING EARTH OR MINICK MATERIALS OR APPROVED EQUAL.

 PLANTING MEDIUM CONTAINING 75 PERCENT SPECIFIED TOPSOIL MIXED WITH 15 PERCENT.

2. PLANTING MEDIUM CONTAINING 75 PERCENT SPECIFIED TOPSOIL MIXED WITH 15 PERCENT ORGANIC SOIL AMENDMENTS AND 10 PERCENT SHARP WASHED SAND. INSTALL TO DEPTHS, PER PLANTING DETAILS (12" MIN.) FINISHED GRADES OF PLANTING BEDS TO BE 2" BELOW FINISHED GRADE OF ADJACENT PAVING OR AS SHOWN ON GRADING PLAN.

SOD/SEED AREA TOPSOIL
 ALL SOD AREAS TO RECEIVE 4" DEPTH (MIN) TOPSOIL PRIOR TO INSTALLATION. TOPSOIL

SHALL BE NATURAL, FRIABLE, FERTILE, WITH 25% (MIN.) ORGANIC MATERIAL, AND FREE OF TRASH, DEBRIS, STONES, WEEDS, AND TWIGS/BRANCHES. THE PARTICLE SIZES SHALL BE SUCH THAT 98.5% OF THE TOPSOIL WILL PASS THROUGH A 1/2 INCH SCREEN, AND 99% MORE SHALL PASS THROUGH A 3/4 INCH SCREEN. TOPSOIL SHALL BE REVIEWED/APPROVED BY OWNER/LANDSCAPE ARCHITECT PRIOR TO INSTALLATION. CONTRACTOR TO SUBMIT SAMPLES IN 1 GAL (MIN.) CONTAINER.

WATER NECESSARY FOR PLANTING AND MAINTENANCE SHALL BE OF SATISFACTORY QUALITY TO SUSTAIN AN ADEQUATE GROWTH OF PLANTS AND SHALL NOT CONTAIN HARMFUL, NATURAL OR MAN-MADE ELEMENTS DETRIMENTAL TO PLANTS. WATER MEETING THE ABOVE STANDARD SHALL BE OBTAINED ON THE SITE FROM THE OWNER, IF AVAILABLE, AND THE CONTRACTOR SHALL BE RESPONSIBLE TO MAKE ARRANGEMENTS FOR ITS USE BY HIS TANKS, HOSES, SPRINKLERS, ETC. IF SUCH WATER IS NOT AVAILABLE AT THE SITE, THE CONTRACTOR SHALL PROVIDE SUCH SATISFACTORY WATER FROM SOURCES OFF THE SITE AT NO

ADDITIONAL COST TO THE OWNER

J. COMMERCIAL FERTILIZER

COMMERCIAL FERTILIZER SHALL BE A COMPLETE FORMULA; IT SHALL BE UNIFORM IN COMPOSITION, DRY AND FREE FLOWING. THIS FERTILIZER SHALL BE DELIVERED TO THE SITE IN THE ORIGINAL UNOPENED CONTAINERS, EACH BEARING THE MANUFACTURER'S GUARANTEED STATEMENT OF ANALYSIS.

FIFTY PERCENT (50%) OF THE NITROGEN SHALL BE DERIVED FROM NATURAL ORGANIC SOURCES. THE FOLLOWING FERTILIZERS SHALL BE USED AND APPLIED AT RATES AS SUGGESTED BY MANUFACTURER'S

1. SHRUBS AND TREES - MILORGANITE, OR APPROVED EQUAL 2. ANNUALS AND GROUNDCOVERS - OSMOCOTE/SIERRA BLEND 14-14-14 3. SOD - 8-8-8 FERTILIZER

IN ADDITION TO SURFACE APPLIED FERTILIZERS, ALL CONTAINER GROWN AND FIELD GROWN PLANT MATERIAL SHALL RECEIVE "AGRIFORM" PLANTING TABLETS 24-10-5 FORMULA, 21 GRAM OR EQUAL. THESE TABLETS SHALL BE PLACED AT A DEPTH OF ROOT BALL AT THE RATE AS SPECIFIED BY MANUFACTURER.

K. MULCH

I. WATER

MULCH MATERIAL SHALL BE MOISTENED AT THE TIME OF APPLICATION TO PREVENT WIND DISPLACEMENT, AND APPLIED AT A DEPTH OF 3 INCHES. SEE PLANT LIST FOR TYPE OF MATERIAL AND GRADE.

L. DIGGING AND HANDLING

1. PROTECT ROOTS OR BALLS OF PLANTS AT ALL TIMES FROM SUN AND DRYING WINDS, WATER AND FREEZING, AS NECESSARY UNTIL PLANTING. PLANT MATERIALS SHALL BE ADEQUATELY PACKED TO PREVENT BREAKAGE AND DRYING OUT DURING TRANSIT. TREES TRANSPORTED MORE THAN TEN (10) MILES OR WHICH ARE NOT PLANTED WITHIN THREE (3) DAYS OF DELIVERY TO SITE SHALL BE SPRAYED WITH AN ANTI-TRANSPIRANT PRODUCT ("WILTPRUF" OR EQUAL) TO MINIMIZE TRANSPIRATIONAL WATER LOSS.

SUFFICIENT SIZE TO ENCOMPASS THE FIBROUS AND FEEDING ROOTS OF THE PLANTS. NO PLANTS MOVED WITH A BALL SHALL BE PLANTED IF THE BALL IS CRACKED OR BROKEN. PLANTS BALLED AND BURLAPPED OR CONTAINER GROWN SHALL NOT BE HANDLED BY STEMS.

2. BALLED AND BURLAPPED PLANTS (B&B) SHALL BE DUG WITH FIRM, NATURAL BALLS OF SOIL OF

3. PLANTS MARKED "BR" IN THE PLANT LIST SHALL BE DUG WITH BARE ROOTS. THE ROOTS SHALL NOT BE CUT WITHIN THE MINIMUM SPREAD SPECIFIED IN THE PLANT LIST. CARE SHALL BE EXERCISED THAT THE ROOTS DO NOT DRY OUT IN MOVING AND PRIOR TO PLANTING.

4. PROTECTION OF PALMS (IF APPLICABLE): ONLY A MINIMUM OF FRONDS SHALL BE REMOVED FROM THE CROWN OF THE PALM TREES TO FACILITATE MOVING AND HANDLING. CLEAR TRUNK (CT) SHALL BE AS SPECIFIED AFTER THE MINIMUM OF FRONDS HAVE BEEN REMOVED. ALL PALMS SHALL BE BRACED

5. EXCAVATION OF TREE PITS SHALL BE DONE USING EXTREME CARE TO AVOID DAMAGE TO SURFACE AND SUBSURFACE ELEMENTS SUCH AS UTILITIES OR HARDSCAPE ELEMENTS, FOOTERS AND PREPARED SUB- BASES.

M. CONTAINER GROWN STOCK

NURSERY GROWN STOCK OF THE SAME VARIETY.

ALL CONTAINER GROWN MATERIAL SHALL BE HEALTHY, VIGOROUS, WELL-ROOTED PLANTS AND ESTABLISHED IN THE CONTAINER IN WHICH THEY ARE SOLD. THE PLANTS SHALL HAVE TOPS WHICH ARE OF GOOD QUALITY AND ARE IN A HEALTHY GROWING CONDITION.

 AN ESTABLISHED CONTAINER GROWN PLANT SHALL BE TRANSPLANTED INTO A CONTAINER AND GROWN

IN THAT CONTAINER SUFFICIENTLY LONG FOR THE NEW FIBROUS ROOTS TO HAVE DEVELOPED SO THAT THE ROOT MASS WILL RETAIN ITS SHAPE AND HOLD TOGETHER WHEN REMOVED FROM THE CONTAINER. CONTAINER GROWN STOCK SHALL NOT BE HANDLED BY THEIR STEMS.

3. PLANT ROOTS BOUND IN CONTAINERS SHALL NOT BE ACCEPTABLE.

4. SUBSTITUTION OF NON-CONTAINER GROWN MATERIAL FOR MATERIAL EXPLICITLY SPECIFIED TO BE

CONTAINER GROWN WILL NOT BE PERMITTED UNLESS WRITTEN APPROVAL IS OBTAINED FROM THE OWNER AND LANDSCAPE ARCHITECT.

N. COLLECTED STOCK

WHEN THE USE OF COLLECTED STOCK IS PERMITTED AS INDICATED ON THE PLANT LIST SCHEDULE.

THE MINIMUM SIZES OF ROOTBALLS SHALL BE EQUAL TO THAT SPECIFIED FOR THE NEXT LARGER SIZE OF

PLANTS COLLECTED FROM WILD OR NATIVE STANDS SHALL BE CONSIDERED NURSERY GROWN WHEN THEY HAVE BEEN SUCCESSFULLY REESTABLISHED IN A NURSERY ROW AND GROWN UNDER REGULAR NURSERY CULTURAL PRACTICES FOR A MINIMUM OF TWO (2) GROWING SEASONS AND HAVE ATTAINED ADEQUATE ROOT AND TOP GROWTH TO INDICATE FULL RECOVERY FROM TRANSPLANTING INTO THE NURSERY ROW.

P. MATERIALS LIST

QUANTITIES NECESSARY TO COMPLETE THE WORK ON THE DRAWINGS SHALL BE FURNISHED BY THE CONTRACTOR. QUANTITY ESTIMATES HAVE BEEN MADE CAREFULLY, BUT THE LANDSCAPE ARCHITECT OR OWNER ASSUMES NO LIABILITY FOR OMISSIONS OR ERRORS. SHOULD A DISCREPANCY OCCUR BETWEEN THE BIDDERS TAKE OFF AND THE PLANT LIST QUANTITY, THE LANDSCAPE ARCHITECT SHALL BE NOTIFIED FOR CLARIFICATION PRIOR TO THE SUBMISSIONS OF BIDS. ALL DIMENSIONS AND/OR SIZES SPECIFIED SHALL BE THE MINIMUM ACCEPTABLE SIZE

Q. FINE GRADING

O. NATIVE STOCK

FINE GRADING UNDER THIS CONTRACT SHALL CONSIST OF FINAL FINISHED GRADING OF LAWN AND PLANTING AREAS THAT HAVE BEEN ROUGH GRADED BY OTHERS. BERMING AS SHOWN ON THE DRAWINGS SHALL BE THE RESPONSIBILITY OF THE LANDSCAPE CONTRACTOR, UNLESS OTHERWISE NOTED.

 THE LANDSCAPE CONTRACTOR SHALL FINE GRADE THE LAWN AND PLANTING AREAS TO BRING THE ROUGH GRADE UP TO FINAL FINISHED GRADE ALLOWING FOR THICKNESS OF SOD AND/OR MULCH DEPTH. THIS CONTRACTOR SHALL FINE GRADE BY HAND AND/OR WITH ALL EQUIPMENT NECESSARY INCLUDING A GRADING TRACTOR WITH FRONT-END LOADER FOR TRANSPORTING SOIL WITHIN THE SITE.

3. ALL PLANTING AREAS SHALL BE GRADED AND MAINTAINED TO ALLOW FREE FLOW OF SURFACE WATER.

AREAS ADJACENT TO BUILDINGS SHALL SLOPE AWAY FROM THE BUILDINGS.

R. PLANTING PROCEDURES

1. CLEANING UP BEFORE COMMENCING WORK: THE CONTRACTOR SHALL CLEAN UP WORK AND SURROUNDING AREAS OF ALL RUBBISH OR OBJECTIONABLE MATTER. ALL MORTAR, CEMENT, AND TOXIC MATERIAL SHALL BE REMOVED FROM THE SURFACE OF ALL PLANT BEDS. THESE MATERIALS SHALL NOT BE MIXED WITH THE SOIL. SHOULD THE CONTRACTOR FIND SUCH SOIL CONDITIONS BENEATH THE SOIL WHICH WILL IN ANY WAY ADVERSELY AFFECT THE PLANT GROWTH, HE SHALL IMMEDIATELY CALL IT TO THE ATTENTION OF THE LANDSCAPE ARCHITECT OR OWNER. FAILURE TO DO SO BEFORE PLANTING SHALL MAKE THE CORRECTIVE MEASURES THE RESPONSIBILITY OF THE CONTRACTOR.

2. VERIFY LOCATIONS OF ALL UTILITIES, CONDUITS, SUPPLY LINES AND CABLES, INCLUDING BUT NOT LIMITED TO: ELECTRIC, GAS (LINES AND TANKS), WATER, SANITARY SEWER, STORMWATER LINES, CABLE AND TELEPHONE. PROPERLY MAINTAIN AND PROTECT EXISTING UTILITIES.

3. SUBGRADE EXCAVATION: SITE CONTRACTOR IS RESPONSIBLE TO REMOVE ALL EXISTING AND IMPORTED LIMEROCK AND LIMEROCK SUB-BASE FROM ALL LANDSCAPE PLANTING AREAS TO A MINIMUM DEPTH OF 36". SITE CONTRACTOR IS RESPONSIBLE TO BACKFILL THESE PLANTING AREAS TO ROUGH FINISHED GRADE WITH CLEAN TOPSOIL FROM AN ON-SITE SOURCE OR AN IMPORTED SOURCE. IF LIMEROCK OR OTHER ADVERSE CONDITIONS OCCUR IN PLANTED AREAS AFTER 36" DEEP EXCAVATION BY SITE CONTRACTOR, AND POSITIVE DRAINAGE CAN NOT BE ACHIEVED, LANDSCAPE CONTRACTOR SHALL CONTACT LANDSCAPE ARCHITECT OR OWNER.

4. FURNISH NURSERY'S CERTIFICATE OF COMPLIANCE WITH ALL REQUIREMENTS AS HEREIN SPECIFIED AND REQUIRED. INSPECT AND SELECT PLANT MATERIALS BEFORE PLANTS ARE DUG AT NURSERY OR GROWING SITE.

5. GENERAL: COMPLY WITH APPLICABLE FEDERAL, STATE, COUNTY, AND LOCAL REGULATIONS GOVERNING LANDSCAPE MATERIALS AND WORK. CONFORM TO ACCEPTED HORTICULTURAL PRACTICES AS USED IN THE TRADE. PLANTS SHALL BE PROTECTED UPON ARRIVAL AT THE SITE BY BEING THOROUGHLY WATERED AND PROPERLY MAINTAINED UNTIL PLANTS. PLANTS SHALL NOT REMAIN UNPROTECTED FOR A PERIOD EXCEEDING TWENTY-FOUR (24) HOURS. AT ALL TIMES WORKMANLIKE METHODS CUSTOMARY IN GOOD HORTICULTURAL PRACTICES SHALL BE EXERCISED.

6. THE WORK SHALL BE COORDINATED WITH OTHER TRADES TO PREVENT CONFLICTS. COORDINATE THE PLANTING WITH THE IRRIGATION WORK TO ASSURE AVAILABILITY OF WATER AND PROPER LOCATION OF IRRIGATION ITEMS AND PLANTS.

7. ALL PLANTING PITS SHALL BE EXCAVATED TO SIZE AND DEPTH IN ACCORDANCE WITH THE USA STANDARD FOR NURSERY STOCK 260.1, UNLESS SHOWN OTHERWISE ON THE DRAWINGS, AND BACKFILLED WITH THE PREPARED PLANTING SOIL AS SPECIFIED HEREIN BEFORE (SECTION H). TEST ALL TREE PITS WITH WATER BEFORE PLANTING TO ASSURE PROPER DRAINAGE PERCOLATION IS AVAILABLE. NO ALLOWANCE WILL BE MADE FOR LOST PLANTS DUE TO IMPROPER DRAINAGE. IF POOR DRAINAGE EXISTS, UTILIZE PLANTING DETAIL THAT ADDRESSES THIS CONDITION. TREES SHALL BE SET PLUMB AND HELD IN POSITION UNTIL THE PLANTING MIXTURE HAS BEEN FLUSHED INTO PLACE WITH A SLOW, FULL HOSE STREAM ALL PLANTING SHALL BE PERFORMED BY PERSONNEL FAMILIAR WITH PLANTING PROCEDURE AND UNDER THE SUPERVISION OF A QUALIFIED PLANTING FOREMAN. PROPER "JETTING IN" SHALL BE ASSURED TO ELIMINATE AIR POCKETS AROUND THE ROOTS. "JET STICK" OR EQUAL IS RECOMMENDED.

8. TAKE ALL NECESSARY PRECAUTIONS TO AVOID DAMAGE TO BUILDINGS AND BUILDING STRUCTURES WHILE INSTALLING TREES.

9. SOIL MIXTURE SHALL BE AS SPECIFIED IN SECTION H OF THESE SPECIFICATIONS. IN ADDITION, EACH PLANTING PIT SHALL RECEIVE 21-GRAM "AGRIFORM" PLANTING TABLETS PER MANUFACTURER'S SPECIFICATIONS OR AS FOLLOWS:

- TWO (2) TABLETS PER 1 GAL. PLANT

TWO (2) TABLETS PER T GAL. PLANT
THREE (3) TABLETS PER 3 GAL. PLANT
FOUR (4) TABLETS PER 10 GAL. PLANT

- FOUR (4) TABLETS PER 10 GAL. PLANT - LARGER MATERIAL - TWO (2) TABLETS PER 1/2" OF TRUNK CALIPER

10. TREES AND SHRUBS SHALL BE SET STRAIGHT AND AT SUCH A LEVEL THAT AFTER SETTLEMENT, THE PLANT CROWN WILL STAND ONE (1) TO TWO (2) INCHES ABOVE GRADE. EACH PLANT SHALL BE SET IN THE CENTER OF THE PIT. PLANTING SOIL MIXTURE SHALL BE BACKFILLED AND THOROUGHLY TAMPED AROUND THE BALL AND SHALL BE SETTLED BY WATER AFTER TAMPING.

WATER AND ALLOW TO SOAK MINIMUM TWENTY (20) MINUTES, STIRRING IF NECESSARY TO GET SOIL THOROUGHLY WET. PACK LIGHTLY WITH FEET. ADD MORE WET SOIL MIXTURE. DO NOT COVER TOP OF BALL WITH SOIL MIXTURE, ONLY WITH MULCH. ALL BURLAP, ROPE, WIRES, ETC., SHALL BE REMOVED FROM THE SIDES AND TOPS OF BALLS, BUT NO BURLAP SHALL BE PULLED FROM UNDERNEATH.

12. PRUNING: EACH TREE SHALL BE PRUNED TO PRESERVE THE NATURAL CHARACTER OF THE PLANT AS

SHOWN ON THE DRAWINGS. ALL SOFT WOOD OR SUCKER GROWTH AND ALL BROKEN OR BADLY DAMAGED

11 FILLHOLF WITH SOIL MIXTURE MAKING CERTAIN ALL SOIL IS SATURATED. TO DO THIS FILLHOLF WITH

BRANCHES SHALL BE REMOVED WITH A CLEAN CUT.

13. SHRUBS AND GROUND COVER PLANTS SHALL BE EVENLY SPACED IN ACCORDANCE WITH THE DRAWINGS AND AS INDICATED ON THE PLANT LIST. CULTIVATE ALL PLANTING AREAS TO A MINIMUM DEPTH OF 6", REMOVE AND DISPOSE ALL DEBRIS. TILL INTO TOP 4" THE PLANTING SOIL MIX AS SPECIFIED IN SECTION E. THOROUGHLY WATER ALL PLANTS AFTER INSTALLATION.

14. TREE GUYING AND BRACING SHALL BE INSTALLED BY THE LANDSCAPE CONTRACTOR IN ACCORDANCE WITH THE PLANS TO INSURE STABILITY AND MAINTAIN TREES IN AN UPRIGHT POSITION. IF THE LANDSCAPE CONTRACTOR AND OWNER DECIDE TO WAIVE THE TREE GUYING AND BRACING, THE OWNER SHALL NOTIFY THE LANDSCAPE ARCHITECT IN WRITING OF THEIR INTENTIONS AND AGREE TO HOLD HARMLESS THE LANDSCAPE ARCHITECT IN THE EVENT ANY TREES FALL DOWN AND DAMAGE PERSON OR PROPERTY

15. MULCHING: PROVIDE A THREE (3) INCH MINIMUM LAYER OF SPECIFIED MULCH OVER THE ENTIRE AREA OF EACH SHRUB BED, GROUND COVER AND VINE BED AND TREE PIT.

16. HERBICIDE WEED CONTROL: ALL PLANT BEDS SHALL BE KEPT FREE OF NOXIOUS WEEDS UNTIL FINAL ACCEPTANCE OF WORK. IF DIRECTED BY THE OWNER, "ROUND-UP" SHALL BE APPLIED FOR WEED CONTROL BY QUALIFIED PERSONNEL TO ALL PLANTING AREAS IN SPOT APPLICATIONS PER MANUFACTURER'S PRECAUTIONS AND SPECIFICATIONS. PRIOR TO FINAL INSPECTION, TREAT ALL PLANTING BEDS WITH AN APPROVED PRE-EMERGENT HERBICIDE AT AN APPLICATION RATE RECOMMENDED BY THE MANUFACTURER.

S. LAWN SODDING

THE WORK CONSISTS OF LAWN BED PREPARATION, SOIL PREPARATION, AND SODDING COMPLETE, IN STRICT ACCORDANCE WITH THE SPECIFICATIONS AND THE APPLICABLE DRAWINGS TO PRODUCE A GRASS LAWN ACCEPTABLE TO THE OWNER.

2. LAWN BED PREPARATION: ALL AREAS THAT ARE TO BE SODDED SHALL BE CLEARED OF ANY ROUGH GRASS, WEEDS, AND DEBRIS, AND THE GROUND BROUGHT TO AN EVEN GRADE. THE WHOLE SURFACE SHALL BE ROLLED WITH A ROLLER WEIGHING NOT MORE THAN ONE-HUNDRED (100) POUNDS PER FOOT OF WIDTH. DURING THE ROLLING, ALL DEPRESSIONS CAUSED BY SETTLEMENT OF ROLLING SHALL BE FILLED WITH ADDITIONAL SOIL, AND THE SURFACE SHALL BE REGRADED AND ROLLED UNTIL PRESENTING A SMOOTH AND EVEN FINISH THAT IS UP TO THE REQUIRED GRADE.

3. SOIL PREPARATION: PREPARE LOOSE BED FOUR (4) INCHES DEEP. APPLY FERTILIZER AT RATE OF

PRESENTING A SMOOTH AND EVEN FINISH THAT IS UP TO THE REQUIRED GRADE.

3. SOIL PREPARATION: PREPARE LOOSE BED FOUR (4) INCHES DEEP. APPLY FERTILIZER AT RATE OF TWENTY (20) POUNDS PER ONE THOUSAND (1000) SQUARE FEET. APPLICATION SHALL BE UNIFORM, UTILIZING APPROVED MECHANICAL SPREADERS. MIX FERTILIZER THOROUGHLY WITH THE SOIL TO A DEPTH OF THREE (3) INCHES. HAND RAKE UNTIL ALL BUMPS AND DEPRESSIONS ARE REMOVED. WET PREPARED AREA THOROUGHLY.

A. THE CONTRACTOR SHALL SOD ALL AREAS THAT ARE NOT PAVED OR PLANTED AS DESIGNATED ON THE DRAWINGS WITHIN THE CONTRACT LIMITS, UNLESS SPECIFICALLY NOTED OTHERWISE.

B. THE SOD SHALL BE CERTIFIED TO MEET THE STATE PLANT BOARD SPECIFICATIONS, ABSOLUTELY TRUE TO VARIETAL TYPE, AND FREE FROM WEEDS, FUNGUS, INSECTS AND DISEASE OF ANY KIND.

C. SOD PANELS SHALL BE LAID TIGHTLY TOGETHER SO AS TO MAKE A SOLID SODDED LAWN AREA. SOD SHALL BE LAID UNIFORMLY AGAINST THE EDGES OF ALL CURBS AND OTHER HARDSCAPE ELEMENTS, PAVED AND PLANTED AREAS. ADJACENT TO BUILDINGS, A FOUR INCH MULCH STRIP SHALL BE PROVIDED. IMMEDIATELY FOLLOWING SOD LAYING, THE LAWN AREAS SHALL BE ROLLED WITH A LAWN ROLLER CUSTOMARILY USED FOR SUCH PURPOSES, AND THEN THOROUGHLY IRRIGATED. IF, IN THE OPINION OF THE OWNER, TOP-DRESSING IS NECESSARY AFTER ROLLING TO FILL THE VOIDS BETWEEN THE SOD PANELS AND TO EVEN OUT INCONSISTENCIES IN THE SOD, CLEAN SAND AS APPROVED BY THE LANDSCAPE ARCHITECT OR OWNER SHALL BE UNIFORMLY SPREAD OVER THE ENTIRE SURFACE OF THE SOD AND THOROUGHLY WATERED IN.

D. DURING DELIVERY, PRIOR TO AND DURING THE PLANTING OF THE LAWN AREAS, THE SOD PANELS SHALL AT ALL TIMES BE PROTECTED FROM EXCESSIVE DRYING AND UNNECESSARY EXPOSURE OF THE ROOTS TO THE SUN. ALL SOD SHALL BE STACKED SO AS NOT TO BE DAMAGED BY SWEATING OR EXCESSIVE HEAT AND MOISTURE.

5. SEEDING

A. PROVIDE FRESH, CLEAN, NEW CROP LAWN SEED MIXTURE. FURNISH TO OWNER DEALERS GUARANTEED STATEMENT OF COMPOSITION OF MIXTURE AND PERCENTAGE OF PURITY AND GERMINATION OF EACH VARIETY.

B. SEED MIXTURE: PROVIDE SEED OF GRASS SPECIES AND VARIETIES, PROPORTIONS BY WEIGHT AND MINIMUM PERCENTAGES OF PURITY, GERMINATION, AND MAXIMUM PERCENTAGE OF WEED SEED. SEED MIXTURES VARY BY REGION AND SEASON AND SHALL COMPLY WITH STATE DO AND LOCAL SOIL CONSERVATION SERVICE STANDARDS FOR LAWN TURF.

C. DO NOT PERFORM SEEDING IN WINDY CONDITIONS.

D. SEEDING SHALL BE DISPERSED IN 2 DIRECTIONS AT RIGHT ANGLES TO EACH OTHER.

E. PERMANENTLY SEED AND MULCH CUT AND FILL SLOPES AS CONSTRUCTION PROCEEDS TO EXTENT CONSIDERED DESIRABLE AND PRACTICAL. IN THE EVENT IT IS NOT PRACTICAL TO SEED AREAS, SLOPES SHALL BE STABILIZED WITH STRAW MULCH AND TACKIFIER, BONDED FIBER MATRIX, NETTING, BLANKETS OR OTHER MEANS TO REDUCE THE EROSIVE POTENTIAL OF THE AREA.

F. SEED LAWN AREAS BY SOWING EVENLY WITH APPROVED MECHANICAL SEEDER AT RATE OF MINIMUM OF 6 POUNDS PER 1,000 SQUARE FEET. AMOUNT WILL VARY BASED ON VARIETY AND/OR SPECIES. CULTI-PACKER OR APPROVED SIMILAR EQUIPMENT MAY BE USED TO COVER SEED AND TO FORM SEEDBED IN ONE OPERATION. IN AREAS INACCESSIBLE TO CUTI-PACKER, LIGHTLY RAKE SEEDED GROUND WITH FLEXIBLE RAKES AD ROLL WITH WATER BALLAST ROLLER. AFTER ROLLING, MULCH WITH STRAW MULCH AT THE RATE OF 2 TONS PER ACRE.

G. SURFACE LAYER OF SOIL FOR SEEDED AREAS SHALL BE KEPT MOIST DURING GERMINATION PERIOD. WATER SEEDED AREAS TWICE FIRST WEEK TO MINIMUM DEPTH OF 6 INCHES WITH FINE SPRAY AND ONCE PER WEEK THEREAFTER AS NECESSARY TO SUPPLEMENT NATURAL RAIN TO EQUIVALENT OF 6 INCHES DEPTH.

H. CONTRACTOR TO REAPPLY SEED AS NECESSARY IN ORDER TO GET ALL SEEDED AREAS ESTABLISHED AS

6 LAWN MAINTENANCE:

A. WITHIN THE CONTRACT LIMITS, THE CONTRACTOR SHALL PRODUCE A DENSE, WELL ESTABLISHED LAWN. THE CONTRACTOR SHALL BE RESPONSIBLE FOR THE REPAIR AND RE-SODDING OF ALL ERODED, SUNKEN OR BARE SPOTS UNTIL CERTIFICATION OF ACCEPTABILITY BY THE LANDSCAPE ARCHITECT OR OWNER. REPAIRED SODDING SHALL BE ACCOMPLISHED AS IN THE ORIGINAL WORK (INCLUDING REGRADING IF

B. WATER EVERY DAY FOR TEN (10) SUCCESSIVE DAYS, THEN WATER THREE (3) TIMES PER WEEK (AT EVEN INTERVALS) FOR TWO (2) ADDITIONAL WEEKS. ALL WATERING SHALL BE OF SUFFICIENT QUANTITY TO WET OR RESTORE WATER TO DEPTH OF FOUR (4) INCHES. CONTRACTOR TO DETERMINE IF SITE IS IN A DROUGHT RESTRICTION AREA AND MUST FOLLOW CITY/ COUNTY PROTOCOL IF ANY ARE IN PLACE.

T. CLEAN-UP

UPON COMPLETION OF ALL PLANTING WORK AND BEFORE FINAL ACCEPTANCE, THE CONTRACTOR SHALL REMOVE ALL MATERIAL, EQUIPMENT, AND DEBRIS RESULTING FROM HIS WORK. ALL PAVED AREAS SHALL BE BROOM CLEANED AND THE SITE LEFT IN A NEAT AND ACCEPTABLE CONDITION AS APPROVED BY THE OWNER'S AUTHORIZED REPRESENTATIVE.

U. PLANT MATERIAL MAINTENANCE

ALL PLANTS AND PLANTING INCLUDED UNDER THIS CONTRACT SHALL BE MAINTAINED BY WATERING, CULTIVATING, SPRAYING, AND ALL OTHER OPERATIONS (SUCH AS RE-STAKING OR REPAIRING GUY SUPPORTS) NECESSARY TO INSURE A HEALTHY CONDITION BY THE CONTRACTOR UNTIL CERTIFICATION OF ACCEPTABILITY BY THE LANDSCAPE ARCHITECT OR OWNER. MAINTENANCE AFTER THE CERTIFICATION OF ACCEPTABILITY SHALL BE IN ACCORDANCE WITH THE SPECIFICATIONS IN THIS SECTION. CONTRACTORS ARE REQUESTED TO PROVIDE A BID ESTIMATE TO COVER LANDSCAPE AND IRRIGATION MAINTENANCE FOR A PERIOD OF 90 CALENDAR DAYS COMMENCING AFTER ACCEPTANCE.

V. MAINTENANCE (ALTERNATE BID ITEM)

1. CONTRACTORS ARE REQUESTED TO PROVIDE A BID ESTIMATE FOR MAINTENANCE FOLLOWING THE INITIAL 90-DAY MAINTENANCE PERIOD ON A COST PER MONTH BASIS.

W. GUARANTEE

THE LIFE AND SATISFACTORY CONDITION OF ALL PLANT MATERIAL INSTALLED BY THE LANDSCAPE CONTRACTOR SHALL BE GUARANTEED BY THE CONTRACTOR FOR A MINIMUM OF ONE (1) CALENDAR YEAR COMMENCING AT THE TIME OF CERTIFICATION OF ACCEPTABILITY BY THE LANDSCAPE ARCHITECT OR OWNER.

2. THE LIFE AND SATISFACTORY CONDITION OF ALL OTHER PLANT MATERIAL (INCLUDING SOD) INSTALLED BY THE LANDSCAPE CONTRACTOR SHALL BE GUARANTEED BY THE CONTRACTOR FOR A MINIMUM OF 90 CALENDAR DAYS, COMMENCING AT THE TIME OF CERTIFICATION OF ACCEPTABILITY BY THE LANDSCAPE ARCHITECT OR OWNER.

3. REPLACEMENT: ANY PLANT NOT FOUND IN A HEALTHY GROWING CONDITION AT THE END OF THE

GUARANTEE PERIOD SHALL BE REMOVED FROM THE SITE AND REPLACED AS SOON AS WEATHER CONDITIONS PERMIT. ALL REPLACEMENTS SHALL BE PLANTS OF THE SAME KIND AND SIZE AS SPECIFIED IN THE PLANT LIST. THEY SHALL BE FURNISHED PLANTED AND MULCHED AS SPECIFIED UNDER "PLANTING", AT NO ADDITIONAL COST TO THE OWNER.

4. IN THE EVENT THE OWNER DOES NOT CONTRACT WITH THE CONTRACTOR FOR LANDSCAPE (AND IRRIGATION) MAINTENANCE, THE CONTRACTOR IS ENCOURAGED TO VISIT THE PROJECT SITE PERIODICALLY DURING THE ONE YEAR WARRANTY PERIOD TO EVALUATE MAINTENANCE PROCEDURES BEING PERFORMED BY THE OWNER, AND SHALL NOTIFY THE OWNER IN WRITING OF MAINTENANCE

PROCEDURES OR CONDITIONS WHICH THREATEN VIGOROUS AND HEALTH PLANT GROWTH. IT IS SUGGESTED SUCH SITE VISITS SHALL BE CONDUCTED A MINIMUM OF ONCE PER MONTH FOR A PERIOD OF TWELVE (12) MONTHS FROM THE DATE OF ACCEPTANCE.

X. FINAL INSPECTION AND ACCEPTANCE OF WORK

FINAL INSPECTION AT THE END OF THE GUARANTEE PERIOD SHALL BE ON PLANTING, CONSTRUCTION AND ALL OTHER INCIDENTAL WORK PERTAINING TO THIS CONTRACT. ANY REPLACEMENT AT THIS TIME

AND ALL OTHER INCIDENTAL WORK PERTAINING TO THIS CONTRACT. ANY REPLACEMENT AT THIS TIME SHALL BE SUBJECT TO THE SAME ONE (1) YEAR GUARANTEE (OR AS SPECIFIED BY THE LANDSCAPE ARCHITECT OR OWNER IN WRITING) BEGINNING WITH THE TIME OF REPLACEMENT AND ENDING WITH THE SAME INSPECTION AND ACCEPTANCE HEREIN DESCRIBED.

PLANTING NOTES

1. ALL PLANT MATERIAL SHALL BE INSTALLED ACCORDING TO SOUND NURSERY PRACTICES AND SHALL MEET ALL STANDARDS AS STATED IN THE LATEST EDITION OF "AMERICAN STANDARD FOR NURSERY STOCK" BY THE AMERICAN ASSOCIATION OF NURSERYMEN.

2. NO SUBSTITUTIONS IN PLANT MATERIALS SHALL BE MADE WITHOUT WRITTEN AUTHORIZATION

FROM OWNER OR LANDSCAPE ARCHITECT. IN THE EVENT OF DISCREPANCIES BETWEEN THE DRAWING AND THE PLANT LIST, THE DRAWING SHALL PREVAIL.

3. LOCATE ALL UTILITIES PRIOR TO ANY DIGGING OPERATIONS. CONTRACTOR SHALL BE RESPONSIBLE FOR ALL DAMAGES TO EXISTING UTILITIES INCURRED BY HIS WORK.

REFERENCE IRRIGATION PLAN FOR BED IRRIGATION INFORMATION.

EASEMENT, PROVIDE IRRIGATION AS NECESSARY

STAKING AND GUYING ALTERNATIVES: METHODS INDICATED IN DRAWING DETAILS ARE PREFERRED. CONTRACTOR MAY SUGGEST ALTERNATE METHODS, ASSUMING FULL RESPONSIBILITY FOR THEIR IMPLEMENTATION. CONTRACTOR SHALL REPLACE, PLANT, OR UPRIGHT ANY TREES BLOWN OVER OR DAMAGED DUE TO INADEQUATE STAKING AT NO ADDITIONAL COST TO THE OWNER.
 PLANTS MASSED IN BEDS SHALL BE ARRANGED USING TRIANGULAR SPACING.

PAVEMENT AND/ OR LIMITS OF DISTURBANCE OUTSIDE R.O.W. OR PROPOSED LANDSCAPE

THE CONTRACTOR SHALL BE RESPONSIBLE FOR THE MAINTENANCE OF ALL LANDSCAPING UNTIL.

PROVIDE A STEEL EDGE OR CONCRETE MOW STRIP BETWEEN ALL PLANTING BEDS AND LAWN AREAS. REFERENCE SITE PLAN.
 ALL PLANTING BEDS TO BE TOP DRESSED WITH A MINIMUM OF 3" SHREDDED HARDWOOD MULCH, UNLESS OTHERWISE SPECIFIED.
 PROVIDE GRASS SEEDING OR LAY BERMUDA SOD FOR PROPOSED LAWN AREAS TO ALL EDGES OF

FINAL ACCEPTANCE. ALL REQUIRED LANDSCAPING SHALL BE MAINTAINED IN A NEAT AND ORDERLY MANNER AT ALL TIMES. THE WORK SHALL INCLUDE, BUT NOT TO BE LIMITED TO, MOWING, EDGING, PRUNING, FERTILIZING, WATERING, WEEDING, AND OTHER SUCH ACTIVITIES COMMON TO THE MAINTENANCE OF LANDSCAPING. ALL PLANT MATERIALS SHALL BE MAINTAINED IN A HEALTHY AND GROWING CONDITION AS IS APPROPRIATE FOR THE SEASON OF THE YEAR. PLANT MATERIAL THAT DIES SHALL BE REPLACED WITH THE PLANT MATERIAL OF SIMILAR SIZE AND VARIETY.

11. CONTRACTOR SHALL WARRANTY PLANT MATERIAL TO REMAIN ALIVE AND HEALTHY FOR A PERIOD

OF ONE YEAR AFTER FINAL ACCEPTANCE. WARRANTY SHALL NOT INCLUDE DAMAGE FOR LOSS OF PLANT MATERIAL DUE TO NATURAL CAUSES, ACTS OF VANDALISM OR NEGLIGENCE ON THE PART OF THE OWNER.

12. ALL DISTURBED AREAS WITHIN LIMITS OF CONSTRUCTION NOT CALLED TO BE SODDED, SHALL BE REESTABLISHED WITH RERMINA SOD AND IRRIGATED.

INSTALL TO DEPTHS, PER PLANTING DETAILS (12" DEPTH MIN.) FINISHED GRADES OF PLANTING BEDS TO BE 2" BELOW FINISHED GRADE OF ADJACENT PAVING OR AS SHOWN ON GRADING PLAN.

14. ALL SOD AREAS TO RECEIVE 4" DEPTH (MIN) TOPSOIL PRIOR TO INSTALLATION. TOPSOIL SHALL BE NATURAL, FRIABLE, FERTILE, pH RANGE OF 5.5-7.4, AND FREE OF TRASH, DEBRIS, STONES, WEEDS, AND TWIGS/BRANCHES.

13. ALL LANDSCAPE BEDS TO HAVE TOPSOIL/BEDDING MIX THAT MEETS LANDSCAPE SPECIFICATIONS.

15. ALL DISTURBED AREAS IN R.O.W. TO BE RE-ESTABLISHED WITH BERMUDA SEED OR SOD AND IRRIGATED UNLESS OTHERWISE SHOWN ON PLANS.
16. ALL TREES TO BE PLACED A MINIMUM OF 4' FROM ANY UTILITY.

CITY OF ROCKWALL LANDSCAPE CODE REQUIREMENTS SITE: Commerical (C) District 76,692 SF (1.76 AC) (DISTURBED AREA ONLY) REQUIRED PROVIDED AMOUNT OF LANDSCAPING 20% OF THE TOTAL SITE AREA TO BE DEVELOPED SHALL BE LANDSCAPING 15,338 SF | 19,904 SF 76,692 SF \* 0.2 = 15,338 SF AMOUNT OF IMPERVIOUS AREA REQUIRED PROVIDED 56,788 SF LOCATION OF LANDSCAPING REQUIRED PROVIDED A MINIMUM OF 50% OF THE REQUIRED LANDSCAPING SHALL BE IN FRONT OF AND ALONG 7,669 SF 7,774 SF THE SIDE OF THE BUILDING 15.338 SF \* 0.5 = 7.669 SF PARKING LOT LANDSCAPING REQUIRED PROVIDED MINIMUM OF 5% SQUARE FEET OF LANDSCAPING SHALL BE INTERIOR TO THE PARKING LOT 808 SF \*EXISTING SITE DOES NOT CURRENTLY MEET REQUIREMENT, PROPOSED SITE MEETS REQUIREMENT WITHIN LIMIT OF WORK ONE CANOPY TREE PER EVERY TEN PARKING SPACES SHALL BE PLANTED INTERNALLY TO THE PARKING LOT REQUIRED | PROVIDED \*EXISTING SITE DOES NOT CURRENTLY MEET REQUIREMENT, PROPOSED SITE MEETS 6 TREES NO PARKING SPACE MAY BE MORE THAN 80 FEET FROM THE TRUNK OF A CANOPY TREE\* REQUIRED PROVIDED \*EXISTING SITE DOES NOT CURRENTLY MEET REQUIREMENT, PROPOSED SITE MEETS REQUIREMENT WITHIN LIMIT OF WORK

### PLANT SCHEDULE PLAZA

SYMBO	L CODE	<u>QTY</u>	BOTANICAL / COMMON NAME	<u>SPECIFICATIONS</u>	REMARKS
TREES					
<u> </u>	AC	2	Acer saccharum caddo / Caddo Sugar Maple	4" cal, 14`-16` ht, 6`-8` spr	Full, Straight, Single Leader. Trunks shall be wrapped for 1 year after installation to prevent sun scald.
\\\\\\\\\\\\\\\\\\\\\\\\\\\\\\\\\\\\\\	BD	20	Betula nigra / River Birch `Duraheat`	4" cal, 12`-14` ht, 5`-6` spr	Full, 2 trunks @ 2" cal. ea.
<b>(</b>	) QC	6	Quercus virginiana `Cathedral` / Cathedral Live Oak	4" cal, 14` ht, 7` spr	Full, Straight, Single Leader
SHRUB	S				
	ICH	184	Ilex cornuta `Carissa` / Carissa Holly	24" ht, 24" spr, 30" oc	Full
	LL2	122	Ligustrum sinense 'Sunshine' / Sunshine Ligustrum	36" ht, 36" spr, 36" oc	Full
	MDT	88	Malvaviscus drummondii / Turk`s Cap	24" ht, 24" spr, 30" oc	Full
(•)	NC	194	Nepeta x 'Cat's Pajamas' / Cat's Pajamas Catmint	12" ht, 12" spr, 18" oc	Full
•	SGA	172	Salvia greggii / Autumn Sage	18" ht, 12" spr, 18" oc	Full
GRASS	<u>ES</u>				
	MUH	75	Muhlenbergia capillaris / Pink Muhly	24" ht, 30" oc	Full
(+)	NAS	379	Nassella tenuissima / Mexican Feather Grass	18" ht, 24" oc	Full
$\bigotimes$	PEH	342	Pennisetum alopecuroides `Hameln` / Hameln Dwarf Fountain Grass	12" ht, 24" oc	Full
GROUN	ID COVERS				
	CDS	725	Carex divulsa / Berkeley Sedge	12" ht, 12" spr, 18" oc	Full, 1 gallon min.
	EUF	597	Euonymus fortunei `Coloratus` / Purple-leaf Winter Creeper	8" ht, 8" spr, 18" oc	Full, 1 gallon min.
	LVT	991	Liriope muscari `Variegata` / Variegated Lily Turf	12" ht, 12" spr, 18" oc	Full, 1 gallon min.
	SEA	82	Seasonal Color	12" ht, 12" oc	Full, owner to provide final direction on selected plants.
	TRA	1,060	Trachelospermum asiaticum `Asiatic` / Asiatic Jasmine	8" ht, 8" spr, 18" oc	Full, 1 gallon min.
SOD					
	SOD	3,466 sf	Cynodon dactylon 'TifTuf' / TifTuf Bermuda Grass	N/A	Solid sod, rolled tight with sand filled joints, 100% weed, disease, and pest free. $ \\$
MISC	CODE	QTY	BOTANICAL/COMMON NAME	SPECIFICATIONS	
<del></del>	- STEEL EDGING	TBD	Steel Edging	3/16" x 6", Black	
	MULCH	TBD	Shredded Hardwood Mulch	3" depth. All trees in sod to rece	eive a 4' dia. mulch ring
•	EXISTING TREE	TBD	Ref. Tree Preservation Plan		

NOTE: PLANT QUANTITIES ARE PROVIDED FOR CONVENIENCE ONLY. IN THE CASE OF A DISCREPANCY, THE DRAWING SHALL TAKE PRECEDENCE.

CONTAINER SIZE. ALL PLANTINGS ARE EXPECTED TO MEET ALL SPECIFICATIONS PROVIDED.

NOTE: TREE TRUNKS TO BE WRAPPED FOR THE FIRST YEAR

FOLLOWING INSTALLATION TO PREVENT SUN SCALD.

NOTE: PLANTS ARE SPECIFIED BY HEIGHT AND SPREAD, NOT

PROJECT NUMBER: SP2025-016

SITE PLAN

LOT 3, BLOCK A

LAKEPOINTE CHURCH - ROCKWALL CAMPUS

PLAZA PROJECT

35.6033 ACRES (1,550,880 SF)
JAMES SMITH SURVEY, ABSTRACT NO. 200 WITHIN THE
CITY OF ROCKWALL, ROCKWALL COUNTY, TEXAS
CURRENT ZONING: C (COMMERICAL) IH30 OVERLAY
PROPOSED USE: PEDESTRIAN PLAZA AREA IMPROVEMENTS

MAY 6, 2025

ENGINEER / SURVEYOR/ LANDSCAPE
ARCHITECT/APPLICANT

Kimley » Horn

ADDRESS: 203 WEST NASH ST, SUITE 100 TERRELL, TX 75160

EMAIL: TODD.MARTIN@KIMLEY-HORN.COM

PHONE: (972) 770-1300

CONTACT: TODD C. MARTIN, P.E.

OWNER

LAKEPOINTE

ADDRESS: 701 I-30 ROCKWALL, TX 75087

EMAIL: ROD.CADENHEAD@LAKEPOINTE.CHURCH
PHONE: (469) 698-2200

CONTACT: ROD CADENHEAD

LAKEPOINTE CHURCH PLAZ

PRELIMINARY

FOR REVIEW ONLY

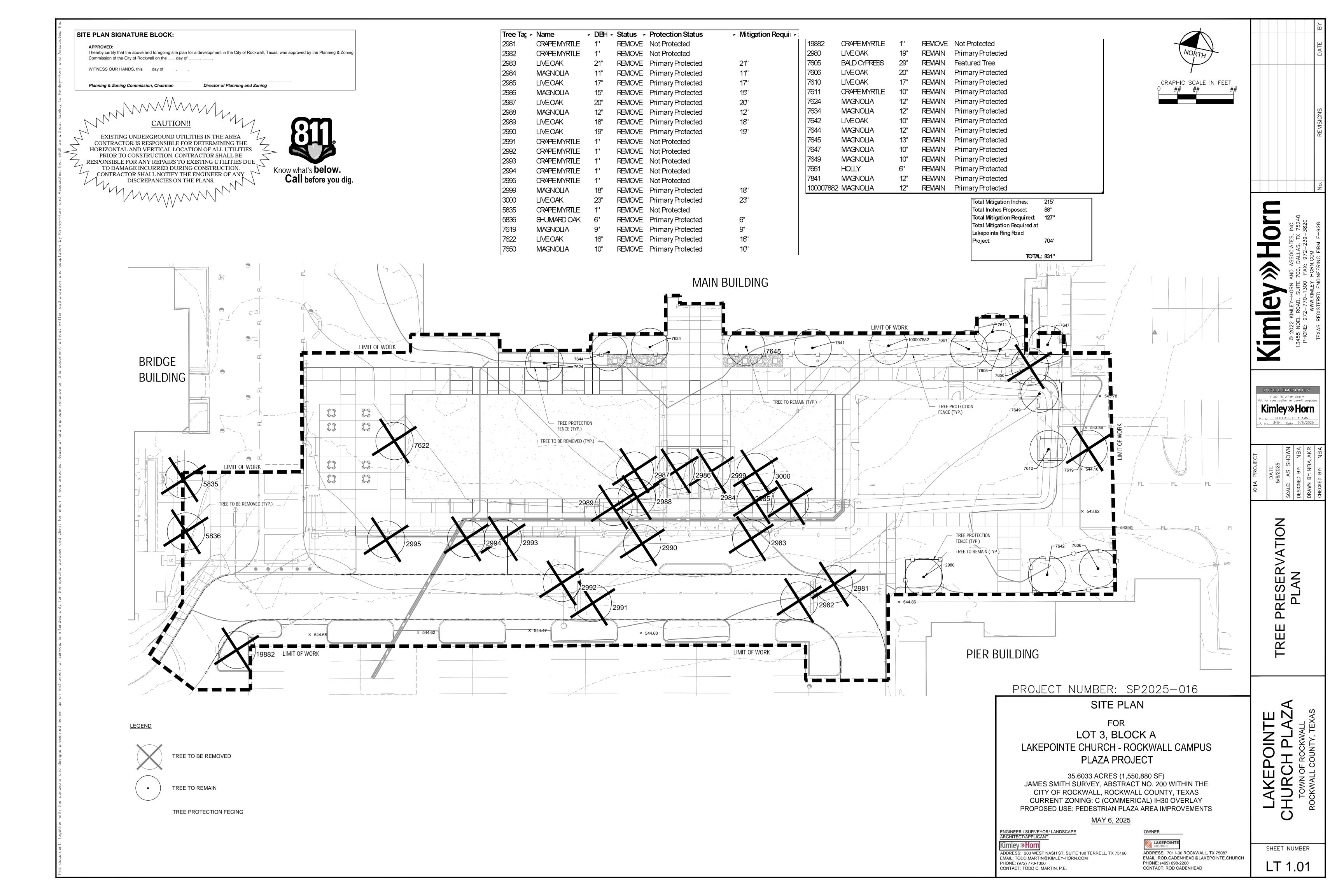
lot for construction or permit purpos

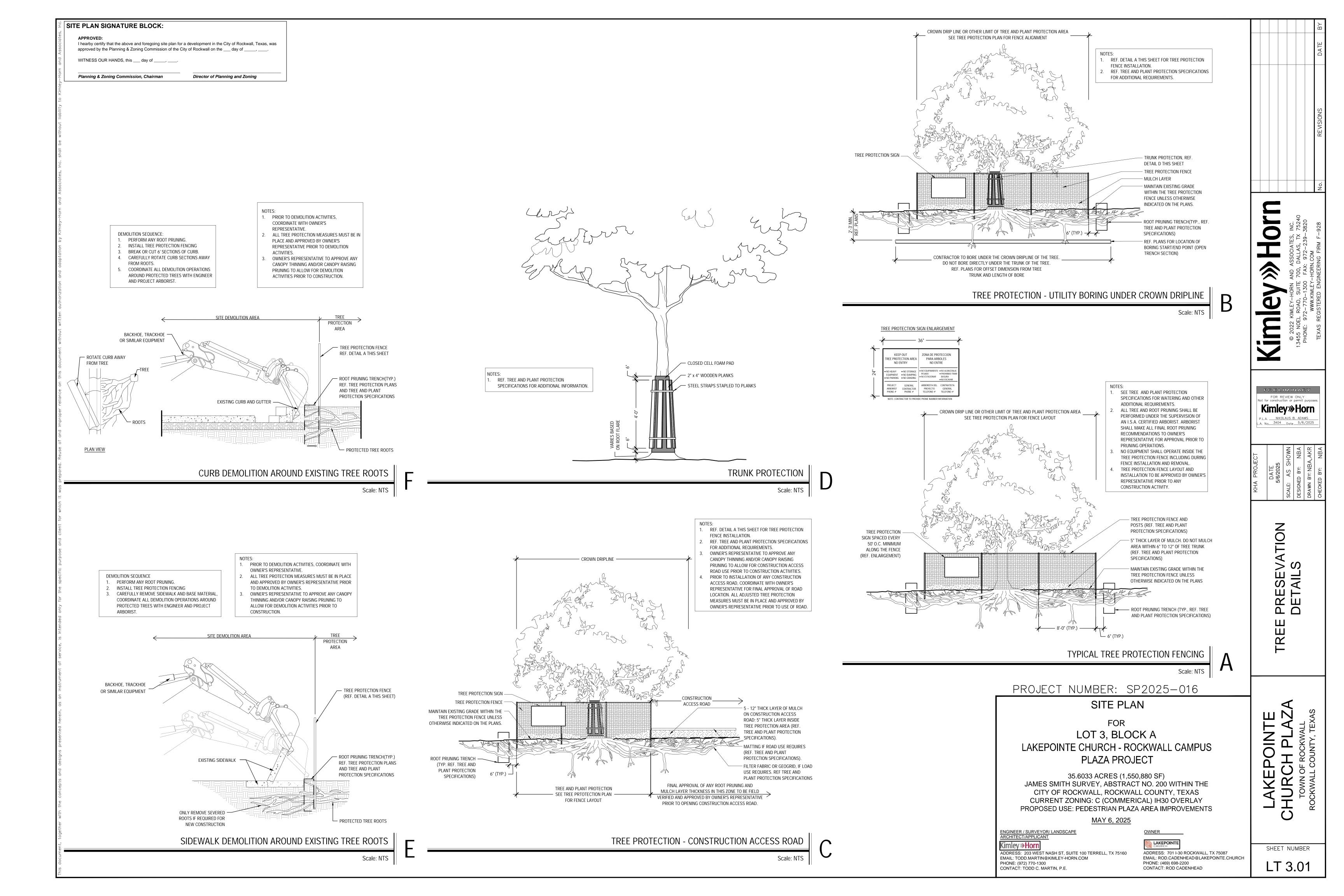
**Kimley** Horn

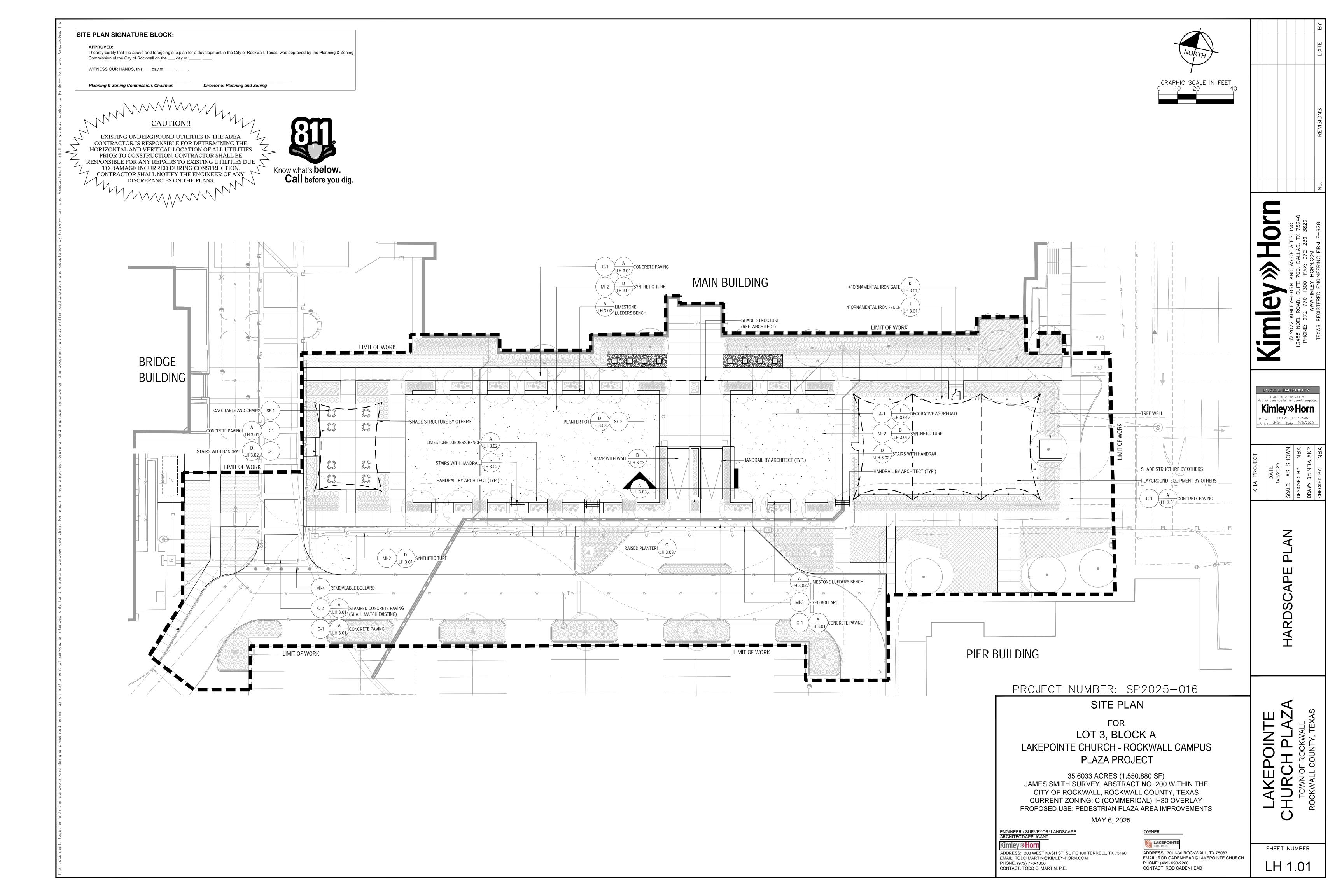
.A. No<u>3404</u> Date 5/6/2025

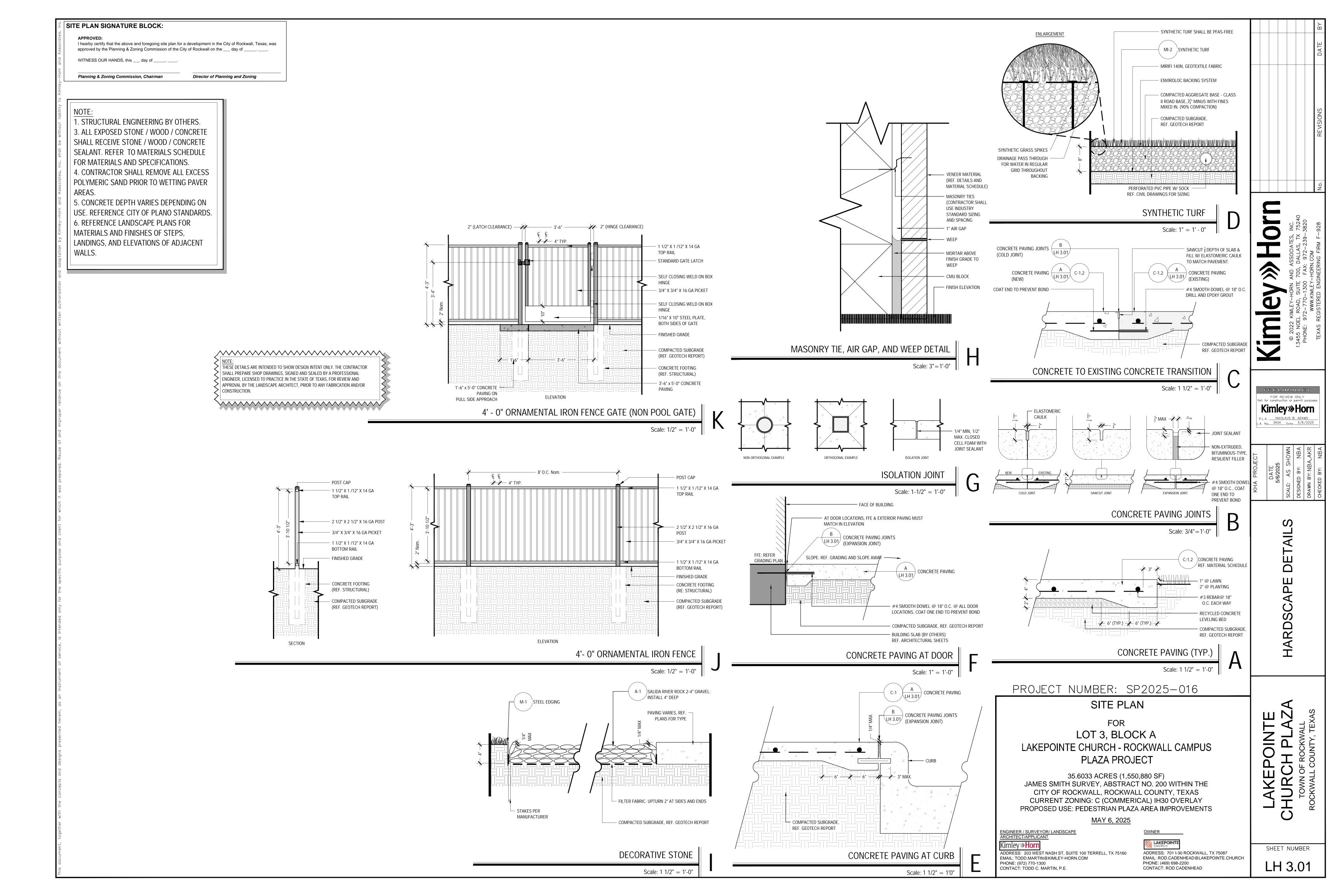
S

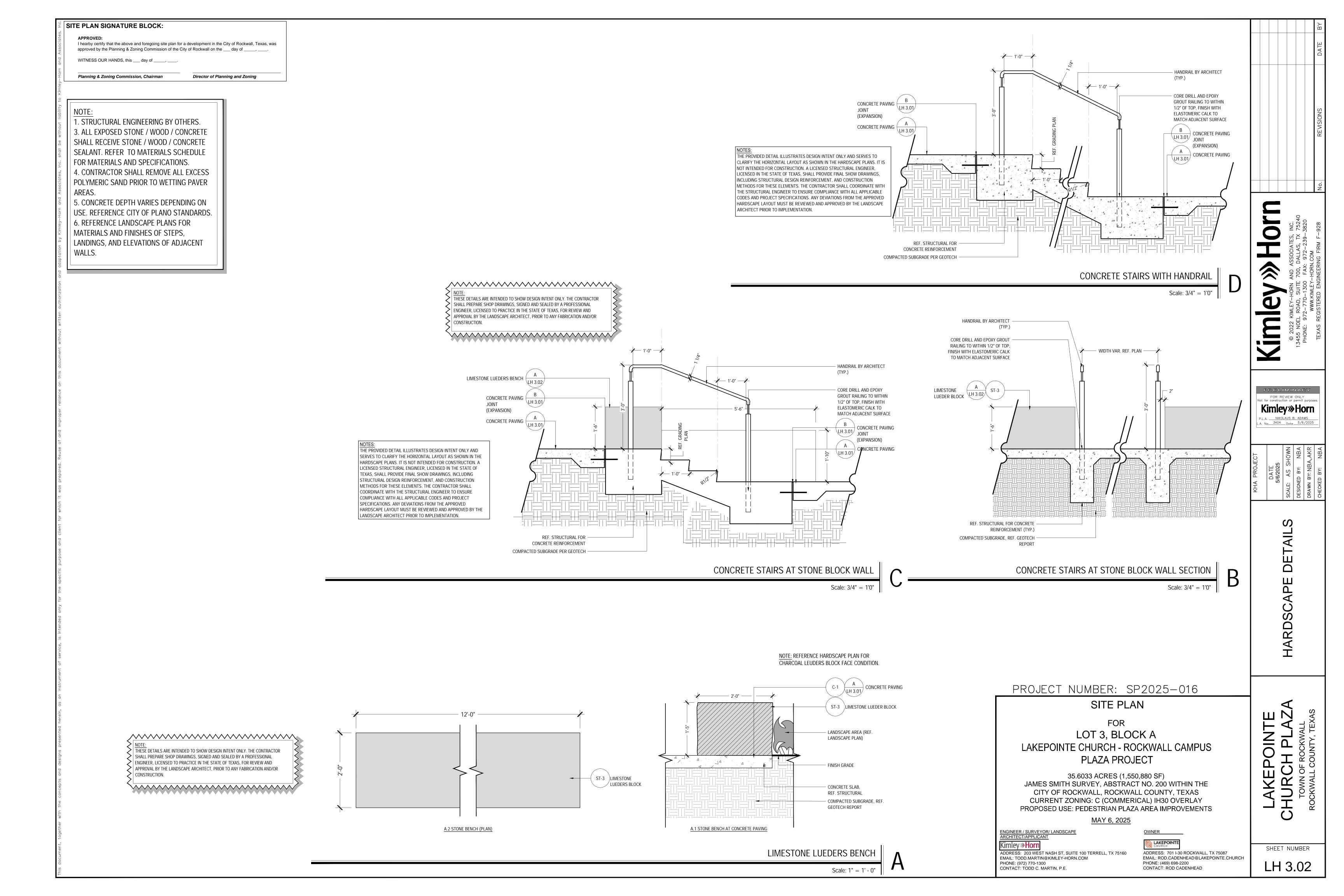
LP 3.03

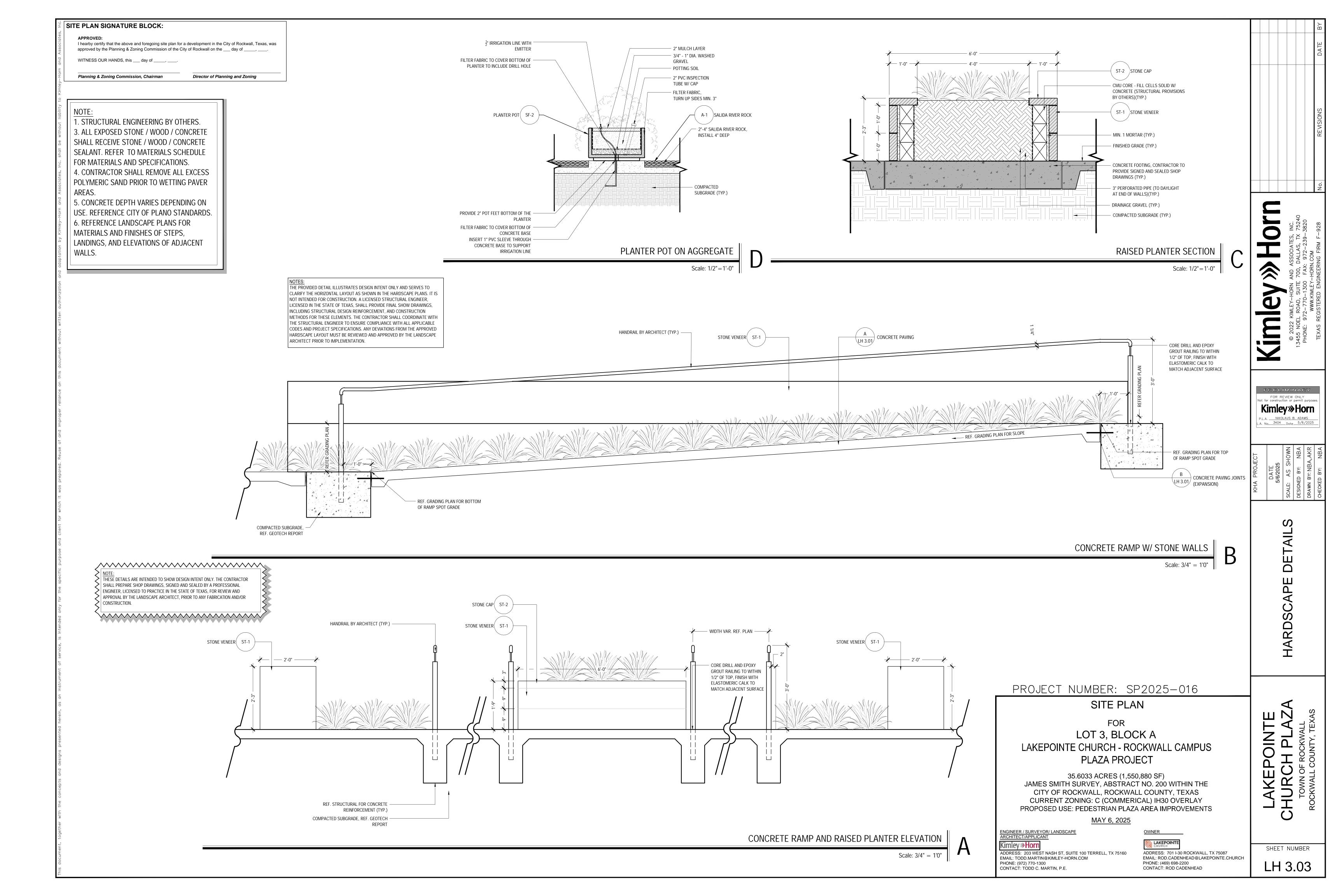


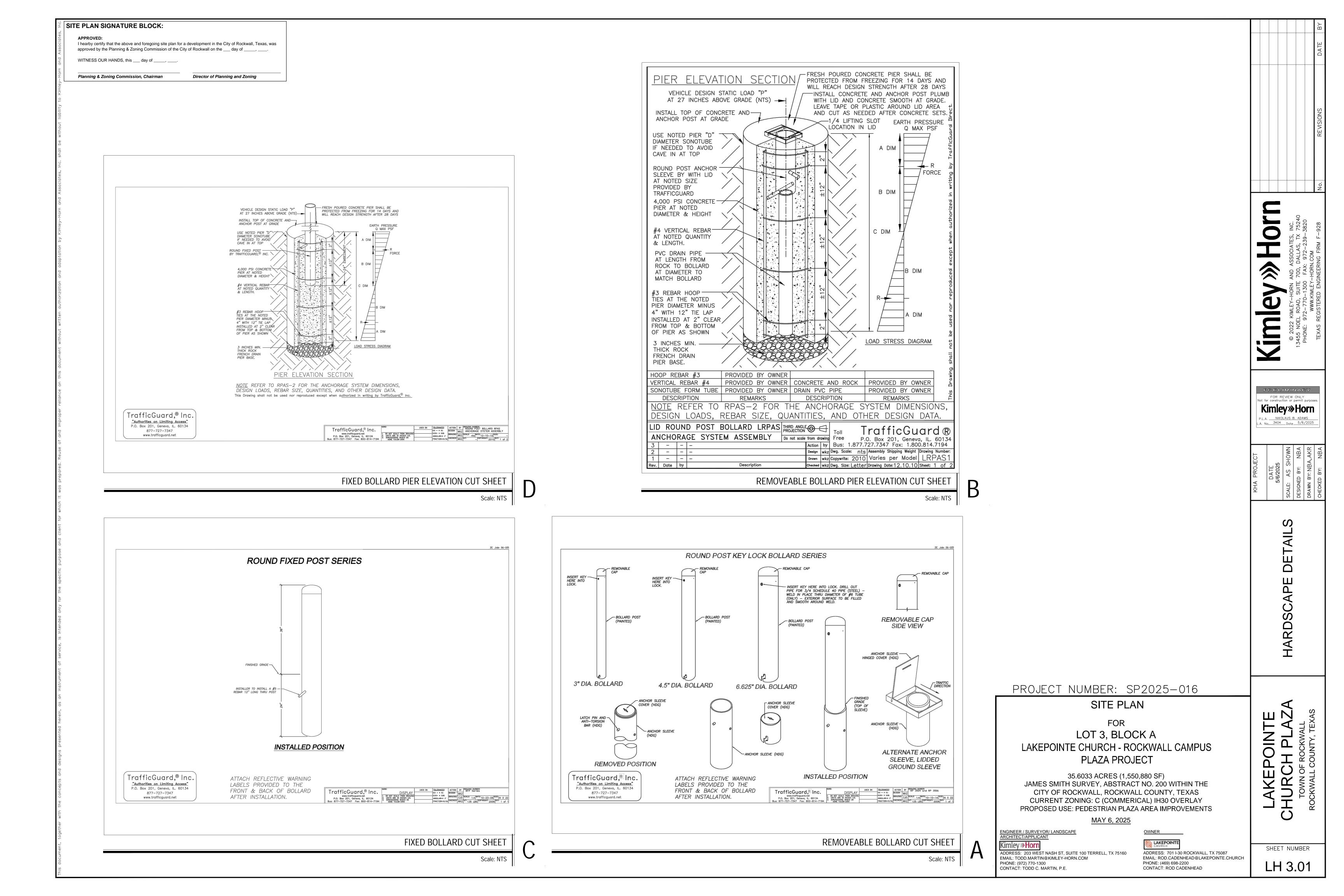














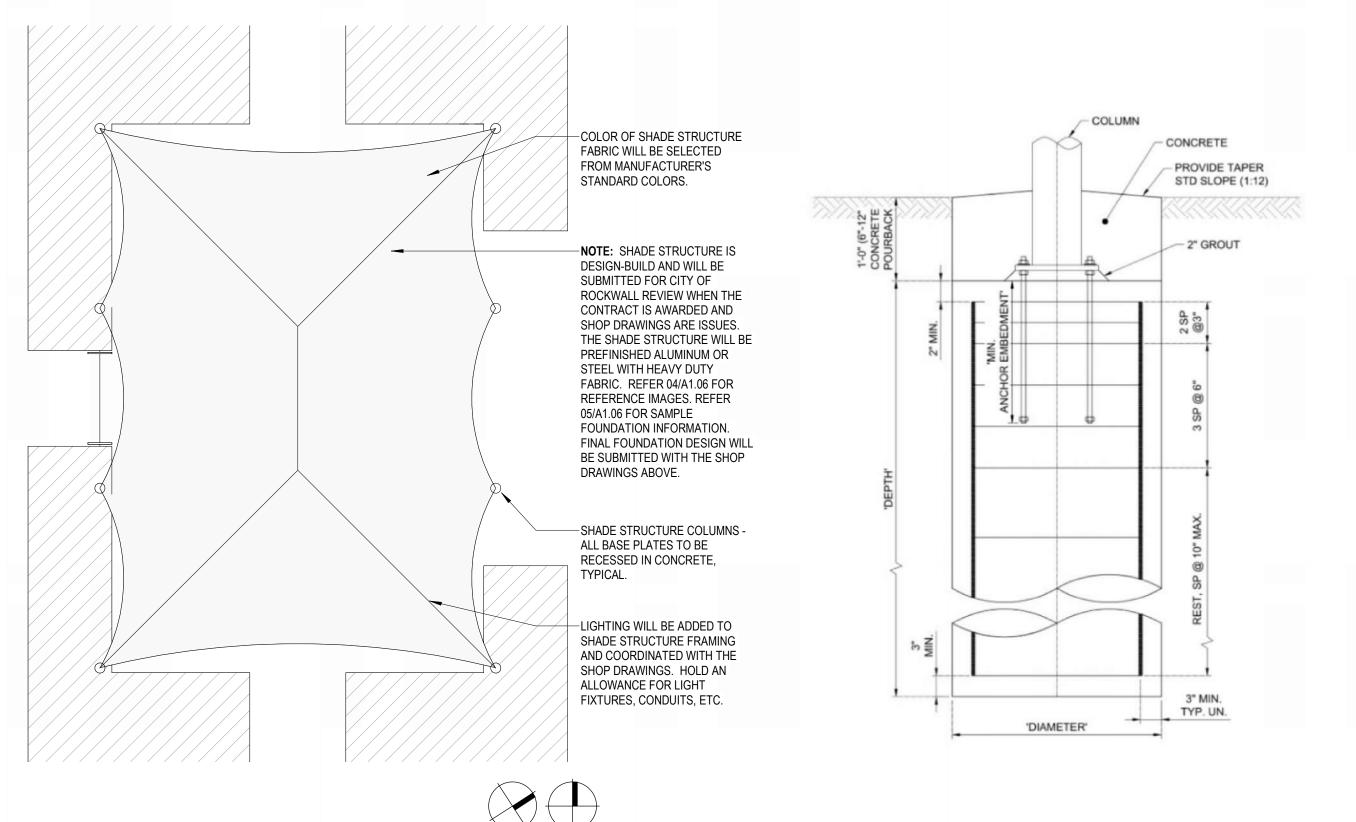


## 5 REFERENCE IMAGES FOR THE DINNING AREA SHADE STRUCTURE SCALE: NO SCALE



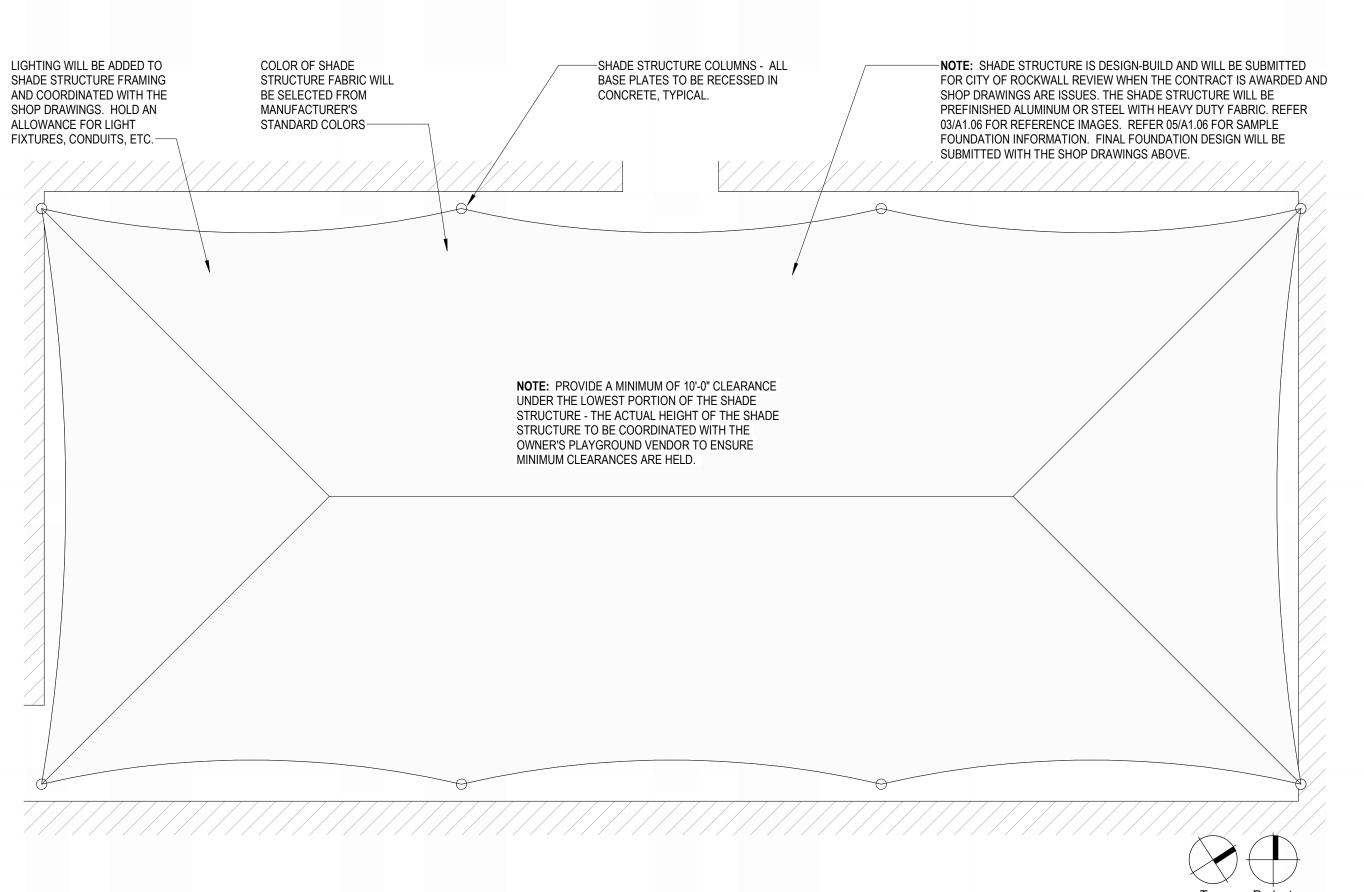


NOTE: PROVIDE A MINIMUM OF 10'-0" CLEARANCE UNDER THE LOWEST PORTION OF THE SHADE STRUCTURE -THE ACTUAL HEIGHT OF THE SHADE STRUCTURE TO BE COORDINATED WITH THE OWNER'S PLAYGROUND VENDOR TO ENSURE MINIMUM CLEARANCES ARE HELD.



2 ENLARGED SITE PLAN - DINNING AREA SHADE STRUCTURE SCALE: 1/8" = 1'-0"

**2** CANOPY COLUMN FOUNDATION SCALE: NO SCALE



1 ENLARGED SITE PLAN - PLAYGROUND SHADE STRUCTURE
SCALE: 1/8" = 1'-0"

PROJECT NUMBER: SP2025-016





BECK GROUP 1601 ELM STREET SUITE 2800 DALLAS, TX 75201 PH: 214-303-6200 FAX: 214-303-6300 WWW.BECKGROUP.COM



JOHN PAUL DEFRANK, AIA NCARB STATE OF TEXAS 19612

ARCHITECT SEAL

CURRENT SUBMISSION: DESIGN DEVELOPMENT

CORRENT SUBMISSION. DESIGN DEVELOPMENT			
#	DATE	SUBMISSION	
Α	04/11/2025	100% DESIGN DEVELOPMENT	

LAKEPOINT CHURCH ROCKWALL CAMPUS: SOUTH PLAZA

SHADE STRUCTURES

A1.06 SHEET



